E. NEW BUSINESS

2. Street Naming Resolution 2023-01: Renaming Murmansk Road traveling through ASLS 91-193 and ASLS 83-112; Off Basargin Road in the Fox River Community; ESN 202; to Willard Road

AGENDA ITEM E NEW BUSINESS

2. RENAMING MURMANSK ROAD TRAVELING THROUGH ASLS 91-193, ALASKA STAT DNR LAND (18515036), AND ASLS 83-112; T 4S R 11W SECTIONS 13, 14, 23 AND T 4S R 10 W SECTION 18 SEWARD MERIDIAN, AK; OFF OF BASARGIN RD IN THE FOX RIVER COMMUNITY; ESN 202

STAFF REPORT

PC MEETING: April 24, 2024

Applicant: Donald Shubin / Head of Bay Homestead, LLC

Existing right-of-way names: None

Name proposed by petitioner: Willard Rd

<u>Reason for Change:</u> Petition from adjoining property owners

Background:

Name	Murmansk Rd
ESN	202
Community	Fox River
YR Named	2012
Constructed	Yes
Total Lots	4
Residential	1
Commercial	0
E911 Address	2
Mailing	
Decision	

Review and Comments:

Notice was sent by regular mail to the three property owners of the four parcels intersected by the road. Notice was also sent to the Department of Natural Resources (the owner of the fourth parcel) via email.

No comments from property owners were received by the writing of this staff report.

The road name request has been emailed to the Kenai Peninsula Borough Road Maintenance for review. The KPB Roads Department supplied a statement that the Road Service Area has no objections at this time.

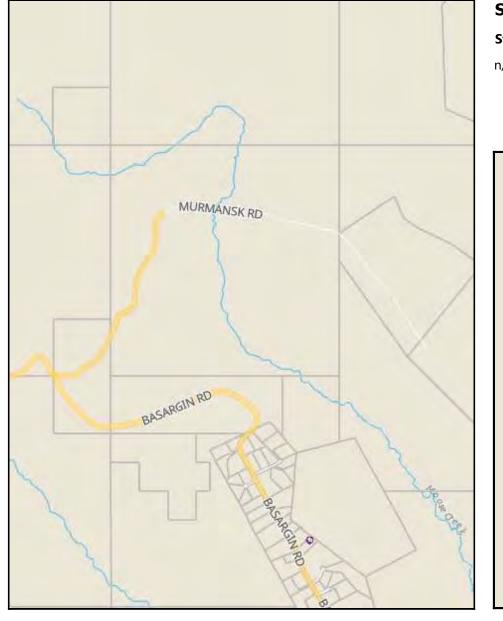
Staff Discussion:

STAFF RECOMMENDATION: Rename Murmansk Rd to **WILLARD RD.** by adoption of Resolution SN 2023-01.

END OF STAFF REPORT

Kenai Peninsula Borough Planning Department

Project Overview and Vicinity Map



1

SN 2023-1

Staff Notes:

n/a



The information depicted hereon is for a graphical representation only of best available sources. The Kenai Peninsula Borough assumes no responsibility for any errors on this map.

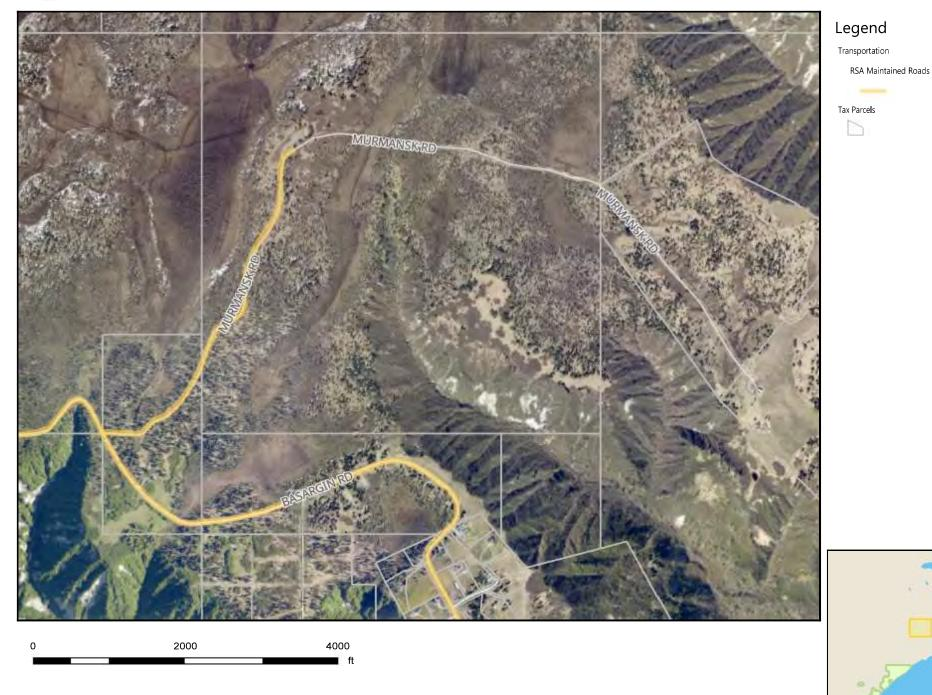
Map created by Bobbi Jo Sjogren

0



Kenai Peninsula Borough Planning Department





KENAI PENINSULA BOROUGH PLANNING COMMISSION RESOLUTION

RESOLUTION SN 2023-01

RENAMING MURMANSK ROAD TRAVELING THROUGH ASLS 91-193, ALASKA STAT DNR LAND (18515036), AND ASLS 83-112; T 4S R 11W SECTIONS 13, 14, 23 AND T 4S R 10 W SECTION 18 SEWARD MERIDIAN, AK; OFF OF BASARGIN RD IN THE FOX RIVER COMMUNITY; ESN 202

WHEREAS, a petition was received to rename a private road; and

WHEREAS, Chapter 14.10 of the Kenai Peninsula Borough Code of Ordinances authorizes the Planning Commission to accomplish private road naming by Resolution.

NOW, THEREFORE, BE IT RESOLVED BY THE PLANNING COMMISSION OF THE KENAI PENINSULA BOROUGH:

<u>Section 1</u>. That the private road listed below is named as follows:

	DESCRIPTION	FROM	то	BASE MAP
a.	Murmansk Rd traveling through ASLS 91- 193, Alaska Stat DNR Land (18515036), and ASLS 83-112; T 4S R 11W SECTIONS 13, 14, 23 AND T 4S R 10 W SECTION 18 SEWARD MERIDIAN, AK; off of Basargin Rd in the Fox River Community; ESN 202	Murmansk Rd	Willard Rd	AR09 AR10

- <u>Section 2</u>. That according to Kenai Peninsula Borough Code of Ordinance 14.10.030, the official street name map, 1:500 scale series base maps, Anchor River 09 and Anchor River 10; are hereby amended to reflect these changes.
- <u>Section 3</u>. That the map showing the location of the named private road be attached to, and made a permanent part of this resolution.

<u>Section 4</u>. That this Resolution takes effect immediately upon adoption.

ADOPTED BY THE PLANNING COMMISSION OF THE KENAI PENINSULA BOROUGH THIS 24th DAY OF APRIL 2023.

Jeremy L Brantley, Chairperson Planning Commission State of Alaska Kenai Peninsula Borough

Signed and sworn	to (or	affirmed)	in n	ny presence	this	day of	2023 by
------------------	--------	-----------	------	-------------	------	--------	---------

_-

Notary Public

My Commission expires _____





Planning Department

144 N. Binkley Street, Soldotna, Alaska 99669 * (907) 714-2200 * (907) 714-2378 Fax

PETITION TO NAME / RENAME A STREET Kenai Peninsula Borough Planning Department

ATTENTION: E911 Addressing Officer

144 North	Binkley	Street	Soldotna, AK	99669-7520	(907) 7	14-2200

Is the Right-of-Way in use? □ Yes □ No Is the road constructed? ■ Yes □ No	Petitioner's Name: (P	lease Prir	Donald Sr	iubin/He	ead of Bay	Homes	stead, LL	
Telephone: 714-318-9020 Current Street Name: Murmansk Road Proposed Street Name: Willard Road Location of Current Street: Township: 4S Range: 11W Section: 13 Subdivision:	Mailing Address:	1301	E Orangeth	orpe Av	e Fullertor	n CA S	92831	
Murmansk Road Current Street Name: Murmansk Road Proposed Street Name: Willard Road Location of Current Street: Township: 4S Range: 11W Section: 13 Subdivision:	E-mail Address:							
Murmansk Road Proposed Street Name: Willard Road Location of Current Street: Township: 4S Range: 11W Section: 13 Subdivision:	Telephone:							
Proposed Street Name: Willard Road Location of Current Street: Township: 4S Range: 11W Section: 13 Subdivision:		Murmansk Road						
Location of Current Street: Township: 4S Range: 11W Section: 13 Subdivision:			Willard Ro	ad				
The Right-of-Way is: (Please Check) Public Private Is the Right-of-Way in use? □ Yes □ No Is the road constructed? ■ Yes □ No	and the second		Township: _	4S	Range:	11W	_ Section:	13
Is the Right-of-Way in use? □ Yes □ No Is the road constructed? ■ Yes □ No		Subdiv	vision:			_		
Is the road constructed?	The Right-of-	Way is	: (Please Check	:)		Ρι	ıblic	Private
	Is the Right-of-Way in use?				□ Yes		□ No	
Is there a street sign along the Right-of-Way? □ Yes □ No	Is the road c	onstruct	ted?				Yes	□ No
	Is there a str	eet sigr	along the Ri	ght-of-W	ay?		Yes	□ No

 Reason for Requested Change:
 Google maps and Signage labels road "Willard" after

 homestead family.
 The community uses the same common name.
 This request is

 made to allow package delivery company's to perform deliveries on road.

List Three (3) Choices for a new Street Name, in order of preference.

New Name Suggestions must not be on the Road Inventory List which can be found at: <u>https://www.kpb.us/images/KPB/PLN/911/Road_Inventory.pdf</u>

New Street Names must be checked, and approved by the E911 Addressing Officer by email addressing@kpb.us; fax 714-2378; or phone 714-2200.

Page 1

To be considered complete, the application must be accompanied by the following items:

- Petition signed by property owners (see instructions).
- 2. A map showing the road to be named and surrounding property.
- 3. The filing and sign fees are established by KPB Planning Commission Resolutions 96-22 and 85-3, as follows:
 - (A) For name changes or naming of public street dedications other than those named during the subdivision process:

	<u>(</u>	Check Applica	ble Boxes	5
(1)	Street Naming Petition and Hearing Advertising Fee	\$300	1	
(2)	Installation of each new Borough Service Area Sign, Post, etc. (per sign)	\$150	\checkmark	
(3)	Replacement of existing Borough Service Area Sign, due to change where no post is needed. (per sign)	\$ 80		
	The minimum fee shall be either a combination of 1 and 1 and 3 above; however, all signs that need to be cha and / or maintained by a Borough Service Area must I for upon completion of the project.	anged		
For Pr	ivate Road Naming:			
(1)	Street Naming Petition and Hearing Advertising Fee	\$300		
(2)	Installation of each new Borough Service Area sign, Post, etc. (per sign)	\$150		
(3)	Replacement of existing Borough Service Area Sign, due to change where no post is needed. (per sign)	\$ 80		
(4)	If no signs are required	No Fe	e	
	TOTAL FEE SUBMITTED	\$_45	0.00	

Additionally, if the Right-of-Way was created by a document other than a recorded plat, a copy of that document must be submitted with this application.

NOTE: INCOMPLETE APPLICATIONS WILL BE RETURNED.

I, the undersigned, hereby affirm that all information made part of this application is true, correct and complete to the best of my knowledge.

Signature

2-23-2023

Date

(B)

E2-7

PETITION FOR RENAMING A STREET

Existing Road Name: Murmansk Road	
Proposed Road Name: Willard Road	
Name of Primary Petitioner: Donald Shubin Head of the Bay Hor	nestead, LLC
Identify the Owners of Land affected (include mortgage holders, contr corporation or partnership, provide the needed authority to sign).	act holders and, if owned by a
Name (print): Head of the Bay Homestead, LLC	Phone: 714-318-9020
Signature:	
Mailing Address: 1301 E Orangethorpe Ave Fullerton, CA 92	2831
Legal Description: Parcels: 18525901, 18525902	
Name (print): Robert E Chew	Phone:317-710-1530
Signature:	
Mailing Address: 312 Pine Needle Road, Boulder Colorado 803	04
Legal Description: Parcel 18521060	
Name (print): <u>+ Alcaky Martushev</u> Signature: <u>+ DAtt</u> Mailing Address: <u>7 P.O. Box 1744 Homew Alc</u> Legal Description: <u>Basarzin Rd</u> 45902	99663
Name (print):	Phone:
Signature:	
Mailing Address:	
Legal Description:	
Name (print):	Phone:
Signature:	
Mailing Address:	
Legal Description:	
Revised 6/3/19	

E2-8

Sjogren, Bobbi

From: Sent: To: Cc: Subject: Baxter, Tammaron Monday, March 20, 2023 3:42 PM Sjogren, Bobbi Griebel, Scott Re: Street Naming Resolution 2023-1

I spoke with the Roads Director, no objection from the Road Department.

Sent from my iPhone

On Mar 16, 2023, at 14:43, Sjogren, Bobbi <rsjogren@kpb.us> wrote:

Hello,

The Borough has received a petition to rename Murmansk Road to Willard Rd. as it is known colloquially. This road is partially maintained by the RSA, falling in Unit S8. I have attached a map for your review.

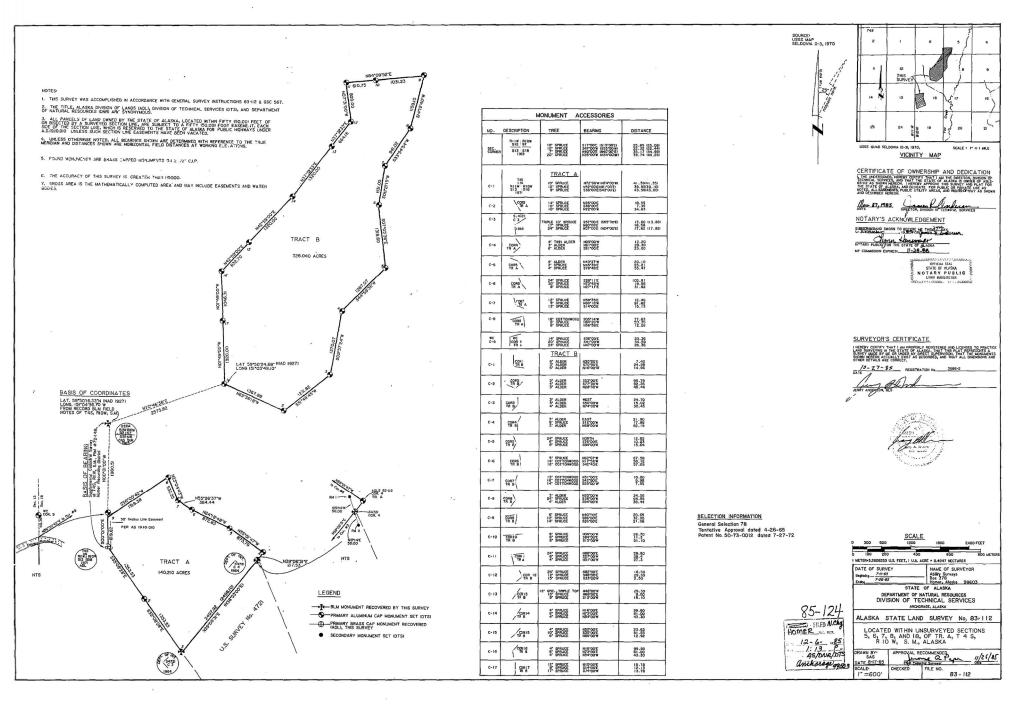
Please let me know if you have any comments and they will be included in the Planning Commission's packet.

Thank you, Bobbi

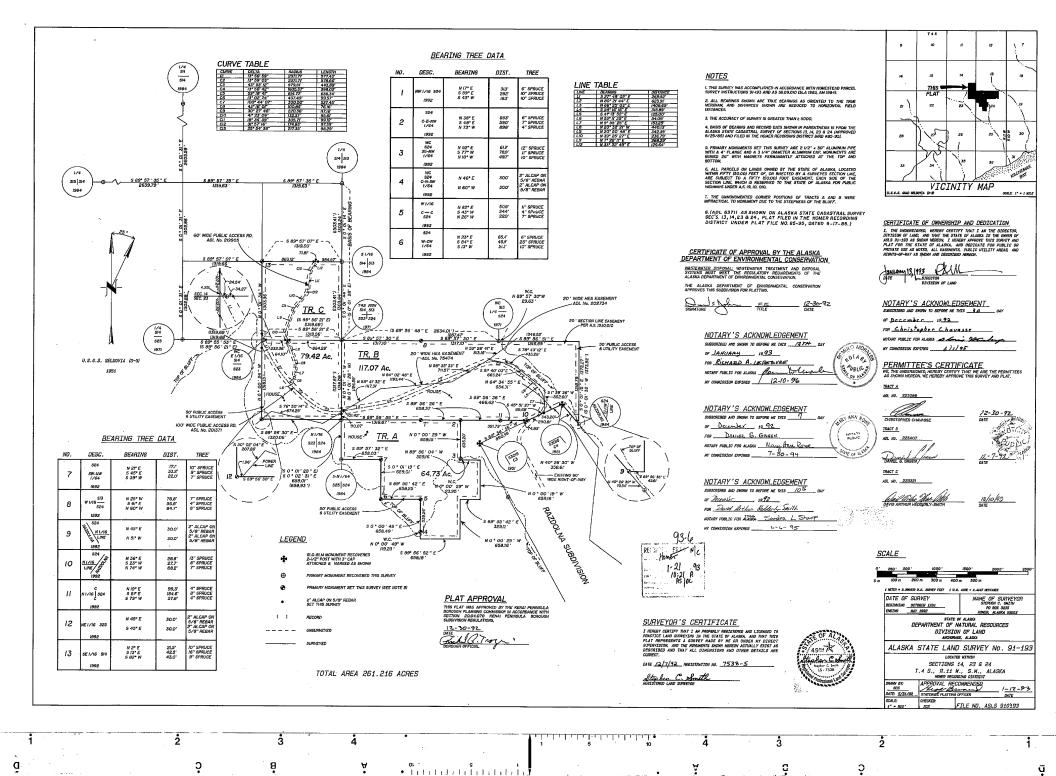
Bobbi Jo Sjogren GIS Specialist 907.714.2222

<image001.png>

<SN2023-1_Aerial.pdf>



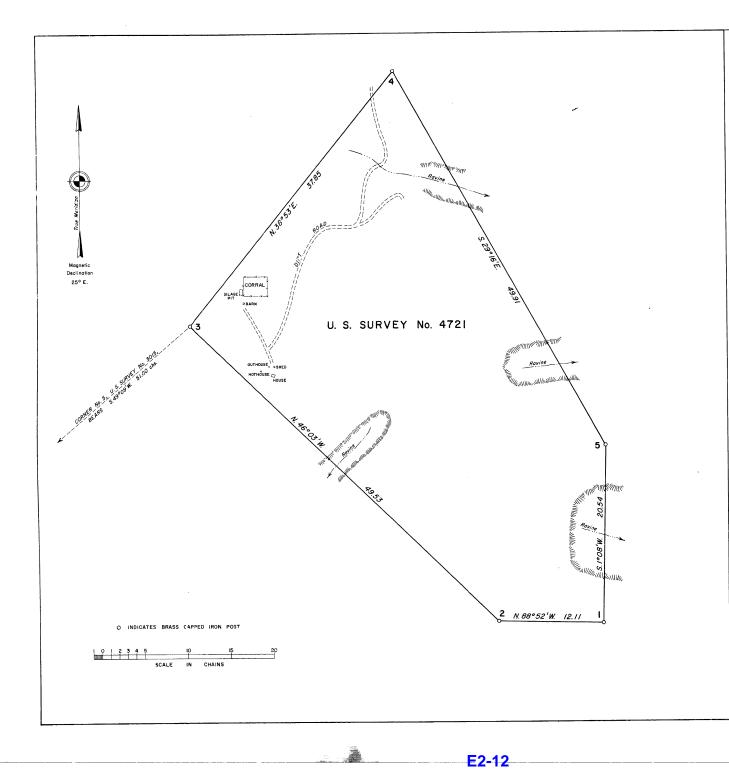
E2-10



E2-11

.

ORIGINAL



U. S. SURVEY No. 4721, ALASKA situated

> ON A HIGH PLATEAU BETWEEN FOX AND MOOSE CREEKS

APPHOXIMATE GEOGRAPHIC POSITION OF CORNER NO. 3 LATITUDE 59° 49' 31" N., LONGITUDE 151° 04' 17" W.

AREA: 157.81 ACRES

SURVEYED BY:

RALPH J. ELLIS, SUPERVISORY CADASTRAL SURVEYOR

JUIN 31 TO AUGUST 5, 1964

Under Special Instructions Dated March 6, 1964, and Approved March 11, 1964

UNITED STATES DEPARTMENT OF THE INTERIOR BUREAU OF LAND MANAGEMENT Washington, D. C. July 21, 1966

This plat is strictly conformable to the approved field notes, and the survey, having been correctly executed in accordance with the requirements of law and the regulations of this Bureau, is hereby accepted.

For the Director

Chief, Division of Engineering



144 N. Binkley Street, Soldotna, Alaska 99669 • (907) 714-2200 • (907) 714-2378 Fax

Peter A. Micciche Borough Mayor

PENINSULA CLARION

KENAI PENINSULA BOROUGH PLANNING COMMISSION NOTICE OF PUBLIC HEARING TO RENAME MURMANSK RD

Public notice is hereby given that a petition was received to name a private road in the Fox River area. Area under consideration is described as follows:

- A. Location: Murmansk Rd traveling through ASLS 91- 193, Alaska Stat DNR Land (18515036), and ASLS 83-112; T 4S R 11W SECTIONS 13, 14, 23 AND T 4S R 10 W SECTION 18 SEWARD MERIDIAN, AK; off of Basargin Rd in the Fox River Community; ESN 202; Reason for Renaming: *Petition from Adjoining Property Owners*; Proposed Name: *Willard Rd.*
- B. Purpose as stated in petition: "Google maps and signage labels road "Willard" after homestead family. The community uses the same common name. This request is made to allow package delivery company's to perform deliveries on the road."
- C. Petitioner(s): Donald Shubin / Head of Bay Homestead, LLC

The location of the proposed street renaming is provided on the attached map. Public hearing will be held by the Kenai Peninsula Borough Planning Commission on **Monday, April 24, 2023**, commencing at **7:30 p.m.**, or as soon thereafter as business permits. The meeting is being held in person at the Betty J. Glick Assembly Chambers of the Kenai Peninsula Borough George A. Navarre Administration Building, 144 N. Binkley Street, Soldotna, Alaska and remotely through zoom.

To attend the meeting using Zoom from a computer, visit **https://us06web.zoom.us/j9077142200**. You may also connect to Zoom by telephone, by calling toll free **1-888-788-0099** or **1-877-853-5247**. If calling in you will need the Meeting ID of 907 714 2200. Additional information about connecting to the meeting may be found at <u>https://www.kpb.us/planning-dept/planning-commission</u>.

Anyone wishing to testify may attend the meeting in person or through Zoom. Written testimony may be submitted by email to <u>addressing@kpb.us</u>, or mailed to the attention of Addressing, Kenai Peninsula Borough Planning Department, 144 N. Binkley Street, Soldotna, Alaska 99669. [Written comments may also be sent by Fax to 907-714-2378.] All written comments or documents must be submitted by **1:00 PM**, **Friday, April 21, 2023.** The deadline to submit written comments or documents does not impact the ability to provide verbal testimony at the public hearing.

For additional information contact Addressing (addressing@kpb.us), Planning Department, 714-2200 (1-800-478-4441 toll free within Kenai Peninsula Borough).

New name suggestions must not be on the 911 Street Naming Master Street Address Guide List: <u>https://www.kpb.us/images/KPB/PLN/911/Road Inventory.pdf</u> AND new name suggestions must be checked



144 N. Binkley Street, Soldotna, Alaska 99669 • (907) 714-2200 • (907) 714-2378 Fax

Peter A. Micciche Borough Mayor

and approved by the Planning Department.

PLEASE NOTE: The Planning Commission may approve a name suggested by landowners, interested parties, or the planning staff. An entirely different name can also be suggested and approved by the Commission during the public hearing.

PLEASE NOTE: Upon adoption of a street name change resolution, no reapplication or petition concerning the name of the same street may be filed within one calendar year of the final adoption, except in the case where new evidence or circumstances exist that were not available, present or reasonably ascertainable when the original resolution was adopted (KPB 14.10.050).

SN 2023-1

18515036

ALASKA STATE D N R 550 W 7TH AVE STE 650 ANCHORAGE, AK 99501 100 Residential Vacant

18521060

CHEW ROBERT E 312 PINE NEEDLE RD BOULDER, CO 80304 110 Residential Dwelling - single

18525901

HEAD OF THE BAY HOMESTEAD LLC PO BOX 14994 IRVINE, CA 92623 105 Residential Improved Land

18525902

HEAD OF THE BAY HOMESTEAD LLC PO BOX 14994 IRVINE, CA 92623 550 General Farm/Agricultural