

The GRANTOR, **KENAI PENINSULA BOROUGH**, whose mailing address is 144 North Binkley Street, Soldotna, Alaska 99669, for and in consideration of ten dollars, and other valuable consideration, in hand paid, conveys and quitclaims to the GRANTEE, **STATE OF ALASKA**, **DEPARTMENT OF TRANSPORTATION AND PUBLIC FACILITIES**, whose mailing address is P.O. Box 196900, Anchorage, Alaska 99519, all rights, title, and interest, if any, which it has or may hereinafter acquire in the following-described real estate located in the State of Alaska, all that part of the following-described land:

Parcel 17: A portion of :

Tract "A", Alaska State Land Survey 2003-2, according to the official plat thereof, filed under Plat Number 2005-10, records of the Seward Recording District, Third Judicial District, State of Alaska. Containing 50.130 acres, more or less.

Parcel 18: A portion of :

Tract "A", Alaska State Land Survey 2002-5, according to the official plat thereof, filed under Plat Number 2003-3, records of the Seward Recording District, Third Judicial District, State of Alaska. Containing 9.177 acres, more or less.

Parcel 19A&B: A portion of :

Tract "J", Birch and Grouse Ridge Subdivision, according to the official plat thereof, filed under Plat Number 2004-14, records of the Seward Recording District, Third Judicial District, State of Alaska. Containing 15.714 acres, more or less.

Parcel 20: A portion of :

Government Lots 1,2,3 & 4, Section 28, Township 5 North, Range 3 West, records of the Seward Recording District, Third Judicial District, State of Alaska. Containing 36.149 acres, more or less.

Parcel 22: A portion of :

Tract "F", Birch and Grouse Ridge Subdivision, according to the official plat thereof, filed under Plat Number 2004-14, records of the Seward Recording District, Third Judicial District, State of Alaska. Containing 1.378 acres, more or less.

Parcel 23: A portion of :

Lot 8, Birch and Grouse Ridge Subdivision, according to the official plat thereof, filed under Plat Number 2004-14, records of the Seward Recording District, Third Judicial District, State of Alaska. Containing 0.525 acres, more or less.

Parcel 24: A portion of :

Lot 7, Birch and Grouse Ridge Subdivision, according to the official plat thereof, filed under Plat Number 2004-14, records of the Seward Recording District, Third Judicial District, State of Alaska. Containing 1.103 acres, more or less.

Parcel 25: A portion of :

Lot 6, Birch and Grouse Ridge Subdivision, according to the official plat thereof, filed under Plat Number 2004-14, records of the Seward Recording District, Third Judicial District, State of Alaska. Containing 1.631 acres, more or less.

Parcel 26: A portion of :

Lot 5, Birch and Grouse Ridge Subdivision, according to the official plat thereof, filed under Plat Number 2004-14, records of the Seward Recording District, Third Judicial District, State of Alaska. Containing 1.667 acres, more or less.

Parcel 27: A portion of :

Lot 4, Birch and Grouse Ridge Subdivision, according to the official plat thereof, filed under Plat Number 2004-14, records of the Seward Recording District, Third Judicial District, State of Alaska. Containing 2.259 acres, more or less.

Parcel 28: A portion of :

Lot 3, Birch and Grouse Ridge Subdivision, according to the official plat thereof, filed under Plat Number 2004-14, records of the Seward Recording District, Third Judicial District, State of Alaska. Containing 2.325 acres, more or less.

Parcel 29: A portion of :

Lot 2, Birch and Grouse Ridge Subdivision, according to the official plat thereof, filed under Plat Number 2004-14, records of the Seward Recording District, Third Judicial District, State of Alaska. Containing 0.406 acres, more or less.

Parcel 30: A portion of :

Tract "B", Birch and Grouse Ridge Subdivision, according to the official plat thereof, filed under Plat Number 2004-14, records of the Seward Recording District, Third Judicial District, State of Alaska. Containing 8.192 acres, more or less.

Parcel 31: A portion of :

Tract "A", Birch and Grouse Ridge Subdivision, according to the official plat thereof, filed under Plat Number 2004-14, records of the Seward Recording District, Third Judicial District, State of Alaska. Containing 8.265 acres, more or less.

Parcel 32: A portion of :

Tract "A" of US Survey No. 5105, records of the Seward Recording District, Third Judicial District, State of Alaska. Containing 4.264 acres, more or less.

which lies within the right-of-way lines of Alaska Project No. Z530140000 delineated as to said tracts of land on the plats attached hereto and made a part hereof of this instrument and designated as Parcels 17-18, 19A & B, 20 and 22-32. Said parcels, containing 143.185 acres, more or less, in addition to existing right-of-way, is hereby conveyed to the State Of Alaska, Department Of Transportation And Public Facilities.

This property is acquired to enable the State of Alaska to construct and maintain a public highway for the Alaska Project identified above, commonly referred to as the Cooper Landing Bypass, as a controlled access facility in accordance with AS 19.20.020 - AS 19.20.070. Included in the acquisition of the above-described property is a fee simple interest together with all easements or any rights of ingress or egress to, from, or across the controlled access facility, to or from the remaining property of which the above-described property was a part.

Dated this _____ day of _____, 2___.

ATTEST:

Kenai Peninsula Borough:

By: _____

Filed for Record at the Request of and Return to: DOT&PF ROW Engineering P.O. Box 196900 Anchorage, AK 99519-6900

State Business-No Charge

CORPORATE ACKNOWLEDGMENT

STATE OF ALASKA)
	: ss
3 RD JUDICIAL DISTRICT)

On this _____ day of ______, 2____, before me, the undersigned, a Notary Public in and for the State of Alaska, personally appeared ______ for the Kenai Peninsula Borough, known to me to be the identical individual who executed the foregoing instrument, and who acknowledged to me that they executed the same freely and voluntarily, with full authority to do so and with full knowledge of its contents, for the uses and purposes therein mentioned.

IN WITNESS WHEREOF, I have hereunto set my hand and affixed my official seal the day and year above written.

Notary Public in and for the State of Alaska My Commission Expires: _____

CERTIFICATE OF ACCEPTANCE

THIS IS TO CERTIFY that the STATE OF ALASKA, DEPARTMENT OF TRANSPORTATION AND PUBLIC FACILITIES, Grantee herein, acting by and through its Commissioner, hereby accepts for public purposes the real property, or interest therein, described in this instrument and consents to the recordation thereof.

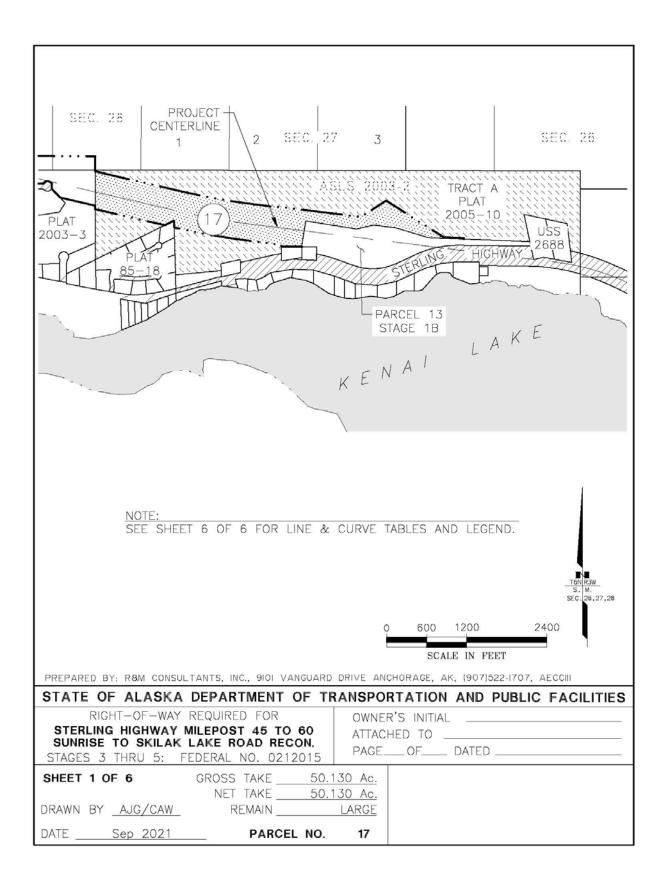
IN WITNESS WHEREOF, I have hereunto set my hand this ____ day of _____,

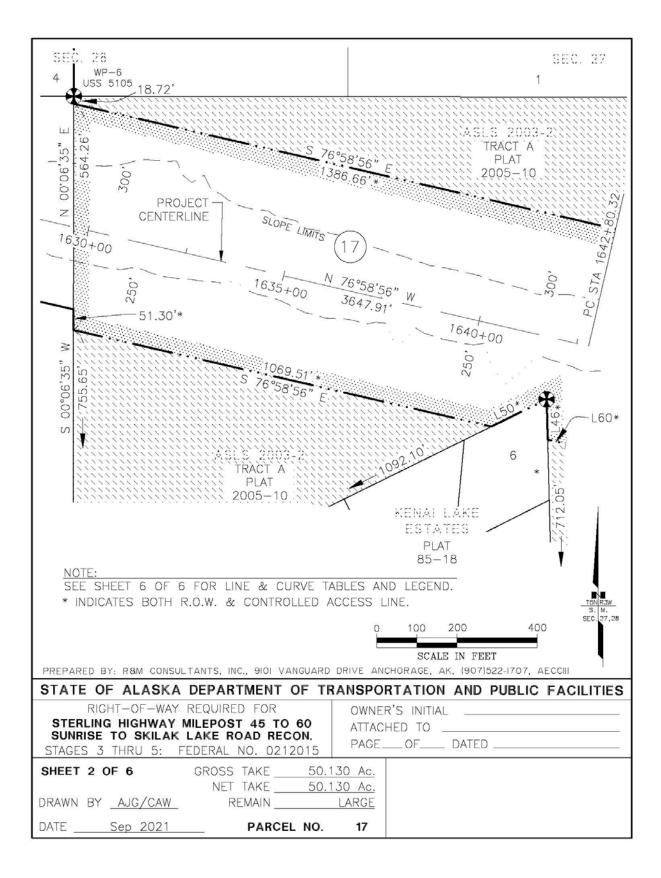
2____.

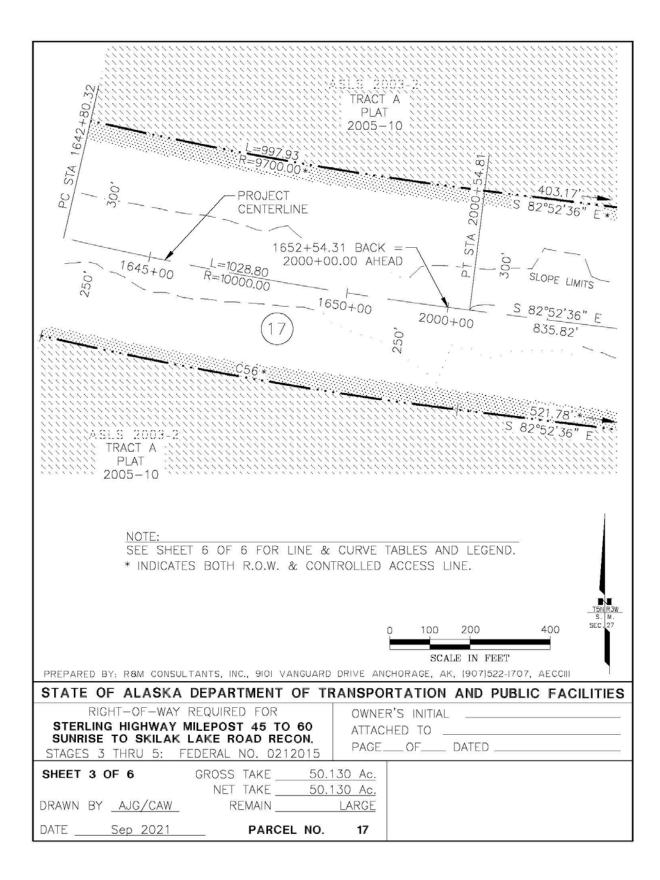
DEPARTMENT OF TRANSPORTATION AND PUBLIC FACILITIES

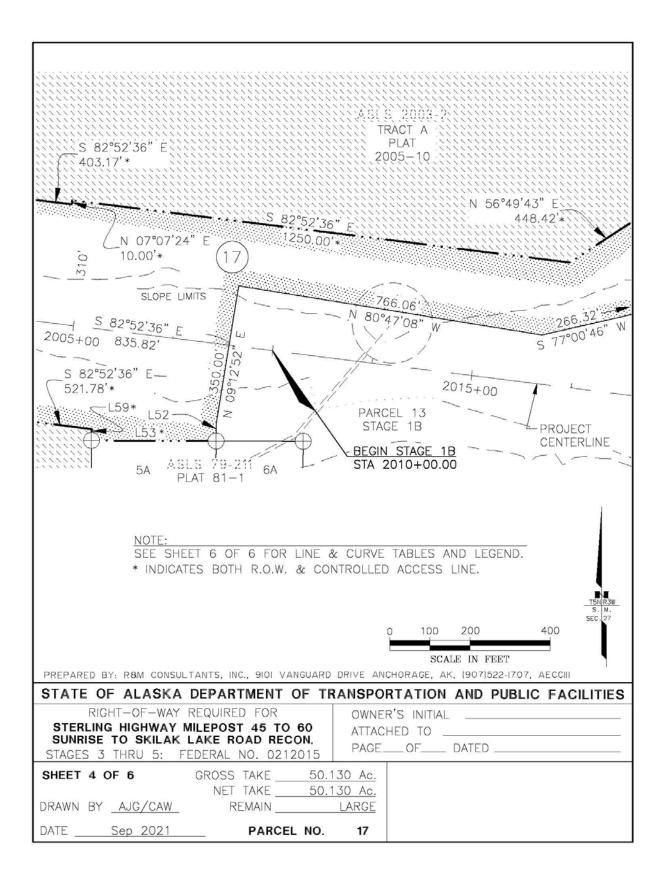
Ву: _____

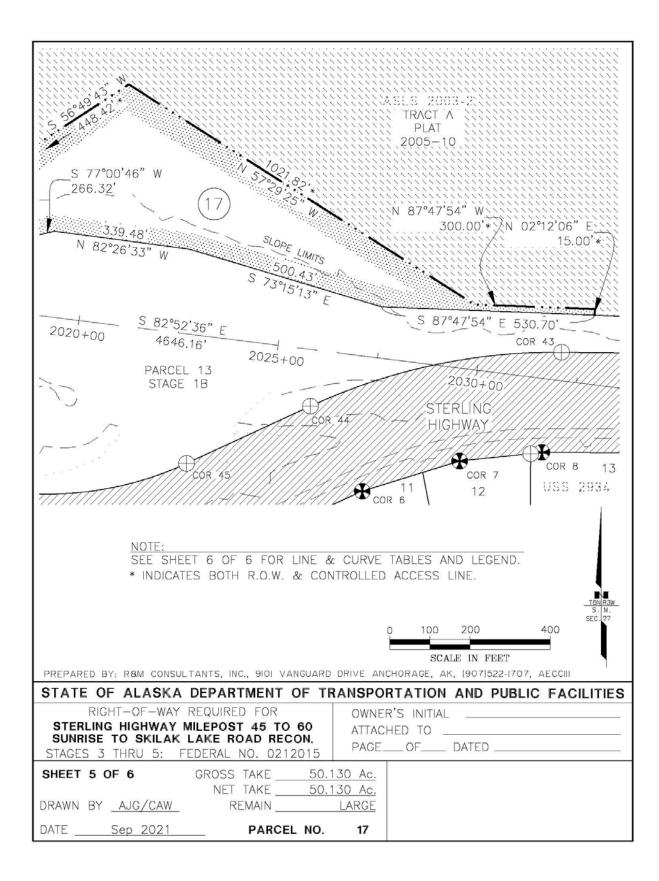
For the Commissioner











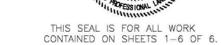
LINE TABLE							
LINE #	LENGTH	DIRECTION					
L46	100.50'	S 01°29'10" E					
L50	153.71'	N 63°44'45" E					
L52	41.31'	S 00°15'01" W					
L53	310.50'	S 89°45'24" E					
L59	28.38'	N 00°13'39" E					
L60	46.94'	S 76°58'56″E					

			CURVE	TABLE		
CURVE #	LENGTH	RADIUS	DELTA	CHORD LENGTH	CHORD DIRECTION	TANGENT
C56	1054.52'	10250.00'	005°53'40"	1054.05'	S 79°55'46" E	527.72'

GENERAL NOTE: THIS PLAT IS USED FOR THE ESTABLISHMENT OF THE RIGHT OF WAY BOUNDARY ONLY, AND SHOULD NOT BE USED AS A BASIS FOR ESTABLISHING ADJOINING PROPERTY LINES AND CORNERS.

LEGEND:

- PRIMARY GOVERNMENT MONUMENT
- PRIMARY PROPERTY MONUMENT
- ··· -- CONTROLLED ACCESS & RIGHT OF WAY LINE
- RIGHT OF WAY LINE
- EXISTING RIGHT-OF-WAY
 - RIGHT-OF-WAY REQUIRED
 - AREA REMAINING



4Q TH

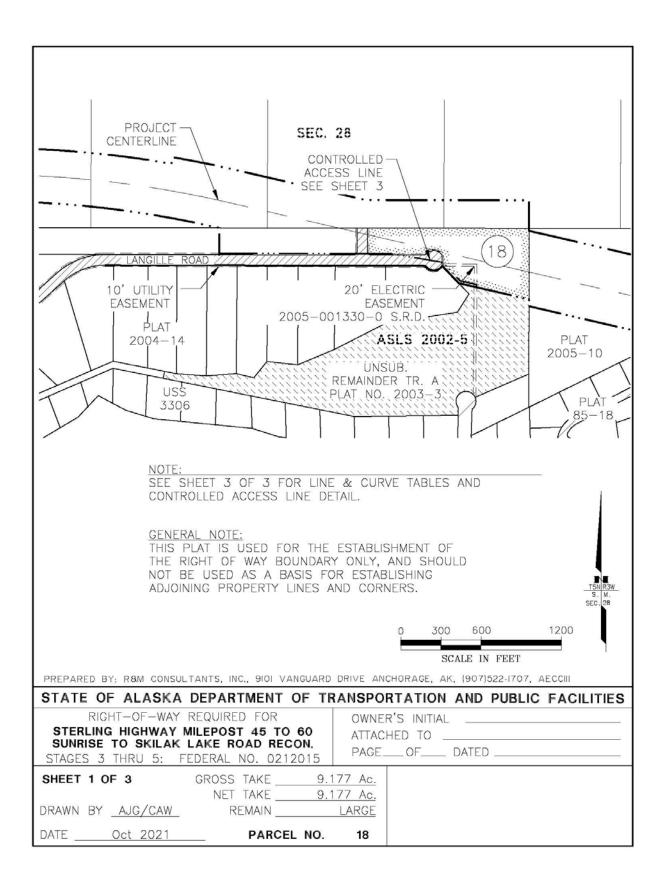
130

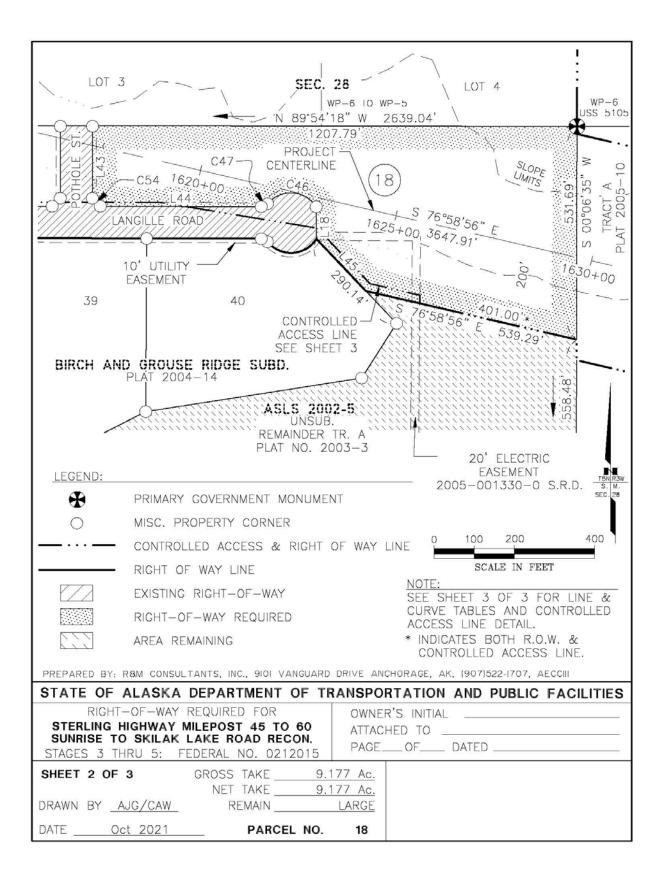
......

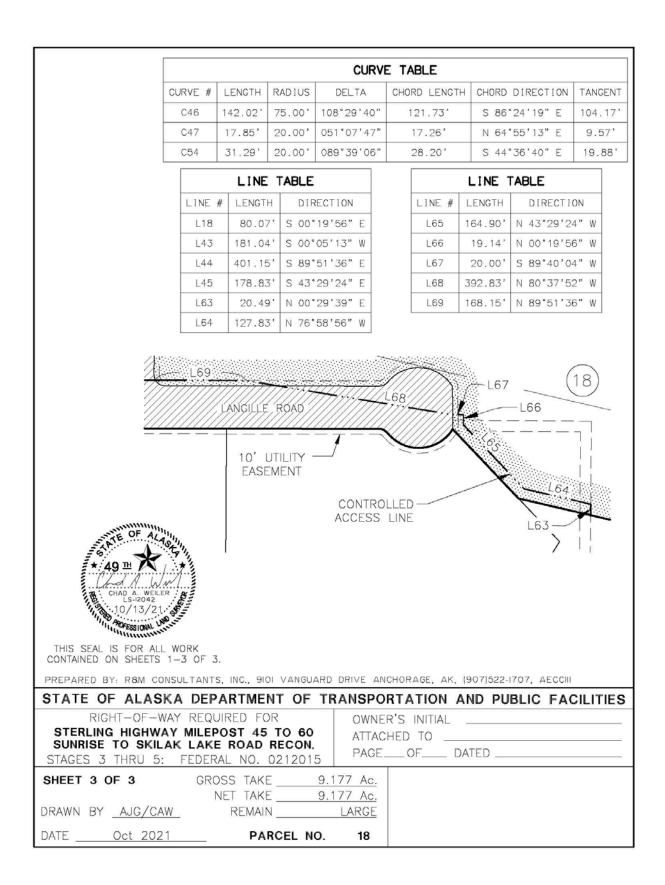
OF ALA

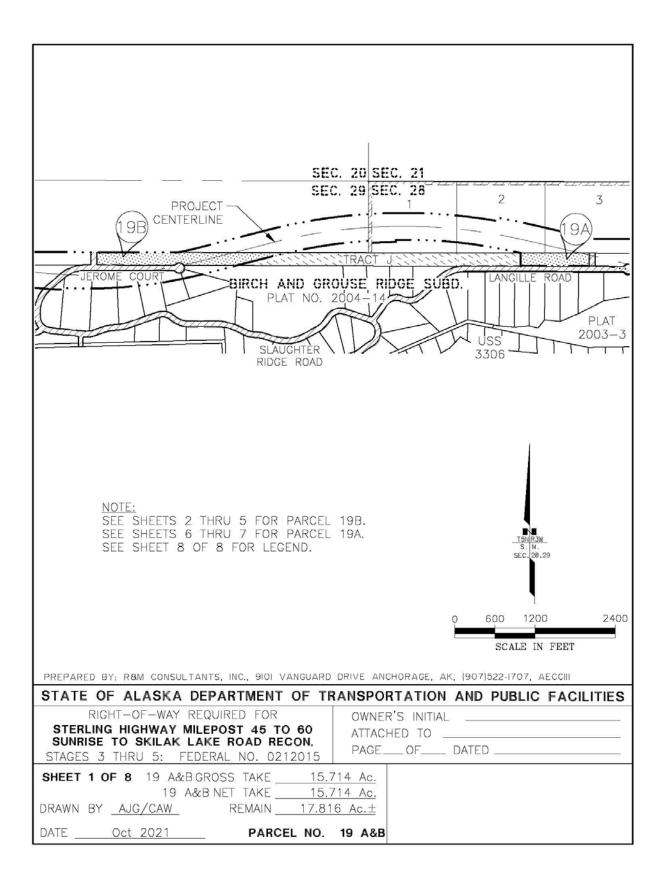
PREPARED BY: R8M CONSULTANTS, INC., 9101 VANGUARD DRIVE ANCHORAGE, AK, (907)522-1707, AECCIII


sectors sectors to the sector sectors		
STATE OF ALASKA DEPARTMENT C	F TRANSPORTA	TION AND PUBLIC FACILITIES
RIGHT-OF-WAY REQUIRED FOR STERLING HIGHWAY MILEPOST 45 TO SUNRISE TO SKILAK LAKE ROAD RECO STAGES 3 THRU 5: FEDERAL NO. 0212	ATTACHED	NITIAL TO F DATED
SHEET 6 OF 6 GROSS TAKE		
DRAWN BY AJG/CAW REMAIN	LARGE	
DATE <u>Sep 2021</u> PARCEL	NO. 17	

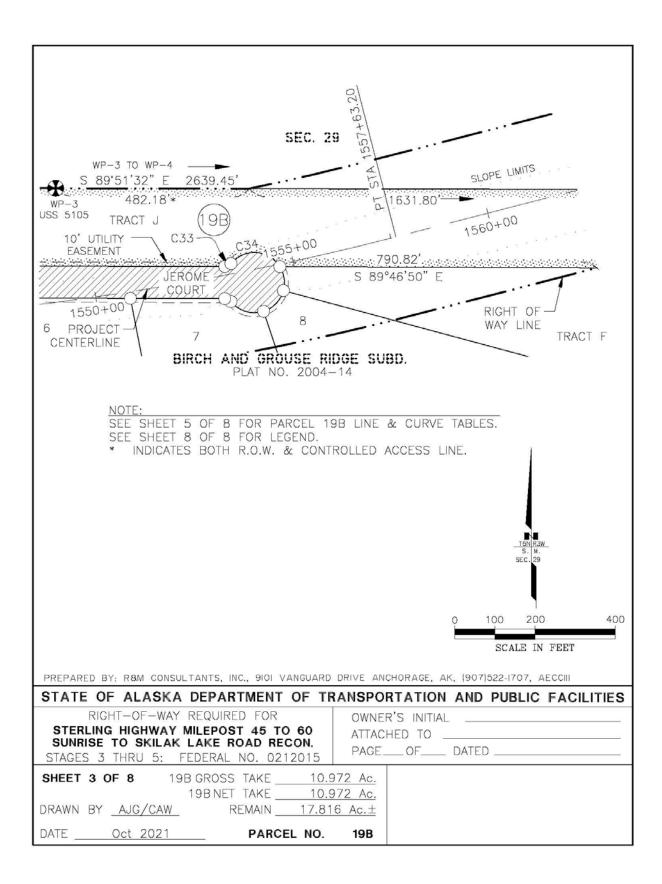


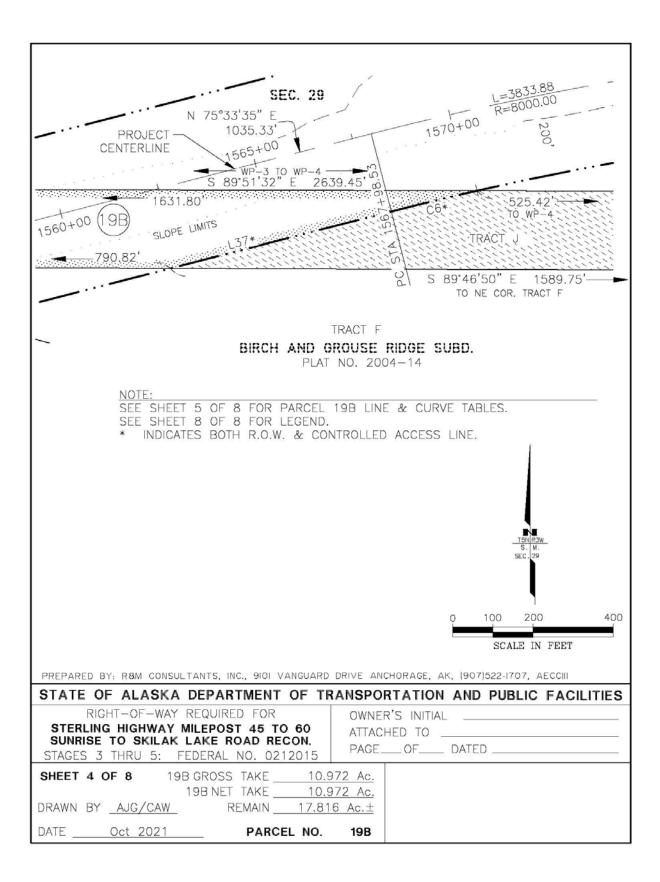













LINE & CURVE TABLES PARCEL 19B

LINE TABLE								
LINE #	LENGTH	DIRECTION						
L35	174.39'	S 00°04'59" W						
L37	568.64'	N 75°33'35" E						

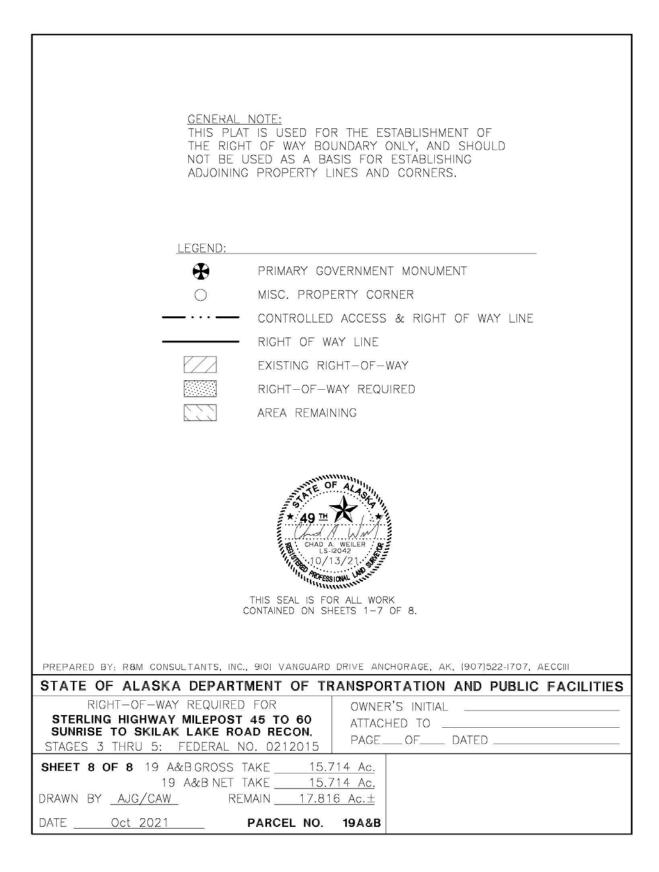
CURVE TABLE								
CURVE #	LENGTH	RADIUS	DELTA	CHORD LENGTH	CHORD DIRECTION	TANGENT		
C32	31.50'	20.00'	090°13'52"	28.34'	S 44°43'28" E	20.08'		
C33	17.70'	20.00'	050°42'33"	17.13'	N 64°41'40" E	9.48'		
C34	142.50'	75.00'	108°51'55"	122.01'	N 86°22'10″W	104.89'		
C66	220.05'	7800.00'	001°36'59"	220.05'	N 76°22'04" E	110.03'		

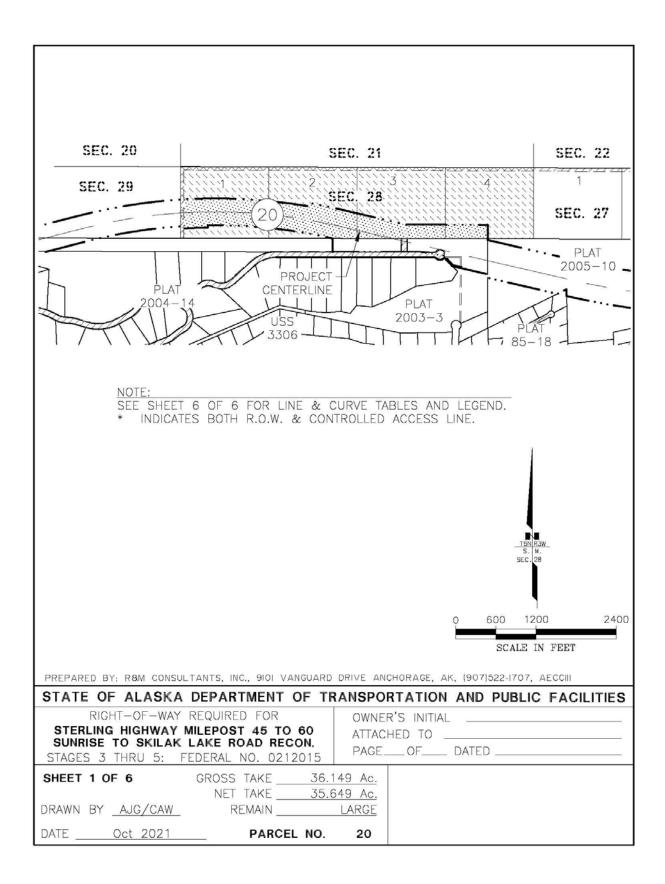
PREPARED BY: R8M CONSULTANTS, INC., 9101 VANGUARD DRIVE ANCHORAGE, AK, 1907)522-1707, AECCIII

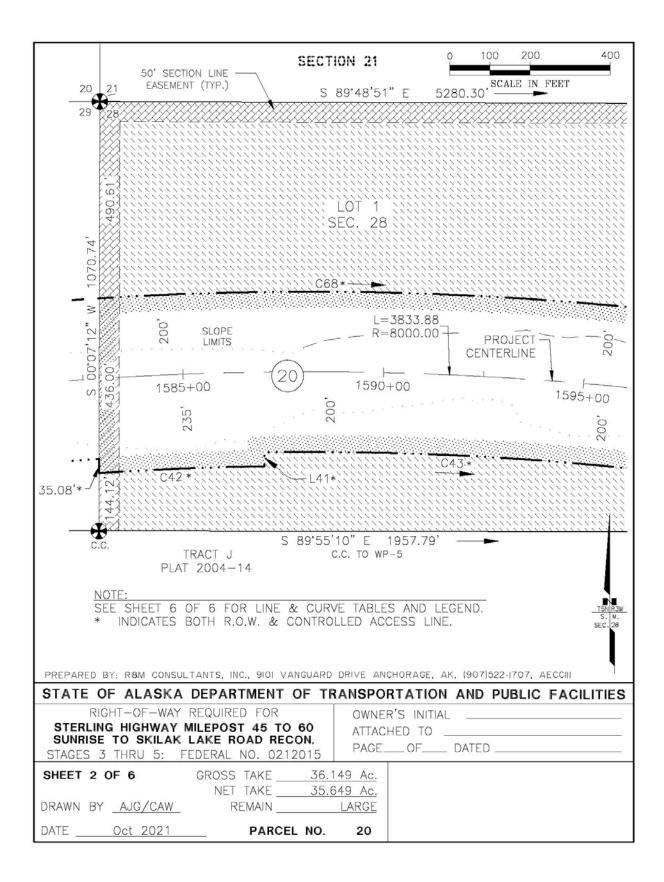
STATE OF ALASKA DEPARTMENT OF TR	RANSPORTATION AND PUBLIC FACILITIES
RIGHT-OF-WAY REQUIRED FOR STERLING HIGHWAY MILEPOST 45 TO 60 SUNRISE TO SKILAK LAKE ROAD RECON. STAGES 3 THRU 5: FEDERAL NO. 0212015	OWNER'S INITIAL ATTACHED TO PAGEOF DATED
SHEET 5 OF 8 19B GROSS TAKE 10.9 19B NET TAKE 10.9 DRAWN BY AJG/CAW REMAIN 17.81 DATE Oct 2021 PARCEL NO.	72 Ac.

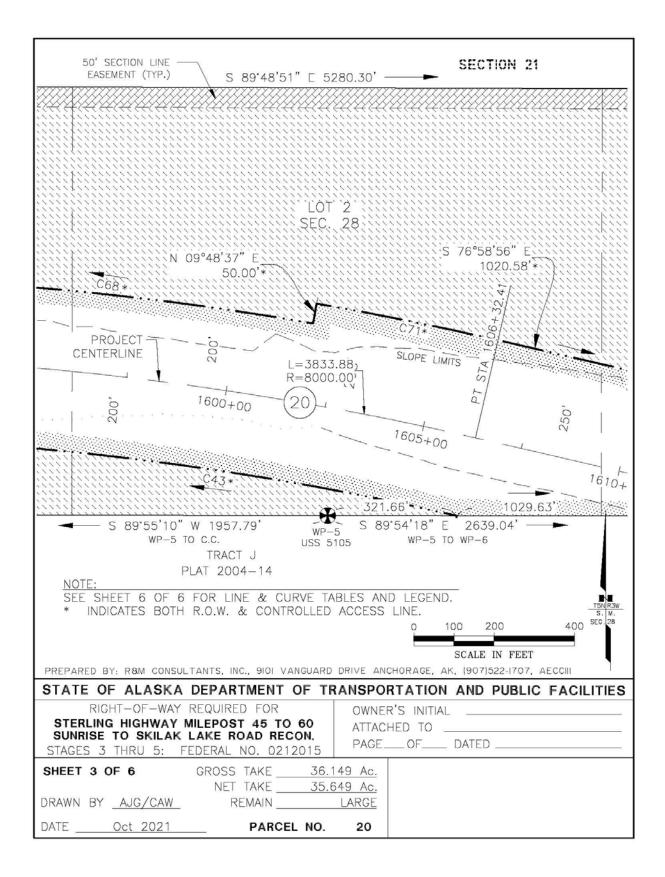


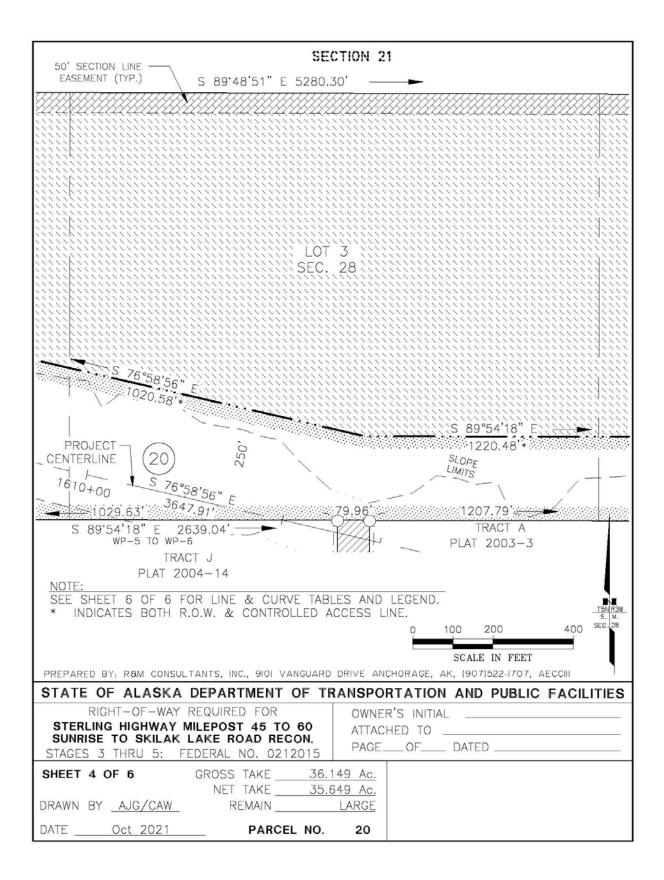
			L) CUF RCEL	RVE TABL 19A	ES			
			Γ		LINE	TABLE				
				LINE # L	ENGTH	DIRECTI	ON			
			Ī	L39 2	00.33'	S 00°08'0	9" W			
			[L40 1	80.96'	N 00°07'5	7"E			
				CU	RVE T	ABLE				
	CURVE #	LENGTH	RADIUS	DELTA	СНО	RD LENGTH	CHOR	DIRECTION	TANGENT	
	C51	31.48'	20.00'	090°11'0	3"	28.33'	N 44	4°55'28" E	20.06'	ļ
PREPARED	BY: R8M (CONSULTA	NTS, INC.,	. 9101 VANG	SUARD D	RIVE ANCHO	RAGE.	AK, (907)522-	-1707, AECO	CIII
2010/2012/02/02/02/02/02	100							N AND PU		
STERLI	E TO SK	VAY MIL ILAK LA	EPOST	FOR 45 TO 6 AD RECO 0. 02120	N.	ATTACHE	о то	al dated		
SHEET 7		19	A NET T	AKE	4.74	2 Ac.				
DATE										
			_							

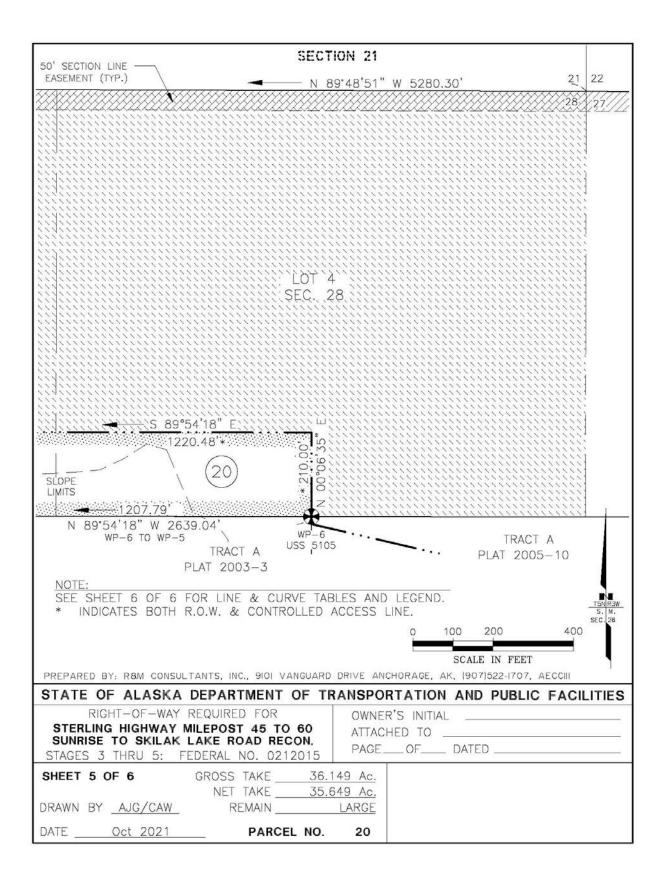




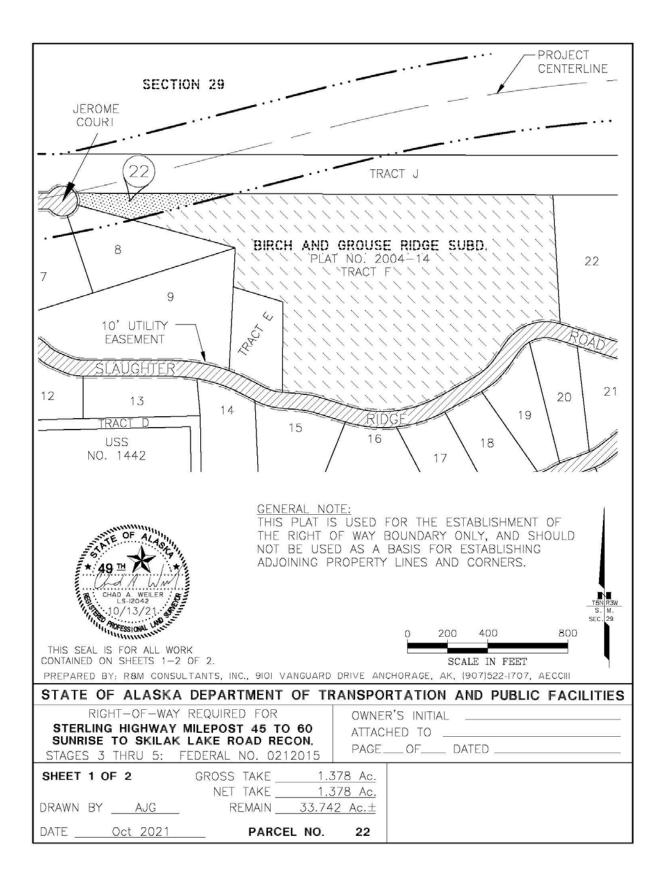


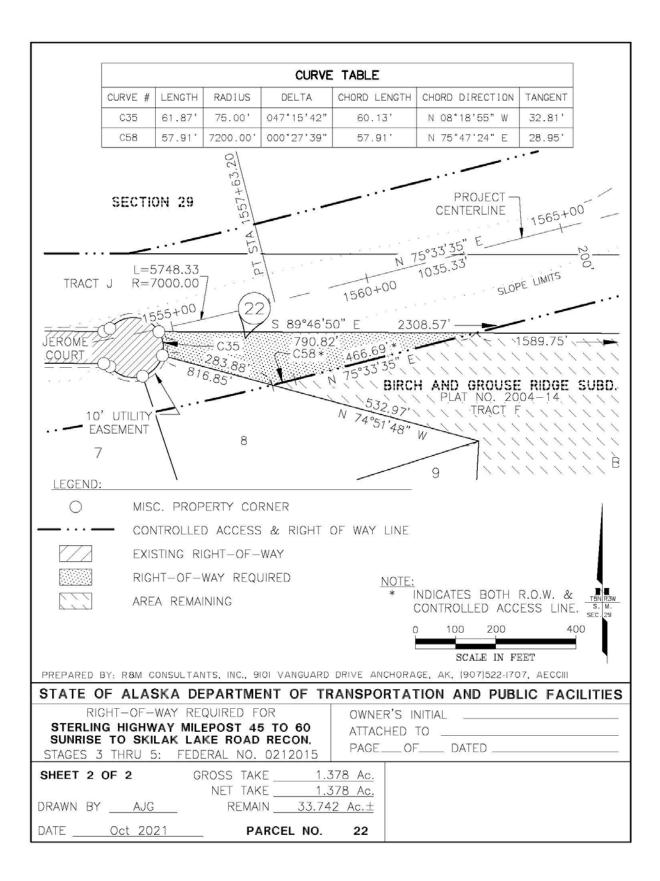


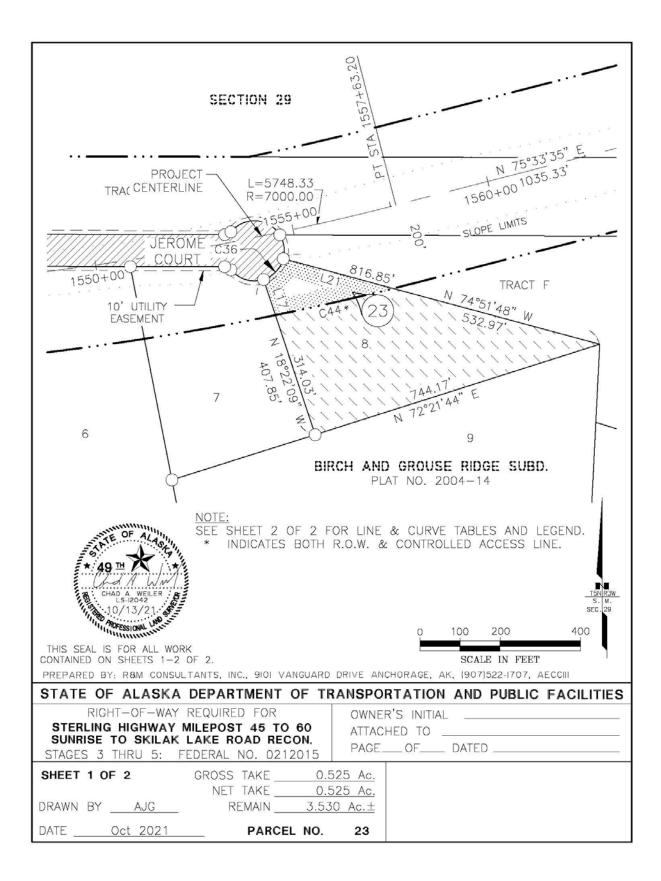




				LINE	TABLE	7	
			LIN	E # LENGTH	DIRECTION	-	
			L4	1 35.00'	N 00°49'19" W	6	
	-			'	1		
		1		CURVE	TABLE		
	CURVE #	LENGTH	RADIUS	DELTA	CHORD LENGTH	CHORD DIRECTION	TANGENT
	C42	412.73'	7765.00'	003°02'43"	412.68'	N 87°39'19" E	206.41'
	C43	1882.48'	7800.00'	013°49'41"	1877.91'	N 83°54'29" W	945.83'
	C68	1927.60'	8200.00'	013°28'07"	1923.17'	S 86°55'16" E	968.26'
	C71	461.45'	8250.00'	003°12'17"	461.39'	S 78°35'04" E	230.78'
		LEGEN	D:				_
			PR	MARY GOVE	RNMENT MONU	JMENT	
		\oplus	PRI	MARY PROF	PERTY MONUME	ENT	
		0	MIS	C. PROPER	TY CORNER		
		<u> </u>	со	NTROLLED A	CCESS & RIG	HT OF WAY LINE	
			RIG	HT OF WAY	LINE		
		\langle / \rangle	EXI	STING RIGH	T-OF-WAY		
			RIG	HT-OF-WAY	Y REQUIRED		
			AR	ea remainin	١G	549 H	
TH TH NO	E RIGHT T BE US	IS USED OF WAY ED AS A	BOUNDARY BASIS FO	ESTABLISHN ONLY, AN R ESTABLIS ND CORNER	D SHOULD HING	CHAD A LS-I 10/1	WEILER : 6
						THIS SEAL IS FO CONTAINED ON SH	
PREPARED	BY: R&M	CONSULTAN	NTS, INC., 91	OI VANGUARD	DRIVE ANCHORA	GE, AK, (907)522-170	07, AECCIII
							LIC FACILITIES
STERL	RIGHT-OF-WAY REQUIRED FOR OWNER'S INITIAL STERLING HIGHWAY MILEPOST 45 TO 60 ATTACHED TO SUNRISE TO SKILAK LAKE ROAD RECON. ATTACHED TO STAGES 3 THRU 5: FEDERAL NO. 0212015 PAGE_OF_ DATED						
SHEET 6	6 OF 6	GI	ROSS TAK NET TAK	E <u>36.1</u> E <u>35.6</u>	549 Ac.		
DRAWN E	BY AJG/	CAW	REMAI	N	LARGE		
DATE	Oct 2	021	PA	RCEL NO.	20		







LINE TABLE							
LINE #	LENGTH	DIRECTION					
L17	93.82'	N 18°22'09" W					
L21	283.88'	N 74°51'48" W					

CURVE TABLE								
CURVE #	LENGTH	RADIUS	DELTA	CHORD LENGTH	CHORD DIRECTION	TANGENT		
C36	74.39'	75.00'	056°49'45"	71.38'	N 43°34'43" E	40.58'		
C44	301.16'	7200.00'	002°23'47"	301.13'	N 77°13'08" E	150.60'		



O MISC. PROPERTY CORNER

···· --- CONTROLLED ACCESS & RIGHT OF WAY LINE

EXISTING RIGHT-OF-WAY

RIGHT-OF-WAY REQUIRED

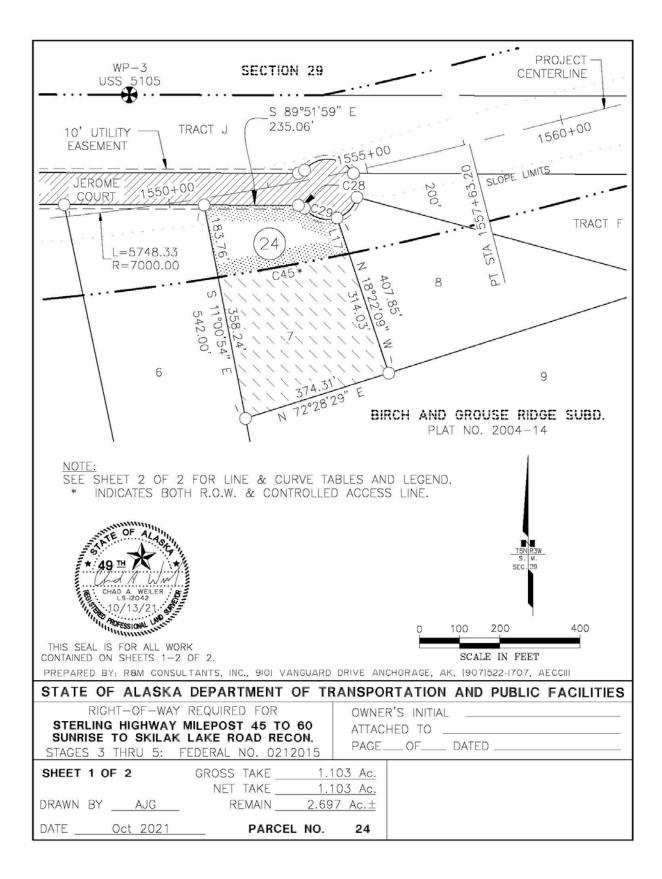
AREA REMAINING

Chd A Wirt

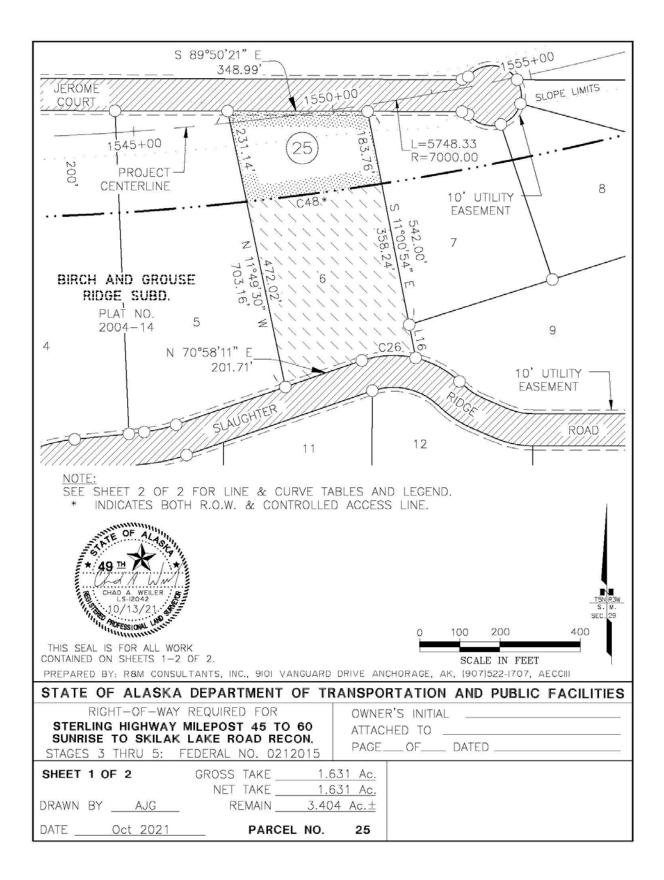
GENERAL NOTE: THIS PLAT IS USED FOR THE ESTABLISHMENT OF THE RIGHT OF WAY BOUNDARY ONLY, AND SHOULD NOT BE USED AS A BASIS FOR ESTABLISHING ADJOINING PROPERTY LINES AND CORNERS.

PREPARED BY: R8M CONSULTANTS, INC., 9101 VANGUARD DRIVE ANCHORAGE, AK, (907)522-1707, AECCIII

STATE OF ALASK	A DEPARTMENT OF T	RANSPO	RTATION	AND	PUBLIC	FACILITIES
STERLING HIGHWA SUNRISE TO SKILA	Y REQUIRED FOR Y MILEPOST 45 TO 60 K LAKE ROAD RECON. FEDERAL NO. 0212015	ATTAC	HED TO			
	GROSS TAKE 0 NET TAKE 0 REMAIN 3.5	.525 Ac.				
DATEOct 2021	PARCEL NO.	23				

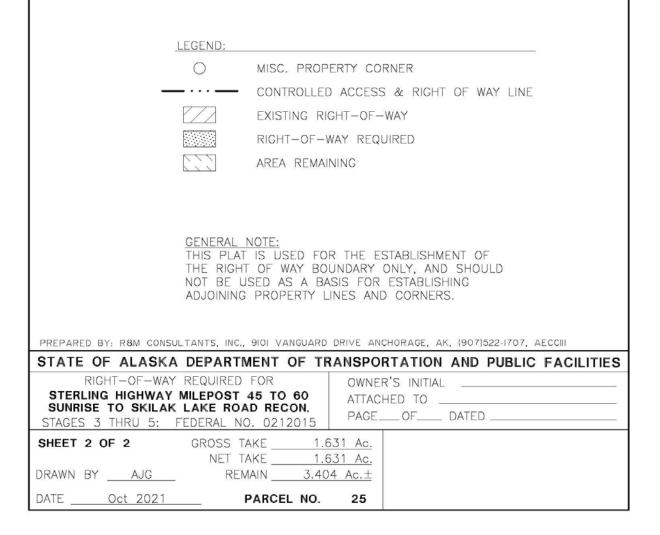


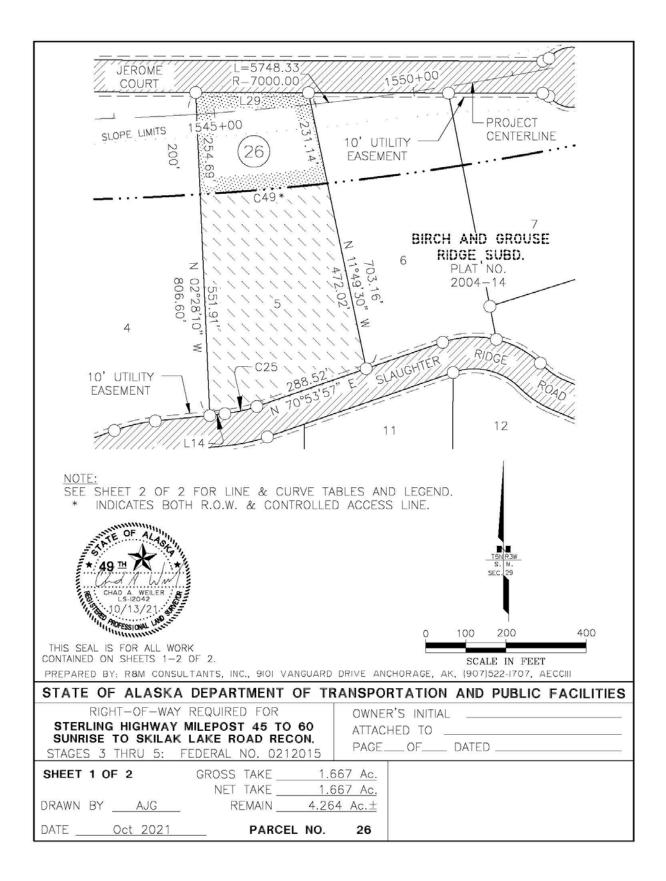
				LINE	TABLE							
			L	INE # LENGI	H DIRECI.	ION						
				L17 93.82	' N 18°22'0	9" W						
				Auto and the server	an-manager and							
1	CURVE #	LENGTH	RADIUS	DELTA	CHORD LENG							
_	C28	17.78'	20.00'	050*56'08"	17.20'	N 64°13'50" W	sense many					
-	C29	90.29'	75.00'	068°58'42"	84.94'	S 73*26'24" E	51.53'					
	C45	331.76'	7200.00'	002*38'24"	331.73'	N 79°44'13" E	165.91'					
		ĹF	GEND:									
LEGEND:												
 PRIMARY GOVERNMENT MONUMENT MISC. PROPERTY CORNER 												
CONTROLLED ACCESS & RIGHT OF WAY LINE												
	EXISTING RIGHT-OF-WAY											
						IKED						
	AREA REMAINING											
		G	ENERAL N	IOTE:								
		TH	IIS PLAT	IS USED FO		ABLISHMENT OF						
				SED AS A BA		NLY, AND SHOULD						
		A	JOINING	PROPERTY L	INES AND	CORNERS.						
PREPARED	BY: R8M	1 CONSULT	ANTS, INC.,	9101 VANGUAR	D DRIVE ANCI	HORAGE, AK, (907)522	-1707, AECCIII					
STATE	OF AL	ASKA I	DEPART	MENT OF T	RANSPOR	TATION AND PU	JBLIC FACILITIES					
2.1			EQUIRED									
2 - 12 - 10 - 10 - 10 - 10 - 10 - 10 - 1				45 TO 60 D RECON.								
STAGES	3 THRU	5: FE	DERAL NO	0. 0212015	PAGE_	OFDATED						
SHEET 2	OF 2			AKE 1.								
DRAWN B	YA	JG		AKE1. 1AIN2.6								
DATE	Oct 2	2021	_ 1	PARCEL NO.	24							



LINE TABLE								
LINE #	LENGTH	DIRECTION						
L16	84.19'	S 10°57'52" E						

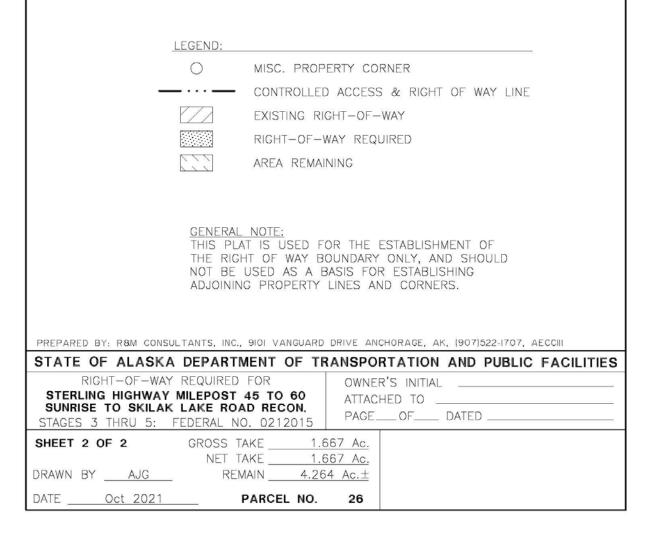
CURVE TABLE											
CURVE #	LENGTH	RADIUS	DELTA	CHORD LENGTH	CHORD DIRECTION	TANGENT					
C26	135.75'	240.00'	032°24'29"	133.95'	S 87°05'19"W	69.74'					
C48	339.74'	7200.00'	002°42'13"	339.71'	N 82°24'32" E	169.90'					

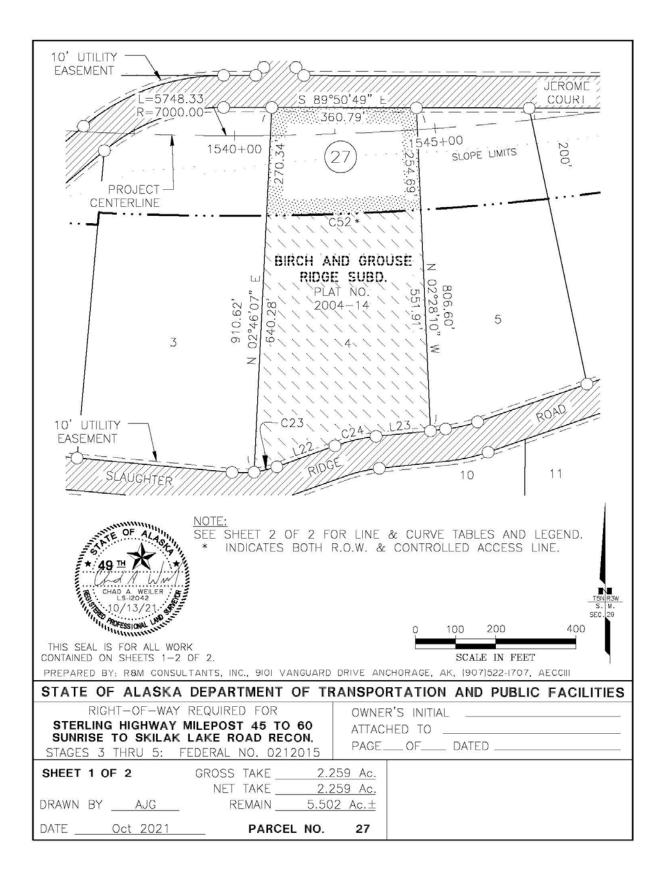




LINE TABLE						
LINE #	LENGTH	DIRECTION				
L14	38.15'	N 82°54'28" E				
L29	280.78'	S 89°52'22" E				

	CURVE TABLE							
CURVE #	LENGTH	RADIUS	DELTA	CHORD LENGTH	CHORD DIRECTION	TANGENT		
C25	81.78'	360.00'	013°00'58"	81.61'	N 77°20'45" E	41.07'		
C49	318.39'	7200.00'	002°32'01"	318.37'	N 85°01'39" E	159.22'		

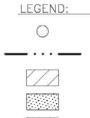


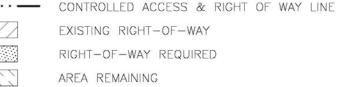


LINE TABLE						
LINE #	LENGTH	DIRECTION				
L22	154.14'	N 70°10'33" E				
L23	136.32'	N 84°16'06" E				

CURVE TABLE								
CURVE #	LENGTH	RADIUS	DELTA	CHORD LENGTH	CHORD DIRECTION	TANGENT		
C23	58.22'	260.00'	012°49'45"	58.10'	N 76°48'28" E	29.23'		
C24	105.26'	440.00'	013°42'22"	105.01'	S 77°01'06" W	52.88'		
C52	385.15'	7200.00'	003°03'54"	385.10'	N 87°49'36″E	192.62'		

MISC. PROPERTY CORNER

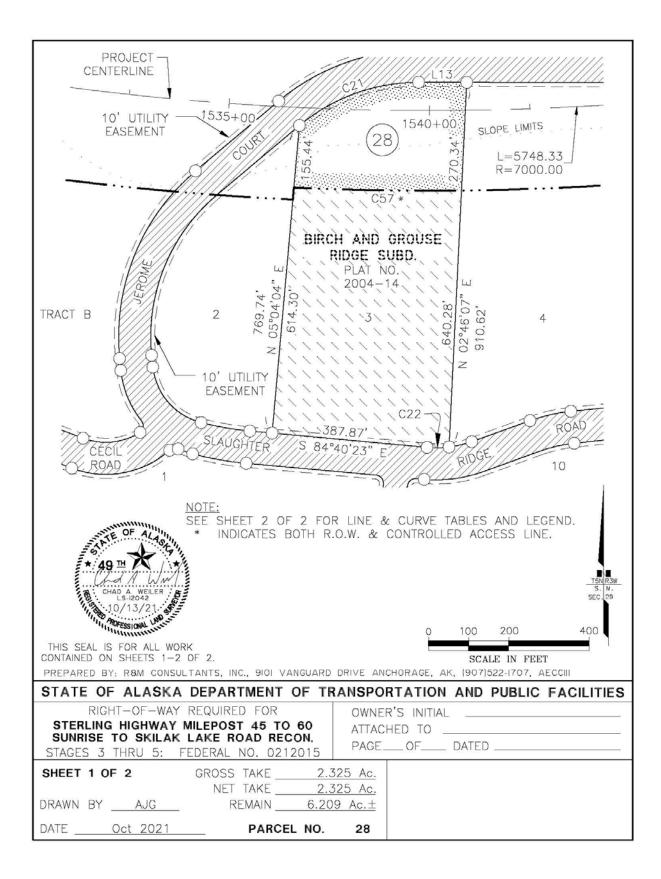




GENERAL NOTE: THIS PLAT IS USED FOR THE ESTABLISHMENT OF THE RIGHT OF WAY BOUNDARY ONLY, AND SHOULD NOT BE USED AS A BASIS FOR ESTABLISHING ADJOINING PROPERTY LINES AND CORNERS.

PREPARED BY: R8M CONSULTANTS, INC., 9101 VANGUARD DRIVE ANCHORAGE, AK, (907)522-1707, AECCIII

STATE OF ALASKA DEPARTMENT OF TH	RANSPORTATION AND PUBLIC FACILITIES
RIGHT-OF-WAY REQUIRED FOR STERLING HIGHWAY MILEPOST 45 TO 60 SUNRISE TO SKILAK LAKE ROAD RECON, STAGES 3 THRU 5: FEDERAL NO. 0212015	OWNER'S INITIAL ATTACHED TO PAGEOF DATED
SHEET 2 OF 2 GROSS TAKE 2.2 NET TAKE 2.2 DRAWN BY AJG REMAIN	259 Ac.
DATEOct 2021 PARCEL NO.	27

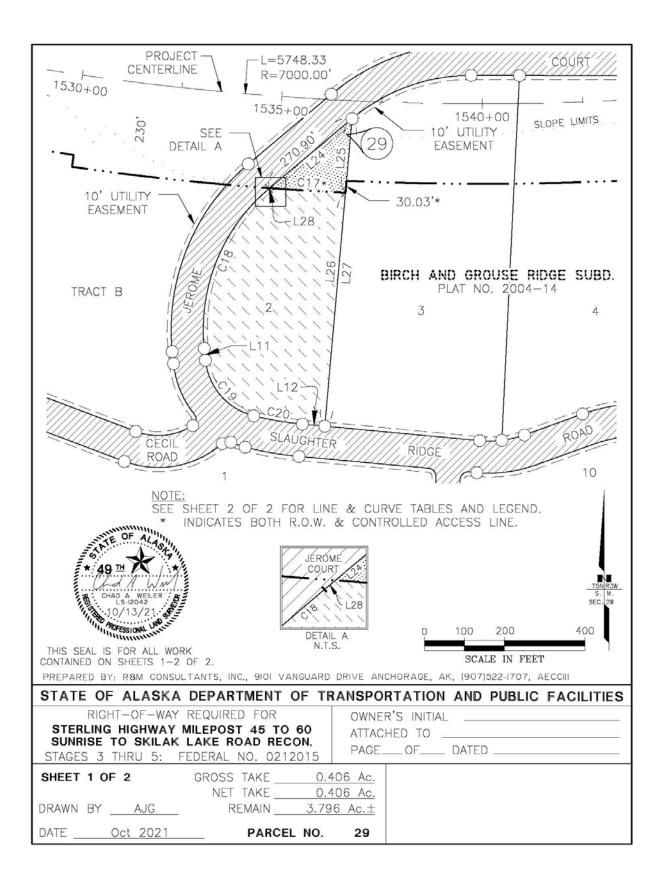


			LINE	TABLE		
		LIN	E # LENGTH	DIRECTION		
		L1	3 120.03'	S 89°53'40" [=	
			CURVE	TABLE		
CURVE #	LENGTH	RADIUS	DELTA	CHORD LENGTH	CHORD DIRECTION	TANGEN
C21	322.65'	460.06'	040°11'01"	316.08'	S 70°01'45" W	168.28
C22	55.04'	260.00'	012°07'41"	54.93'	N 89°02'34" E	27.62'
C57	417.91'	7200.00'	003°19'32"	417.85'	S 88°58'41" E	209.01
		GEND:				
		Gend:	MISC. PROF	PERTY CORNEL	٦	
		~			RIGHT OF WAY I	LINE
		~	CONTROLLE		RIGHT OF WAY I	LINE
		~	CONTROLLE EXISTING R	D ACCESS &	RIGHT OF WAY I	LINE
		~	CONTROLLE EXISTING R	D ACCESS & IGHT-OF-WAY WAY REQUIRE	RIGHT OF WAY I	LINE

GENERAL NOTE: THIS PLAT IS USED FOR THE ESTABLISHMENT OF THE RIGHT OF WAY BOUNDARY ONLY, AND SHOULD NOT BE USED AS A BASIS FOR ESTABLISHING ADJOINING PROPERTY LINES AND CORNERS.

PREPARED BY: R8M CONSULTANTS, INC., 9101 VANGUARD DRIVE ANCHORAGE, AK, 1907)522-1707, AECCIII

STATE OF ALASKA DEPART	MENT OF TRA	NSPORTATION	AND PUBLIC	FACILITIES
RIGHT-OF-WAY REQUIRED STERLING HIGHWAY MILEPOST SUNRISE TO SKILAK LAKE RO STAGES 3 THRU 5: FEDERAL N	45 TO 60 AD RECON.	ATTACHED TO	DATED	
SHEET 2 OF 2 GROSS NET DRAWN BY AJG	TAKE 2.32	5 Ac.		
DATEOct 2021	PARCEL NO.	28		



	LINE	TABLE
LINE #	LENGTH	DIRECTION
L11	29.76'	S 05°53'24" E
L12	55.85'	S 84°50'01" E
L24	269.12'	N 49°54'17" E
L25	185.47'	S 05°04'04" W
L26	584.27'	N 05°04'04" E
L27	769.74'	N 05°04'04" E
L28	1.78'	S 49°54'17" W

CURVE TABLE							
CURVE #	LENGTH	RADIUS	DELTA	CHORD LENGTH	CHORD DIRECTION	TANGENT	
C17	189.83'	7230.00'	001°30'16"	189.83'	S 86°33'11" E	94.92'	
C18	357.58'	460.00'	044°32'18"	348.64'	S 16°26'52" W	188.37'	
C19	195.40'	160.00'	069°58'18"	183.48'	S 41°03'22" E	111.97'	
C20	123.23'	760.00'	009°17'26"	123.10'	S 80°16'57" E	61.75'	




0	MISC. PROPERTY CORNER
	CONTROLLED ACCESS & RIGHT OF WAY LINE
	EXISTING RIGHT-OF-WAY
	RIGHT-OF-WAY REQUIRED
	AREA REMAINING


GENERAL NOTE:

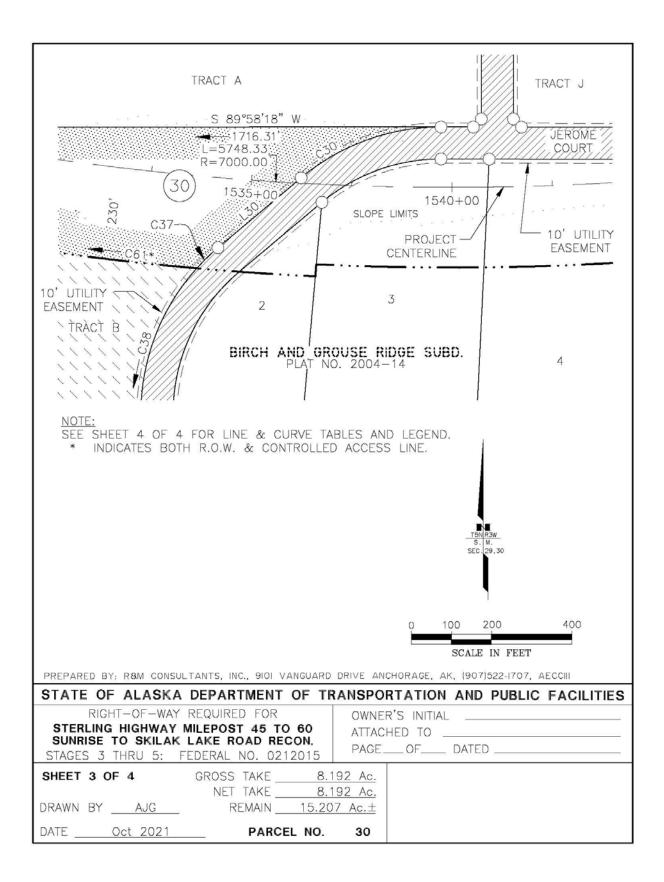
THIS PLAT IS USED FOR THE ESTABLISHMENT OF THE RIGHT OF WAY BOUNDARY ONLY, AND SHOULD NOT BE USED AS A BASIS FOR ESTABLISHING ADJOINING PROPERTY LINES AND CORNERS.

PREPARED BY: R8M CONSULTANTS, INC., 9101 VANGUARD DRIVE ANCHORAGE, AK, 1907)522-1707, AECCIII

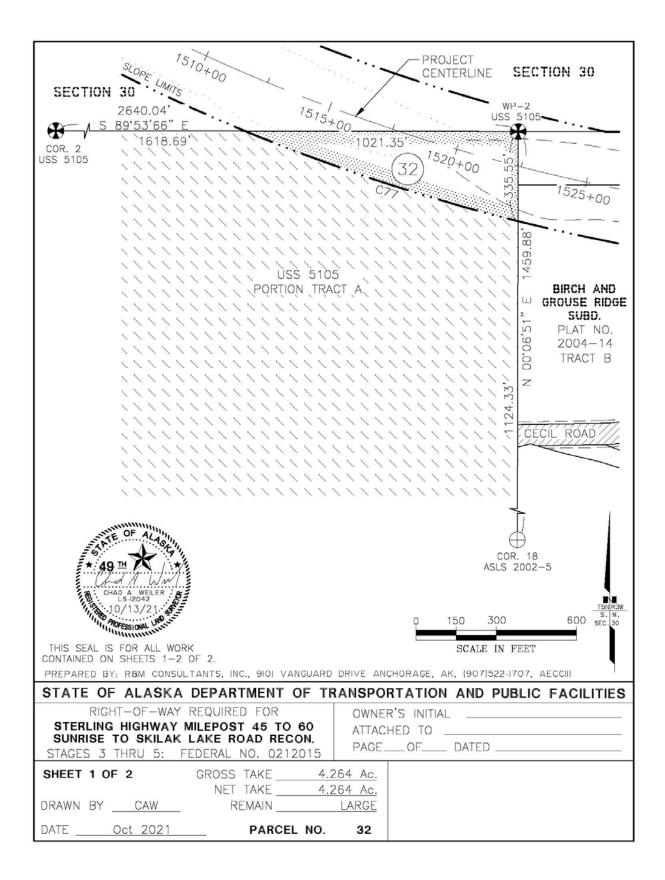
STATE OF ALASKA DEPARTN	MENT OF TRANSP	ORTATION AND	PUBLIC FACILITIES
RIGHT-OF-WAY REQUIRED STERLING HIGHWAY MILEPOST SUNRISE TO SKILAK LAKE ROA STAGES 3 THRU 5: FEDERAL NO	45 TO 60 ATT.	ACHED TO	
SHEET 2 OF 2 GROSS TA NET TA DRAWN BYAJG REM	AKE 0.406 Ac		
DATEOct 2021	PARCEL NO. 29		







				LIN	TABLE		
			L	INE # LENG	TH DIRECT	ION	
				L10 30.0	0' S 08°07'2	24" W	
				L30 270.8	1' N 49°54':	22" E	
				CURVE	TABLE		
	CURVE #	LENGTH	RADIUS	DELTA	CHORD LENG	TH CHORD DIRECTION	I TANGENT
	C30	378.87'	540.00'	040°11'56"	371.14'	S 70°02'46" W	197.61'
	C37	74.13'	540.00'	007*51'55"	74.07'	S 45°58'39" W	37.12'
	C38	451.09'	540.00'	047°51'45"	438.09'	S 18°06'49" W	239.65'
	C60	739.50'	7200.00'	005*53'05"	739.17'	S 78°56'03" E	370.07'
	C61	388.71'	7230.00'	003°04'49"	388.66'	S 83°25'00" E	194.40'
		(<u>Send:</u>	PRIMARY F MISC. PRO CONTROLLE	PROPERTY M	NER & RIGHT OF WAY	LINE
				RIGHT-OF- AREA REM	-WAY REQUI	RED	
STATE STERLI SUNRIS STAGES SHEET 4	OF ALA RIGHT-OF ING HIGH BE TO SH 3 THRU L OF 4	WAY RE WAY MIL CILAK LA 5: FED	EPARTM EQUIRED EPOST 4 AKE ROAL DERAL NO GROSS TA NET TA	ENT OF T	ATTACHE PAGE .192 Ac. .192 Ac.	ORAGE, AK, 1907)522-1 F ATION AND PU S INITIAL ED TO _OF DATED	BLIC FACILITIES
				ARCEL NO.			
DATE		021	_ P	ANCEL NU.	30		



CURVE TABLE							
	CURVE #	LENGTH	RADIUS	DELTA	CHORD LENGTH	CHORD DIRECTION	TANGENT
	C77	1075.99'	7200.00'	008°33'45"	1074.99'	S 71°42'38" E	539.00'
LEGEND: PRIMARY GOVERNMENT MONUMENT PRIMARY PROPERTY MONUMENT CONTROLLED ACCESS & RIGHT OF WAY LINE EXISTING RIGHT-OF-WAY RIGHT-OF-WAY REQUIRED AREA REMAINING							
GENERAL NOTE: THIS PLAT IS USED FOR THE ESTABLISHMENT OF THE RIGHT OF WAY BOUNDARY ONLY, AND SHOULD NOT BE USED AS A BASIS FOR ESTABLISHING ADJOINING PROPERTY LINES AND CORNERS.							
PREPARED BY: R8M CONSULTANTS, INC., 9101 VANGUARD DRIVE ANCHORAGE, AK, (907)522-1707, AECCIII							
STATE OF ALASKA DEPARTMENT OF TRANSPORTATION AND PUBLIC FACILITIES							
RIGHT-OF-WAY REQUIRED FOR OWNER'S INITIAL STERLING HIGHWAY MILEPOST 45 TO 60 ATTACHED TO SUNRISE TO SKILAK LAKE ROAD RECON. PAGEOF DATED							
			NET TAK	E <u>4.2</u> E <u>4.2</u> N	64 Ac.		
				RCEL NO.			