

Exhibit One. Kenai Peninsula Borough Forest Management Districts

Areas in yellow indicate forested land with White/Lutz Spruce component that is Affected by or susceptible to Spruce Bark Beetle. Forestry units are parcels with gross acreage. The net acreage considered for management activities will be determined through unit inventory and analysis presented through the Forest management sale report.



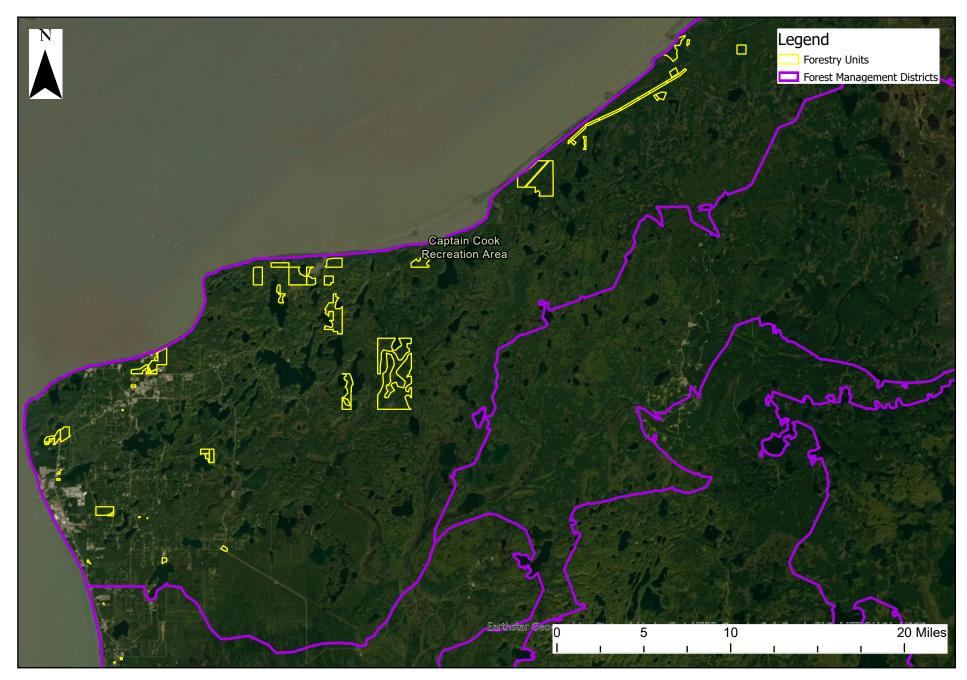


Exhibit A. Kenai Peninsula Borough Forest Management District Nikiski/ Point Possession



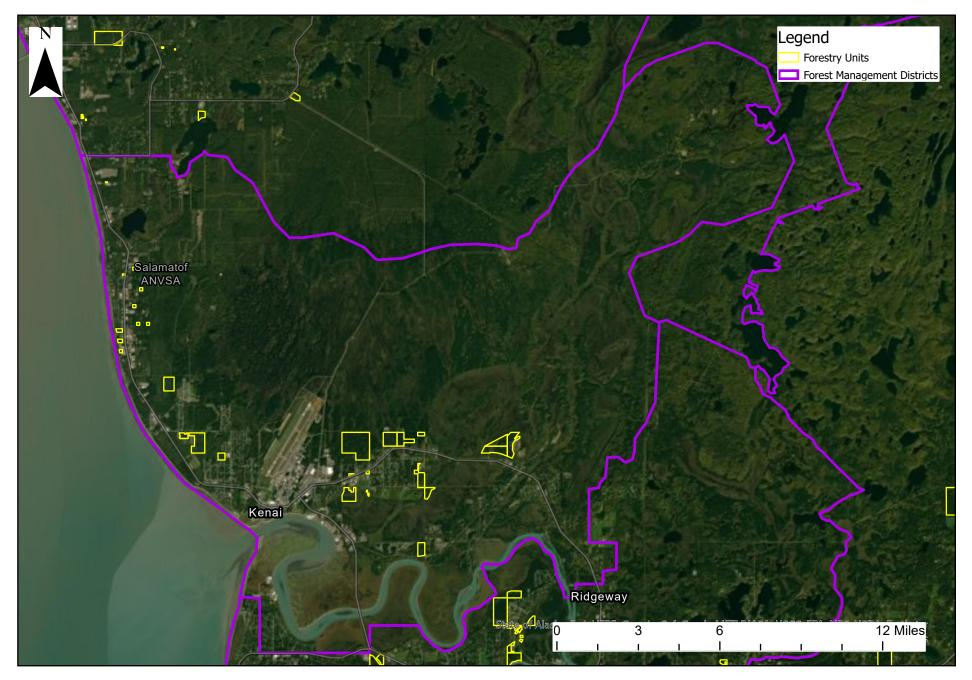


Exhibit B. Kenai Peninsula Borough Forest Management District Kenai



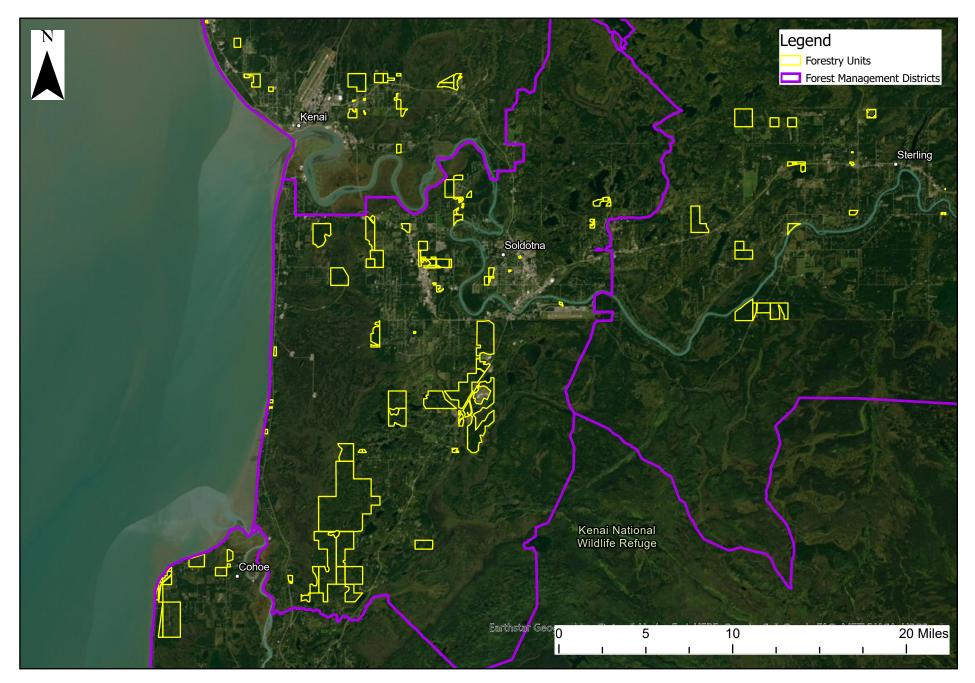


Exhibit C. Kenai Peninsula Borough Forest Management District Soldotna



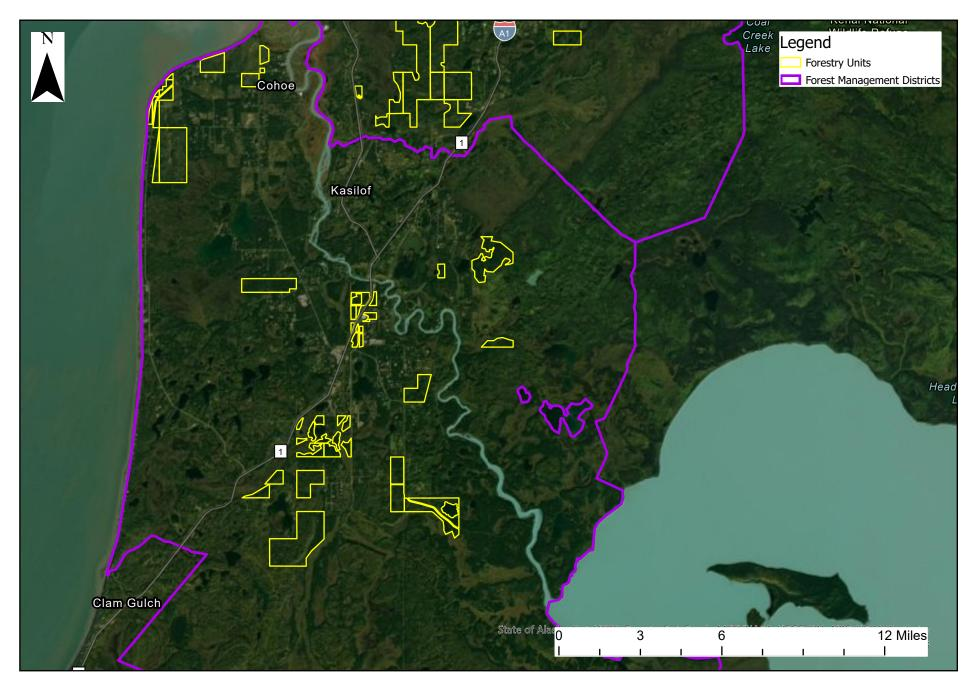


Exhibit D. Kenai Peninsula Borough Forest Management District Kasilof/ Cohoe



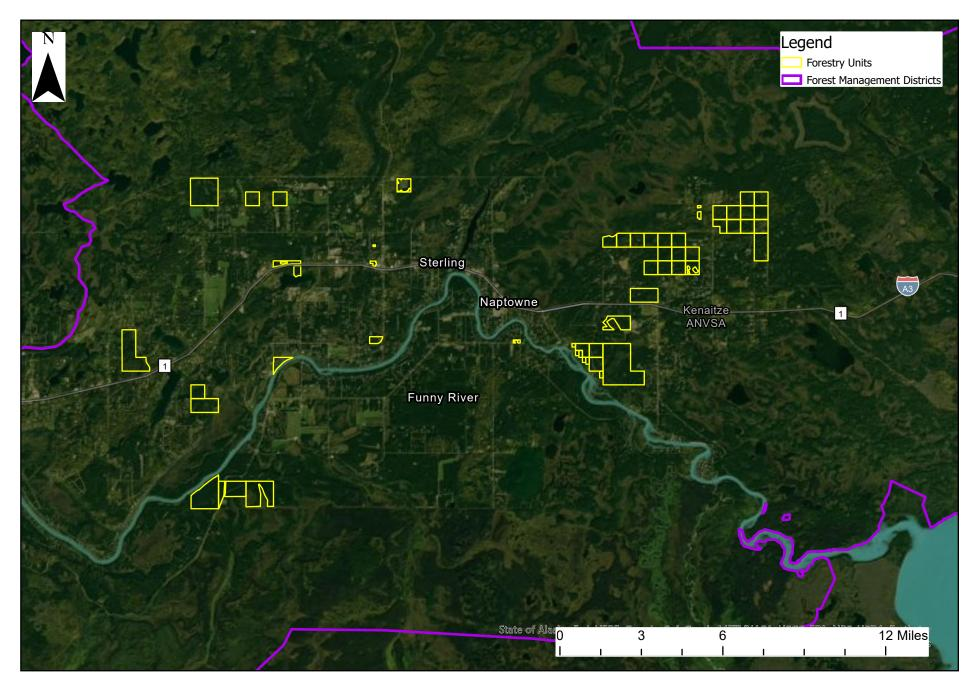


Exhibit E. Kenai Peninsula Borough Forest Management District Sterling/ Funny River



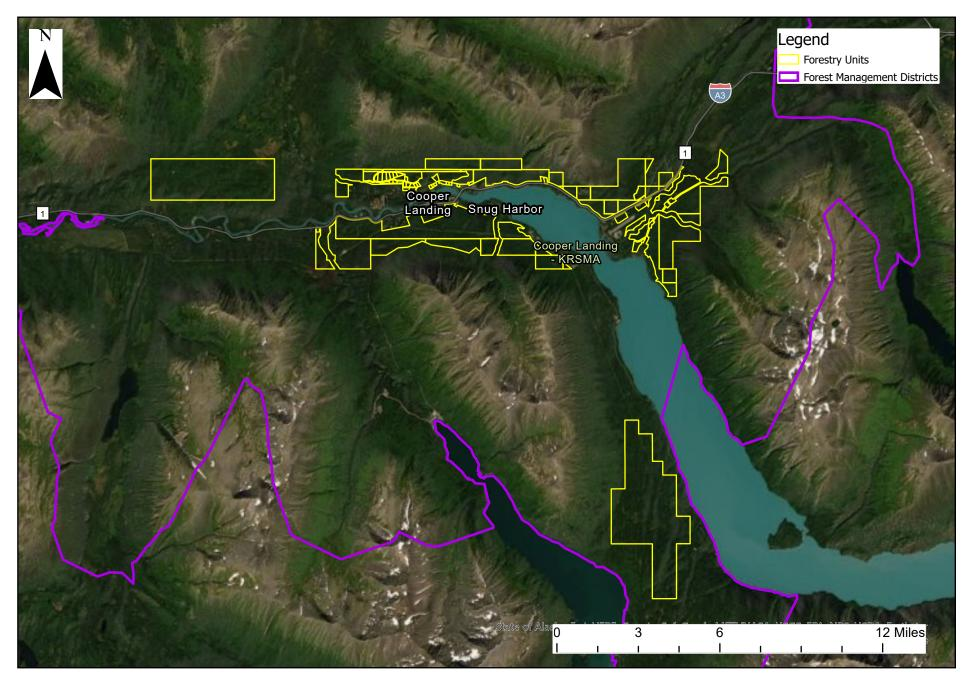


Exhibit E. Kenai Peninsula Borough Forest Management District Sterling/ Funny River

