



The mission of the Flood Service
Area is to provide flood
planning, protection, and
mitigation services, in
coordination with the
appropriate agencies, to
reduce the risk of flood
damage to private and public
property, through addressing
issues that best reflect a fair use
of the tax-levy for watershedwide benefit.

Seward Hwy, Airport & City of Seward Salmon Creek & Resurrection River 2012

PLANNING

Multijurisdictional Hazard Mitigation Plan

Table 4-3 Hazard Identification Matrix

Table 4-3 Hazard Identification Matrix									
Hazard	Probability	Magnitude / Severity							
Erosion	3 - Likely Event is probable within the next three years. History of events is greater than 20 percent but less than or equal to 33 percent likely per year.	2 - Limited Complete shutdown of critical facilities for more than one week. More than 10 percent of property is severely damaged.							
	4 – Highly Likely	2 – Limited							
	Event has up to 1 in 1-year chance of occurring (1/1 = 100 percent).	Complete shutdown of critical facilities for more than one week.							
Flood	History of events is greater than 33 percent likely per year.	More than 10 percent of property is severely damaged.							
	[Future climate change influenced weather patterns could potentially increase the 100-year flood recurrence probability to a more frequent 50-year event equivalent by the year 2050.]								
	3 – Likely	3 - Critical							
Ground Failure (Avalanche,	Event has up to 1 in 3 years chance of occurring (1/3=33 percent).	Injuries and/or illnesses result in permanent disability.							
Landslide/ Debris Flow)	History of events is greater than 20 percent but less than or equal to 33 percent likely per year.	Complete shutdown of critical facilities for at least two weeks.							
	4 - Highly Likely	4 - Catastrophic							
Tsunami & Seiche Coastal Storm Surge	As it is not possible to predict when a tsunami will occur, an event is forecast to be highly likely to occur, though the recurrence interval is unknown.	Multiple injuries and/or deaths. Complete shutdown of facilities for 30 or more days.							
		More than 50 percent of property is severely damaged.							

PLANNING

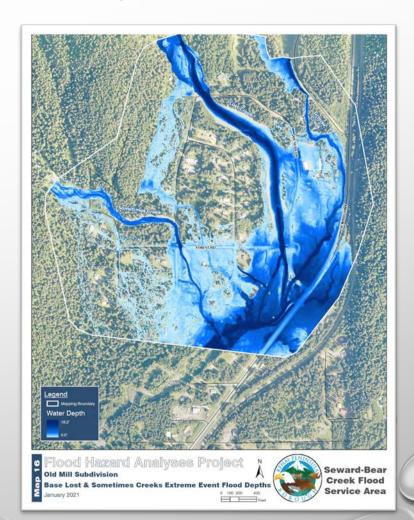
Annual Project Prioritization

Priority	Project Description	Responsible	Time	Potential	Benefit-Cost	Estimated
Rank		Entity	frame	Funding	Feasibility	Project Costs
1	Japanese Creek Long-term Mitigation Contract Water Resource Engineer Hazard Analysis, Sediment Change, Updated Maps Dieckgraeff Road design plans Alluvial fan drainage improvements Sediment Management Catch Basin & Plan Acquisition/ Easement of DNR Parcel 14424003 Acquisition/ Easement of UA parcel(s) 14403078 - 14403079 Seek funding for Construction - State Capital Project request	KPB SBCFSA City	1-2 years	KPB/SBCFS A/City Partnership Funding, Disaster Recovery	Technically feasible	Local Funds \$242,000
2	Box Canyon Creek Project Planning (for Future Armoring of Water Diversion Structure) USACE Section 205 Federal Interest Determination USDA Small Land Track Conveyance/ Easement CIRI Easement/ Partnership Agreement	KPB SBCFSA USDA CIRI	1-2 years	USACE Section 205, KPB & CIRI Co-sponsors or easement	BC undetermined (Costs higher than typical HMGP grant)	Minimal for Project Planning; Construction Undetermined
3	 Sediment Management & Maintenance Program Kwechak Creek – pilot project 2021 \$46,000, 10,000 cy Sawmill Creek – pilot project 2020-21 \$89,000, 12,000 cy Salmon Creek – pilot project Spring 2022 \$23,000, 8,500 cy Lost Creek – benchmarks installed Box Canyon Creek – ground control points installed Japanese Creek – short-term mitigation until plan completed Continued surveys – hydrologic/ meteorological data collection Site planning: Salmon Creek SC15 (new lidar collection 2022) Salmon Creek KC4 revetment site Japanese Creek Lost Creek SC6 upstream Seward Hwy/ Railroad Spruce Creek 	SBCFSA ADOT&PF KPB City AKRR Private Owners	1 year, ongoing	SBCFSA Contract Services, Partnership Funding	Technically & economically feasible	Surveys \$6-8,000 per site Maintenance \$25-90,000 per site

PROTECTION

Hazard Identification & Mapping Updates

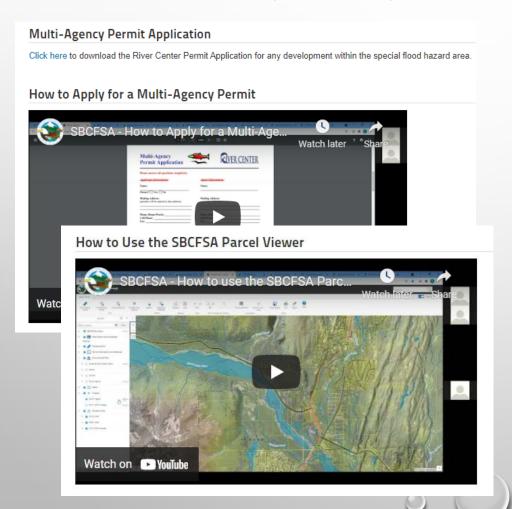
- 2020-21 Seward Mapped Flood Data Area
 - Maps updated for three neighborhoods
 - Floodplain 21.06 code revisions
- 2022-23 LiDAR Acquisition & Processing
 - Partnership with FEMA & U.S. Geological Surveys
 - Service Area and Alpine Reaches
 - Landslide/ Erosion Analyses
 - Flood Hazard Updates
- Updated Tsunami Inundation Map
 - Alaska Earthquake Center, UAF
 Geophysical Institute & State of Alaska
 Dept. of Natural Resources, Division of
 Geological & Geophysical Surveys




PROTECTION

Permit Application Assistance & Project Review

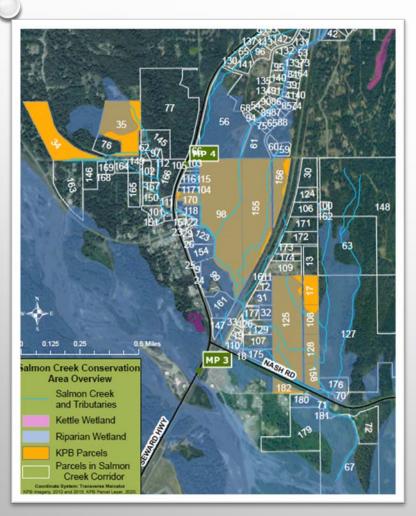
https://www.kpb.us/service-areas/sbcfsa





PROTECTION

Strategic Property Agreements, Easements & Acquisitions



- Salmon Creek Conservation Area
 - Education & Outreach
 - Protection of Floodplains/Wetlands
 - Acquisition & Restoration
- Box Canyon Creek Site Control
 - Cook Inlet Region, Inc. (CIRI)
 - Co-sponsor or Easement
 - U.S. Dept. of Agriculture Forest Service
 - Small Land Tract Conveyance
- Sediment Management Sites
 - Acquisition & Property Owner Agreements

SHORT TERM MITIGATION

Sediment Management

- Maintenance Program
 - Established Ground Control at Five Project Sites
 - Channel & Embankment Design Plans
 - Pilot Projects Completed
 - Future Site Planning



Kwechak Creek Maintenance Project Oct. 2021

LONG TERM MITIGATION

Funding Requests & Partnerships

- State Capital Improvement Project Requests
 - Japanese Creek Improvements & Dieckgraeff Road Modifications
 - Kwechak Creek Armoring & Bruno Road Drainage Improvements
- Grant Applications
 - Nash Road Culverts Optimization
 - Second Avenue Culvert Optimization
 - U.S. Fish & Wildlife Service, City of Seward & Trout Unlimited



Japanese Creek overwhelms Dieckgraeff Road culvert Oct. 2018

IMPLEMENTATION



https://www.youtube.com/watch?v=hsNC0jTUwSA&authuser=0