E. NEW BUSINESS

6. CLUP; Materials Extraction; PC RES 2023-08 Legal Description: T03S R14W SEC4 Seward Meridian HM 2006036, Hoffman Acres Lowell Field Phase 1, Lots 1, 2, 3, 4 Applicant: Richard Gregoire / Landowner: Jerold Vantrease Happy Valley Area

Conditional Land Use Permit for a Material Site

STAFF REPORT

PC MEETING: April 10, 2023

Applicant: Richard Gregoire

Landowner: Jerold Vantrease

Parcel Number: 159-360-09, 10, 11, 12

Legal Description: T 3S R 14W SEC 4 SEWARD MERIDIAN HM 2006036 HOFFMAN ACRES

LOWELL FIELD PHASE 1 LOT 1, 2, 3, 4

Location: Mile 1.4 of Tim Ave, Ninilchik, Alaska 99639

BACKGROUND INFORMATION: The applicant wishes to obtain a Conditional Land Use Permit for material extraction and processing on a portion of the parcels listed above.

The submitted application and site plan indicates that 4 contiguous parcels be combined under one permit. The ingress and egress of the parcels will utilize Tim Ave a Kenai Peninsula Borough Road. The material haul route will then travel East on Tim Ave. to the Sterling Highway a State Maintained facility.

The site plan and application proposes the following buffers:

North: 6-foot-high earthen berm South: 6-foot-high earthen berm East: 6-foot-high earthen berm West: 6-foot-high earthen berm

Note: The applicant proposes to excavate the material under the earthen berm in 100-foot

sections prior to its construction.

The subject property is bordered on the North side by the 66-foot-wide Tim Ave. On the East side of the property is the 120-foot undeveloped right of way for Jacob Samuel St. To the South is a large undeveloped lot that is privately owned. On the Westside of the property is the 150-foot-wide airstrip owned by Hoffman Acres Homeowners association Inc.

The site plan completed by McLane Consulting Inc., claims ground water is approximately 16 feet below the existing surface based on 9 test holes. The application states that the proposed depth of material excavation will equal 14-feet. Plan notes state that there are no wet lands or surface waters within the property boundaries. A Northern Central area will be maintained as a processing, staging and stockpile area. This processing area is at least 300-feet from the North, East and South property lines. The applicant requests a waiver from the 300-foot processing distance on the West side of the property due to the approximately 150-foot-wide adjacent airstrip. The applicant also requests a buffer waiver to remove the required buffers from between Lots 1, 2, 3, and 4. Native vegetation will provide surface water protection by way of phytoremediation, according to the McLane report. The site plan also indicates 1 well located within 300-feet from the proposed use area.

The application indicates that a permit modification to enter the water table will be submitted in the future. Accompanying notes state groundwater monitoring wells will be installed and a ground water study will be completed as weather permits.

Plan notes state that final reclamation will include a float plane basin with appurtenances. Grading and recontouring will incorporate strippings, overburden, and topsoil to a condition that allows for the reestablishment of natural vegetation. Slopes steeper than 2:1 will be seeded. The application also states that 2-5 acres will be reclaimed each year and reclamation will be completed annually before the growing seasons ends.

The applicant estimates a life span of 15 years for the site and an annual quantity will be about 40,000 cubic yards. This amount of material will make the site eligible for a Small Operation Exemption pursuant to AS 27.19.050 and therefore bonding will not be required.

PUBLIC NOTICE: Public notice of the application was mailed on March 22, 2023 to the 123 landowners or leaseholders of the parcels within 1/2 mile of the subject parcel. Public notice was also sent to the postmaster covering the Happy Valley area and requested that the notice be placed in the nearest Post Office.

KPB AGENCY REVIEW: Application information was provided to pertinent KPB staff and other agencies on March 6, 2023.

ATTACHMENTS

- Conditional Land Use Permit application and associated documents
- Aerial map
- Ownership map
- Lidar map

FINDINGS OF FACT

- 1. KPB 21.25 allows for land in the rural district to be used as a sand, gravel or material site once a permit has been obtained from the Kenai Peninsula Borough.
- 2. KPB 21.29 governs material site activity within the rural district of the Kenai Peninsula Borough.
- 3. On March 6, 2023 the applicant, Richard Gregoire, submitted a conditional land use permit application to the Borough Planning Department for KPB Parcel 159-360-09, 10, 11, 12, which is located within the rural district.
- 4. KPB 21.29 provides that a conditional land use permit is required for material extraction that disturbs more than 2.5 cumulative acres or processes material.
- 5. The proposed cumulative disturbed area within the parcel is approximately 52 acres.
- 6. To meet material site standard 21.29.040(A)(1), the proposed activity must protect against lowering of water sources serving other properties by complying with required permit conditions KPB 21.29.050(A)(4), Water Source Separation; KPB 21.29.050(A)(5), Excavation in The Water Table; KPB 21.29.050(A)(6), Waterbodies.
- 7. The application indicates that the seasonal high-water table is 16-feet below the surface.
- 8. The applicant's intended depth of excavation will be 14-feet below the surface.
- 9. If water is encountered the applicant is required to maintain a 2-foot vertical separation from the seasonal high-water table.
- 10. The applicant is required not to dewater either by pumping, ditching or some other form of drainage.
- 11. The site plan indicates that there are no wells located within 100 feet of the proposed excavation and 1 well located within 300 feet.
- 12. The application states that work is not anticipated to be completed in the water table at this time.

- 13. The site plan states that there are no wetlands or surface waters within the proposed excavation area
- 14. To meet material site standard 21.29.040(A)(2), the proposed activity must be conducted in a manner to protect against physical damage to adjacent properties by complying with the required permit conditions of KPB 21.29.050 (A)(1), Parcel Boundaries; KPB 21.29.050(A)(2), Buffer Zone; KPB 21.29.050(A)(7), Fuel Storage.
- 15. The site plan indicates the property boundary was flagged at visible intervals.
- 16. The site plan and application propose the following buffers:

These buffers shall not overlap an easement.

- 17. The applicant is required to store fuel containers larger than 50 gallons in impermeable berms and basins capable of retaining 110 percent of storage capacity. Fuel storage containers 50 gallons or smaller shall not be placed directly on the ground, but shall be stored on a stable impermeable surface.
- 18. To meet material site standard 21.29.040(A)(3), the proposed activity must be conducted in a manner which minimizes the off-site movement of dust by complying with required permit condition KPB 21.29.050(10). Dust Control.
- 19. The applicant is required to provide dust control by the use of water and calcium chloride.
- 20. The site plan indicates that an access will be constructed onto Tim Ave. and the haul route will then then travel East to the Sterling Highway.
- 21. To meet material site standard 21.29.040(A)(4), the proposed activity must be conducted in a manner which minimizes noise disturbance to other properties by complying with required permit conditions KPB 21.29.050(2), Buffer Zone; KPB 21.29.050(3), Processing; and KPB 21.29.050(11), Hours of Operation.
- 22. The site plan and application propose the following buffers:

North: 6-foot-high earthen berm.
South: 6-foot-high earthen berm.
East: 6-foot-high earthen berm.
West: 6-foot-high earthen berm.

- 23. The applicant indicates that material processing will take place on the property. Any equipment used for conditioning or processing materials will be operated at least 300 feet from the North, East and South parcel boundaries. The applicant requests a waiver to the 300-foot processing distance on the West side of the property. Any equipment used for crushing rock or other materials will not be operated between 10:00 p.m. and 6:00 a.m., to minimize noise disturbance to other properties.
- 24. To meet material site standard 21.29.040(A)(5), the proposed activity must be conducted in a manner which minimizes visual impacts by complying with the permit condition KPB 21.29.050(2), Buffer Zone.

25. The site plan and application propose the following buffers:

North: 6-foot-high earthen berm.
South: 6-foot-high earthen berm.
East: 6-foot-high earthen berm.
West: 6-foot-high earthen berm.

These buffers shall not overlap an easement.

- 26. To meet material site standard 21.29.040(A)(6), the proposed activity must be conducted in a manner which provides for alternate post-mining land uses by complying with the permit condition KPB 21.29.050(12).
- 27. The applicant has submitted a reclamation plan consistent with KPB 21.29.050(12)(a).
- 28. The bonding requirement of KPB 21.29.050(12)(b) will not apply to this material site if extraction in any one year does not exceed 50,000 cubic yards of material.
- 29. A public hearing of the Planning Commission was held on April 10, 2023 and notice of the meeting was published, posted, and mailed in accordance with KPB 21.25.060 and KPB 21.11.

STAFF RECOMMENDATION

In reviewing the application staff has determined that the six standards contained in KPB 21.29.040 will be met and recommends that the Planning Commission approve the conditional land use permit with listed conditions, and adopt the findings of fact subject to the following:

- 1. Filing of the PC Resolution in the appropriate recording district after the deadline to appeal the Planning Commission's approval has expired (15 days from the date of the notice of decision) unless there are no parties with appeal rights.
- 2. The Planning Department is responsible for filing the Planning Commission resolution.
- 3. The applicant will provide the recording fee for the resolution to the Planning Department.
- 4. Driveway, roadway and entry permits must be acquired from either the state or borough as appropriate prior to the issuance of the material site permit.

PERMIT CONDITIONS

- 1. The permittee shall cause the boundaries of the subject parcel to be staked at sequentially visible intervals where parcel boundaries are within 300 feet of the excavation perimeter.
- 2. The permittee shall maintain the following buffers around the excavation perimeter or parcel boundaries as shown in the approved site plan:

North: 6-foot-high earthen berm.
South: 6-foot-high earthen berm.
East: 6-foot-high earthen berm.
West: 6-foot-high earthen berm.

- 3. The permittee shall not allow buffers to cause surface water diversion which negatively impacts adjacent properties or water bodies.
- 4. The permittee shall operate all equipment which conditions or processes material at least 300 feet from the North, East and South parcel boundaries. The applicant requests a waiver to the 300-foot processing distance on the West side of the property
- 5. The permittee shall not extract material within 100 horizontal feet of any water source existing prior to issuance of this permit.
- 6. The permittee shall maintain a 2-foot vertical separation from the seasonal high-water table.
- 7. The permittee shall not dewater either by pumping, ditching or any other form of draining unless an exemption is granted by the planning commission.

- 8. The permittee shall maintain an undisturbed buffer, and no earth material extraction activities shall take place within 100 linear feet from a lake, river, stream, or other water body, including riparian wetlands and mapped floodplains.
- 9. The permittee shall ensure that fuel storage containers larger than 50 gallons shall be contained in impermeable berms and basins capable of retaining 110 percent of storage capacity to minimize the potential for uncontained spills or leaks. Fuel storage containers 50 gallons or smaller shall not be placed directly on the ground, but shall be stored on a stable impermeable surface.
- 10. The permittee shall conduct operations in a manner so as not to damage borough roads as required by KPB 14.40.175, and will be subject to the remedies set forth in KPB 14.40 for violation of this condition.
- 11. The permittee shall notify the planning department of any further subdivision or return to acreage of this parcel. The planning director may issue a written exemption from the permit amendment requirement if it is determined that the subdivision is consistent with the use of the parcel as a material site and all original permit conditions can be met.
- 12. The permittee shall provide dust suppression on haul roads within the boundaries of the material site by application of water or calcium chloride.
- 13. The permittee shall not operate rock crushing equipment between the hours of 10:00 pm and 06:00 am.
- 14. The permittee shall reclaim the site as described in the reclamation plan for this parcel and approved by the planning commission.
- 15. The permittee is responsible for complying with all other federal, state and local laws applicable to the material site operation, and abiding by related permits. These laws and permits include, but are not limited to, the borough's flood plain, coastal zone, and habitat protection regulations, those state laws applicable to material sites individually, reclamation, storm water pollution and other applicable Environmental Protection Agency (EPA) regulations, clean water act and any other U.S. Army Corp of Engineer permits, any EPA air quality regulations, EPA and ADEC water quality regulations, EPA hazardous material regulations, U.S. Dept. of Labor Mine Safety and Health Administration (MSHA) regulations (including but not limited to noise and safety standards), and Federal Bureau of Alcohol, Tobacco and Firearm regulations regarding using and storing explosives.
- 16. The permittee shall post notice of intent on parcel corners or access, whichever is more visible if the permittee does not intend to begin operations for at least 12 months after being granted a conditional land use permit. Sign dimensions shall be no more than 15" by 15" and must contain the following information: the phrase "Permitted Material Site" along with the permittee's business name and a contact phone number.
- 17. The permittee shall operate in accordance with the application and site plan as approved by the planning commission. If the permittee revises or intends to revise operations so that they are no longer consistent with the original application, a permit modification is required in accordance with KPB 21.29.090.
- 18. This conditional land use permit is subject to annual review by the planning department to ensure compliance with the conditions of the permit. In addition to the penalties provided by KPB 21.25.090, the planning commission may revoke a permit issued pursuant to this chapter if the permittee fails to comply with the provisions of this chapter or the conditions of the permit. The planning director shall provide at least 30 days written notice to the permittee of a revocation hearing before the planning commission.
- 19. Once effective, this conditional land use permit is valid for five years. A written request for permit extension must be made to the planning department at least 30 days prior to permit expiration, in accordance with KPB 21.29.070.

NOTE: Any party of record may file an appeal of a decision of the Planning Commission in accordance with the requirements of the Kenai Peninsula Borough Code of Ordinances, Chapter 21.20.250. A "party of record" is any party or person aggrieved by the decision where the decision has or could have an adverse effect on value, use, or enjoyment of real property owned by them who appeared before the planning commission with either oral or written presentation. Petition signers are not considered parties of record unless separate oral or written testimony is provided (KPB Code 21.20.210.A.5b1). An appeal must be filed with the Borough Clerk within 15 days of the notice of decision, using the proper forms, and be accompanied by the \$300 filing and records preparation fee. (KPB Code 21.25.100)

END OF STAFF REPORT

KPB 21.29

Conditional Land Use Permit Application For a new or modified Sand, Gravel or Material Site

1.	APPLICANT INFORMATION V New Modification					
	ApplicantRichard Gregoire	Landowner				
	City State Zin Homer, Alaska 99603	Address PO Box 1730				
	City, State, Zip Homer, Alaska 99603	City, State, Zip				
	Telephone 907-235-1588 Cell 907-399-1526	Telephone Cell				
	Email_gregoireconstruction@gmail.com	Email				
II.	PARCEL INFORMATION					
	KPB Tax Parcel ID#_15936009 thru 15936012 Legal Des	T3S R14W Section 4 Seward Meridian				
	Hoffman Acres Lowell Field Phase 1 Lot 1, Lot 2, Lot 3 and					
	If permit is <u>not</u> for entire parcel, describe specific location wit	thin parcel to be meterial site as a "NIA/O ONA/A NITA/A				
	acres", or "5 acres in center of parcel".	min parcel to be material site, e.g.; "N1/2 SW1/4 NE1/4 – 10				
	acres in center of parcer.					
III.	APPLICATION INFORMATION ☑ "Check" boxes below	ow to indicate items included.				
/	\$1,000.00 permit processing fee payable to: Kenai Peninsula	a Borough. (Include Parcel # on check comment line.)				
/	Site Plan, to scale, prepared by a professional surveyor (lice	nsed and registered in Alaska) showing, where applicable:				
	□ parcel boundaries	 location/depth of testholes, and depth to groundwater, 				
	□ location of boundary stakes within 300 ft. of	if encountered				
	excavation area (to be in place at time of application)	, , , , , , , , , , , , , , , , , , , ,				
	proposed buffers, or requested buffer waiver(s)proposed extraction area(s), and acreage to be mined	 location of water bodies on parcel, including riparian wetlands 				
	proposed location of processing area(s)	□ surface water protection measures				
	□ all encumbrances, including easements	□ north arrow and diagram scale				
	□ points of ingress and egress	 preparer's name, date and seal 				
_	 anticipated haul routes 					
_	Site Plan Worksheet (attached)					
	Reclamation Plan (attached) and bond, if required. Bond bonding requirements pursuant to AS 27.19.050	requirement does not apply to material sites exempt from				
		PB 21.29 is requested, a variance application must be				
	attached. (A variance is NOT the same thing as a waiver	.)				
IV.	CERTIFICATION STATEMENT					
	The information contained on this form and attachments are permission for borough staff to enter onto the property for the	true and complete to the best of my knowledge. I grant e purpose of accessing the perhit application.				
_	o dalan					
7	Applicant 3/3/2023	53/03/202				
,	Applicant Date /	Landowner (required if not applicant) Date				

Site Plan Worksheet for Conditional Land Use Permit Application

Use additional space provided on next page, if necessary. Indicate item # next to comments.

	Applicant Gregoire Owner Vantrease
	KPB Tax Parcel ID #15936009 thru 15936012 Parcel Acreage
3.	Cumulative acres to be disturbed (excavation plus stockpiles, berms, etc.) 50.6 acres Material to be mined (check all that apply): gravel sand peat other(list) Equipment to be used (check all that apply): excavation processing other Proposed buffers as required by KPB 21.29.050.A.2 (check all types and directions that apply) 50 ft. of natural or improved vegetation NSSEW minimum 6 ft. earthen berm minimum 6 ft. fence other NSSEW NSSEW Other NSSEW Other NSSEW Other Other Other NSSEW Other NSSEW Other Other Other Other Other Other Other Other NSSEW Other Other
5. 6. 7. 8.	Proposed depth of excavation: 14ft. Depth to groundwater: 16ft. How was groundwater depth determined? Testholes at time of platting A permit modification to enter the water table will be requested in the future: X YesNo Approx. annual quantity of material, including overburden, to be mined: +/- 40,000 cubic yards ls parcel intended for subdivision?Yes X No
10.	Expected life span of site? 15 years
11.	If site is to be developed in phases, describe: the excavation acreage, anticipated life span, and reclamation date <u>for each phase</u> : (use additional space on page 4 if necessary) Phase I consists of the northern 25 acres to be excavated and reclaimed over approximately 5 years. Phase I is the southern 25 acres to be excavated and reclaimed after. Development of both phases will begin at the northerly limits and proceed south.
12.	Voluntary permit conditions proposed (additional buffers, dust control, limited hours of operation, etc.)
Α.	
В.	
C. _.	

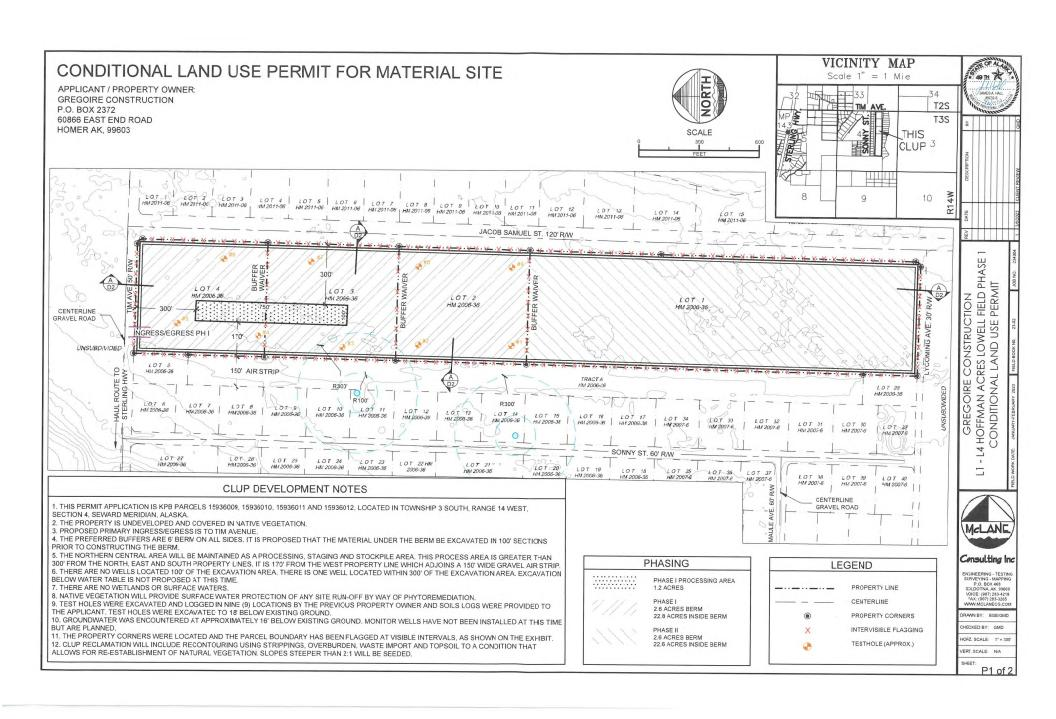
Material Site Reclamation Plan for Conditional Land Use Permit Application


1.	 All disturbed land shall be reclaimed upon exhausting the material on-site, so as to leave the land in a stable condition. 				
2.	All revegetation shall be done with a "non-invasive" plant species.				
3.	Total acreage to be reclaimed each year: 2-5 acres				
4.	1. List equipment (type and quantity) to be used in reclamation:				
	Excavator, loader, dozer, hydroseeder				
5. Describe time schedule of reclamation measures:					
	Reclamation will be completed on an annual basis prior to fall freeze-up. Areas to be seeded will be seeded prior				
to August 15th annually.					
6.	The following measures must be considered in preparing and implementing t he reclamation plan, although not all will be applicable to every plan — """ """ "" "" "" "" "" "" "" "" "" ""				
	Exploration trenches or pits will be backfilled. Brush piles and unwanted vegetation shall be removed from the site, buried or burned. Topsoil and other organics will be spread on the backfilled surface to inhibit erosion and promote natural revegetation.				
	Peat and topsoil mine operations shall ensure a minimum of two inches of suitable growing medium is left or replaced on the site upon completion of the reclamation activity (unless otherwise authorized).				
	Ponding will be used as a reclamation method. (Requires approval by the planning commission.)				

ADDITIONAL APPLICATION COMMENTS

(Please indicate the page and item # for which you are making additional comments.)

Site access is from KPB maintained gravel road, Tim Avenue to Sterling Highway.
The proposed CLUP is comprised of 4 adjacent parcels. Buffer waivers are requested for the interior lot lines of the site.
Proposed buffers are 6' berms on all site boundaries. It is proposed that marketable material be extracted from under the
berm area prior to construction of the berm. This will be conducted in sections not to exceed 100' length.
Due to the width of the property, a processing setback waiver is being requested for the west property line that abuts
a gravel airstrip which is part of a recognized airpark. The processing area will be maintained for the life of the CLUP.
The Applicant plans to install monitoring wells when weather permits and begin a groundwater study. If the hydrology
allows, an MCLUP will be submitted to mine below groundwater. The ultimate reclamation of the material site would be
development of a float plane basin with appurtenances. This development plan aligns with the subdivision devlopment
as it is immediately east of a platted air strip.





KENAI PENINSULA BOROUGH PLANNING COMMISSION RESOLUTION 2023-08 HOMER RECORDING DISTRICT

A resolution granting approval of a conditional land use permit to operate a sand, gravel, or material site for a parcel T 3S R 14W SEC 4 SEWARD MERIDIAN HM 2006036 HOFFMAN ACRES LOWELL FIELD PHASE 1 LOT 1, 2, 3, 4, Homer Recording District., Third Judicial District, State of Alaska.

- **WHEREAS,** KPB 21.25 allows for land in the rural district to be used as a sand, gravel or material site once a permit has been obtained from the Kenai Peninsula Borough; and
- **WHEREAS**, KPB 21.29 provides that a conditional land use permit is required for material extraction which disturbs more than 2.5 cumulative acres; and
- WHEREAS, on March 6, 2023 the applicant, Richard Gregoire, submitted to the Borough Planning Department a conditional land use permit application for a portion of KPB Parcels 159-360-09, 10, 11, 12, which is located within the rural district; and
- WHEREAS, public notice of the application was mailed on or before March 22, 2023 to the 123 landowners or leaseholders within ½ mile of the subject parcel pursuant to KPB 21.25.060; and
- **WHEREAS,** public notice was sent to the postmaster in the Happy Valley area requesting that it be posted at the local Post Office; and
- **WHEREAS**, public notice of the application was published in the March 30, 2023 and April 6, 2023 issues of the Clarion News; and
- **WHEREAS**, a public hearing was held at the April 10, 2023 meeting of the Kenai Peninsula Borough Planning Commission;

NOW, THEREFORE, BE IT RESOLVED BY THE PLANNING COMMISSION OF THE KENAI PENINSULA BOROUGH:

SECTION 1. That the Planning Commission makes the following findings of fact pursuant to KPB 21.25 and 21.29:

FINDINGS OF FACT

- 1. KPB 21.25 allows for land in the rural district to be used as a sand, gravel or material site once a permit has been obtained from the Kenai Peninsula Borough.
- 2. KPB 21.29 governs material site activity within the rural district of the Kenai Peninsula Borough.
- 3. On March 6, 2023 the applicant, Richard Gregoire, submitted a conditional land use permit application to the Borough Planning Department for KPB Parcel 159-360-09, 10, 11, 12, which is located within the rural district

- 4. KPB 21.29 provides that a conditional land use permit is required for material extraction that disturbs more than 2.5 cumulative acres or processes material.
- 5. The proposed cumulative disturbed area within the parcel is approximately 52 acres.
- 6. To meet material site standard 21.29.040(A)(1), the proposed activity must protect against lowering of water sources serving other properties by complying with required permit conditions KPB 21.29.050(A)(4), Water Source Separation; KPB 21.29.050(A)(5), Excavation in The Water Table; KPB 21.29.050(A)(6), Waterbodies.
- 7. The application indicates that the seasonal high-water table is 16-feet below the surface.
- 8. The applicant's intended depth of excavation will be 14-feet below the surface.
- 9. If water is encountered the applicant is required to maintain a 2-foot vertical separation from the seasonal high-water table.
- 10. The applicant is required not to dewater either by pumping, ditching or some other form of drainage.
- 11. The site plan indicates that there are no wells located within 100 feet of the proposed excavation and 1 well located within 300 feet.
- 12. The application states that work is not anticipated to be completed in the water table at this time.
- 13. The site plan states that there are no wetlands or surface waters within the proposed excavation area.
- 14. To meet material site standard 21.29.040(A)(2), the proposed activity must be conducted in a manner to protect against physical damage to adjacent properties by complying with the required permit conditions of KPB 21.29.050 (A)(1), Parcel Boundaries; KPB 21.29.050(A)(2), Buffer Zone; KPB 21.29.050(A)(7), Fuel Storage.
- 15. The site plan indicates the property boundary was flagged at visible intervals.
- 16. The site plan and application propose the following buffers:

- 17. The applicant is required to store fuel containers larger than 50 gallons in impermeable berms and basins capable of retaining 110 percent of storage capacity. Fuel storage containers 50 gallons or smaller shall not be placed directly on the ground, but shall be stored on a stable impermeable surface.
- 18. To meet material site standard 21.29.040(A)(3), the proposed activity must be conducted in a manner which minimizes the off-site movement of dust by complying with required permit condition KPB 21.29.050(10), Dust Control.
- 19. The applicant is required to provide dust control by the use of water and calcium chloride.
- 20. The site plan indicates that an access will be constructed onto Tim Ave. and the haul route will then then travel East to the Sterling Highway.

- 21. To meet material site standard 21.29.040(A)(4), the proposed activity must be conducted in a manner which minimizes noise disturbance to other properties by complying with required permit conditions KPB 21.29.050(2), Buffer Zone; KPB 21.29.050(3), Processing; and KPB 21.29.050(11), Hours of Operation.
- 22. The site plan and application propose the following buffers:

These buffers shall not overlap an easement.

- 23. The applicant indicates that material processing will take place on the property. Any equipment used for conditioning or processing materials will be operated at least 300 feet from the North, East and South parcel boundaries. The applicant requests a waiver to the 300-foot processing distance on the West side of the property. Any equipment used for crushing rock or other materials will not be operated between 10:00 p.m. and 6:00 a.m., to minimize noise disturbance to other properties.
- 24. To meet material site standard 21.29.040(A)(5), the proposed activity must be conducted in a manner which minimizes visual impacts by complying with the permit condition KPB 21.29.050(2), Buffer Zone.
- 25. The site plan and application propose the following buffers:

North: 6-foot-high earthen berm.
South: 6-foot-high earthen berm.
East: 6-foot-high earthen berm.
West: 6-foot-high earthen berm.

These buffers shall not overlap an easement.

- 26. To meet material site standard 21.29.040(A)(6), the proposed activity must be conducted in a manner which provides for alternate post-mining land uses by complying with the permit condition KPB 21.29.050(12).
- 27. The applicant has submitted a reclamation plan consistent with KPB 21.29.050(12)(a).
- 28. The bonding requirement of KPB 21.29.050(12)(b) will not apply to this material site if extraction in any one year does not exceed 50,000 cubic yards of material.
- 29. A public hearing of the Planning Commission was held on April 10, 2023 and notice of the meeting was published, posted, and mailed in accordance with KPB 21.25.060 and KPB 21.11.
- That based on the above findings, the Planning Commission concludes as a matter of law that the application has met all the requirements of KPB 21.25 and KPB 21.29, and through imposition of the conditions under KPB 21.29.050, the Planning Commission concludes as a matter of law that the application meets the six standards found in KPB 21.29.040:

CONCLUSIONS OF LAW

- 1. Material site standard 21.29.040(A)(1) is met because the seasonal high-water table is at an approximant depth of 16 feet, and the applicant's intended depth of excavation is 14 feet below the existing grade, as set forth in Finding 7 and 8.
- 2. Material site standard 21.29.040(A)(2) is met because the permittee shall maintain a 2:1 slope between the buffer zone and pit floor on all inactive site walls and shall not allow buffers to cause surface water diversion too negatively impact adjacent properties.

- 3. Material site standard 21.29.040(A)(3) is met because the permittee will use water and calcium chloride on the driveways throughout the excavation area to minimize the movement of off-site dust.
- 4. Material site standard 21.29.040(A)(4) is met because site plan indicates the following noise buffers:

Material site standard 21.29.040(A)(4) is also met, because any equipment used for conditioning or processing materials will be operated at least 300 feet from the North, East and South parcel boundaries. The applicant requests a waiver to the 300-foot processing distance on the West side of the property. Any equipment used for crushing rock or other materials will not be operated between 10:00 p.m. and 6:00 a.m., to minimize noise disturbance to other properties

5. Material site standard 21.29.040(A)(5) is met because the site plan indicates the following visual screening buffers:

North: 6-foot-high earthen berm.
South: 6-foot-high earthen berm.
East: 6-foot-high earthen berm.
West: 6-foot-high earthen berm.

6. Material site standard 21.29.040(A)(6) is met because the applicant has submitted a reclamation plan consistent with KPB 21.29.050(12)(a).

SECTION 3. That the land use and operations are described and shall be conducted as follows:

- 1. A portion of KPB Tax Parcel Number 159-360-09, 10, 11, 12. The disturbed area within the parcel is approximately 52 acres;
- Legal Description: T 3S R 14W SEC 4 SEWARD MERIDIAN HM 2006036 HOFFMAN ACRES LOWELL FIELD PHASE 1 LOT 1, 2, 3, 4, Homer Recording District, Third Judicial District, State of Alaska.
- 3. The applicant, Richard Gregoire proposes to:
 - a. Process materials on the subject parcel;
 - b. Reclaim the site to a stable condition upon depletion of material.

PERMIT CONDITIONS

- 1. The permittee shall cause the boundaries of the subject parcel to be staked at sequentially visible intervals where parcel boundaries are within 300 feet of the excavation perimeter.
- 2. The permittee shall maintain the following buffers around the excavation perimeter or parcel boundaries as shown in the approved site plan:

North: 6-foot-high earthen berm.
South: 6-foot-high earthen berm.
East: 6-foot-high earthen berm.
West: 6-foot-high earthen berm.

- 3. The permittee shall not allow buffers to cause surface water diversion which negatively impacts adjacent properties or water bodies.
- 4. The permittee shall operate all equipment which conditions or processes material at least 300 feet from the North, East and South parcel boundaries. The applicant requests a waiver to the 300-foot processing distance on the West side of the property
- 5. The permittee shall not extract material within 100 horizontal feet of any water source existing prior to issuance of this permit.
- 6. The permittee shall maintain a 2-foot vertical separation from the seasonal high-water table.
- 7. The permittee shall not dewater either by pumping, ditching or any other form of draining unless an exemption is granted by the planning commission.

- 8. The permittee shall maintain an undisturbed buffer, and no earth material extraction activities shall take place within 100 linear feet from a lake, river, stream, or other water body, including riparian wetlands and mapped floodplains.
- 9. The permittee shall ensure that fuel storage containers larger than 50 gallons shall be contained in impermeable berms and basins capable of retaining 110 percent of storage capacity to minimize the potential for uncontained spills or leaks. Fuel storage containers 50 gallons or smaller shall not be placed directly on the ground, but shall be stored on a stable impermeable surface.
- 10. The permittee shall conduct operations in a manner so as not to damage borough roads as required by KPB 14.40.175, and will be subject to the remedies set forth in KPB 14.40 for violation of this condition.
- 11. The permittee shall notify the planning department of any further subdivision or return to acreage of this parcel. The planning director may issue a written exemption from the permit amendment requirement if it is determined that the subdivision is consistent with the use of the parcel as a material site and all original permit conditions can be met.
- 12. The permittee shall provide dust suppression on haul roads within the boundaries of the material site by application of water or calcium chloride.
- 13. The permittee shall not operate rock crushing equipment between the hours of 10:00 pm and 06:00 am.
- 14. The permittee shall reclaim the site as described in the reclamation plan for this parcel and approved by the planning commission.
- 15. The permittee is responsible for complying with all other federal, state and local laws applicable to the material site operation, and abiding by related permits. These laws and permits include, but are not limited to, the borough's flood plain, coastal zone, and habitat protection regulations, those state laws applicable to material sites individually, reclamation, storm water pollution and other applicable Environmental Protection Agency (EPA) regulations, clean water act and any other U.S. Army Corp of Engineer permits, any EPA air quality regulations, EPA and ADEC water quality regulations, EPA hazardous material regulations, U.S. Dept. of Labor Mine Safety and Health Administration (MSHA) regulations (including but not limited to noise and safety standards), and Federal Bureau of Alcohol, Tobacco and Firearm regulations regarding using and storing explosives.
- 16. The permittee shall post notice of intent on parcel corners or access, whichever is more visible if the permittee does not intend to begin operations for at least 12 months after being granted a conditional land use permit. Sign dimensions shall be no more than 15" by 15" and must contain the following information: the phrase "Permitted Material Site" along with the permittee's business name and a contact phone number.
- 17. The permittee shall operate in accordance with the application and site plan as approved by the planning commission. If the permittee revises or intends to revise operations so that they are no longer consistent with the original application, a permit modification is required in accordance with KPB 21.29.090.
- 18. This conditional land use permit is subject to annual review by the planning department to ensure compliance with the conditions of the permit. In addition to the penalties provided by KPB 21.25.090, the planning commission may revoke a permit issued pursuant to this chapter if the permittee fails to comply with the provisions of this chapter or the conditions of the permit. The planning director shall provide at least 30 days written notice to the permittee of a revocation hearing before the planning commission.
- 19. Once effective, this conditional land use permit is valid for five years. A written request for permit extension must be made to the planning department at least 30 days prior to permit expiration, in accordance with KPB 21.29.070.

ADOPTED BY TH	E PLANNING	COMMISSION	OF THE	KENAI	PENINSULA	BOROUGH	ON
THIS	DAY	OF		, 202	2.		
			ny Brantley		erson		
ATTEST:		Plani	ning Comm	SSION			
Ann Shirnberg							
Administrative Assist	ant						
PLEASE RETURN							
Kenai Peninsula Boro	•						
Planning Department 144 North Binkley St.							
Soldotna, AK 99669	•						

Aerial Map: 159-360-09, 10, 11, 12

1373HUU/	* The Annual Control		建设的企业等的等于	
A VALUE OF THE PARTY OF THE PAR	15953019	15936035 15936013 15936015 159	15911143 15911144	
15935007 15953004 15953004	5953018 15953021	15936016	15911145	
15935006 15935011 15953011 1595	3017	15936033 15936032 159	15911146 15911147	166
15935005 15935012 15953016 15953002 15953015		15936019	159 <u>11148</u> 159 <u>11148</u> 15911149	
15953001		15936030	15911150 15911151	
15935002 15953013	15953023	15936021 1593 15936029 15936022 15936037	36010 15911152 15911153	
15935001		15936028 15936027	15911154 15911155	
		15936025	COUNTY OF	
	15936075 15	936084 13936044 137.	15911156 36009 <mark>15911157</mark>	15911161
15953024	15936070 15936070 15936064 15 15936063 15	936055 15936042	112533141258	
	15936067 15936061 15936060	15936050 936052 15936036	15911159	



Area Land Use Map: 159-360-09, 10, 11, 12



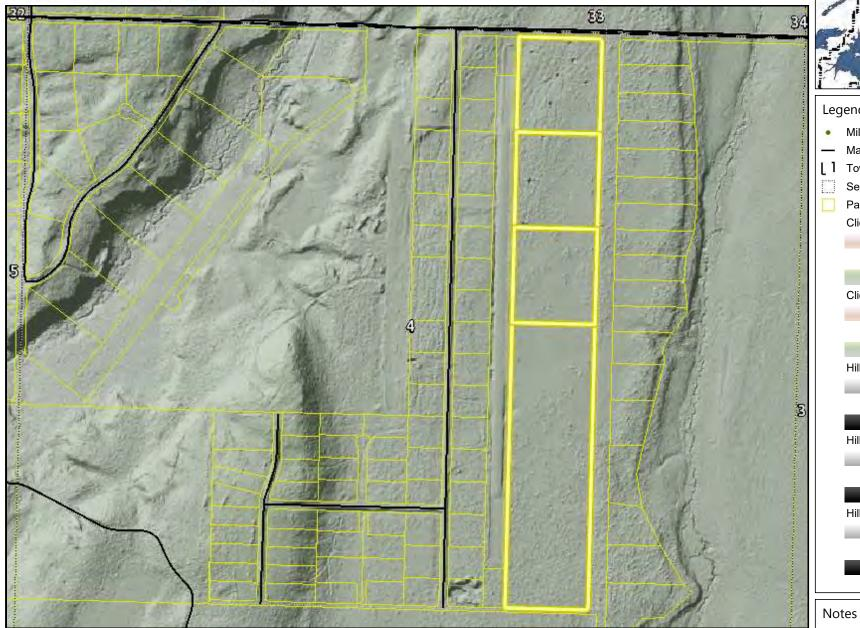
E6-20

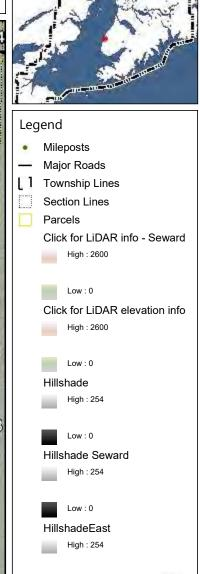
This map is a user generated static output from an Internet mapping site and is for reference only. Data layers that appear on this map may or may not be accurate, current, or otherwise reliable. Do not use for navigation.

DATE PRINTED: 3/27/2023



Lidar Map: 159-360-09, 10, 11, 12





Low: 0

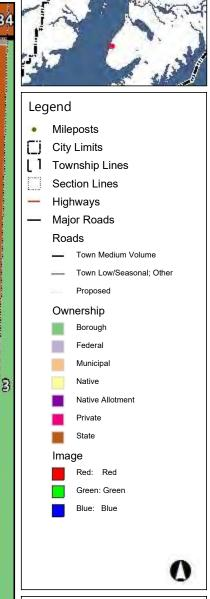
This map is a user generated static output from an Internet mapping site and is for reference only. Data layers that appear on this map may or may not be accurate, current, or otherwise reliable. Do not use for navigation.

DATE PRINTED: 3/27/2023



Ownership Map: 159-360-09, 10, 11, 12





This map is a user generated static output from an Internet mapping site and is for reference only. Data layers that appear on this map may or may not be accurate, current, or otherwise reliable. Do not use for navigation.

DATE PRINTED: 3/27/2023

144 N. Binkley Street, Soldotna, Alaska 99669 • (907) 714-2200 • (907) 714-2378 Fax

Peter Micciche Borough Mayor

Please turn over for map.

«OWNER» «ATTENTION» «ADDRESS» «CITY», «STATE» «ZIP»

Landowner:

KENAI PENINSULA BOROUGH PLANNING COMMISSION

NOTICE OF PUBLIC HEARING

Public notice is hereby given that a conditional land use permit application has been received for materials extraction on parcels in Happy Valley Area. This notice is being sent to landowners located within 2,640 feet of the subject property. All members of the public are invited to comment. The projects under consideration are described as follows:

Applicant: Richard Gregoire

Jerold Vantrease

Parcel Number: 159-360-(09, 10, 11, 12)

Legal Description: T 3S R 14W SEC 4 SEWARD MERIDIAN HM 2006036 HOFFMAN ACRES

LOWELL FIELD PHASE 1 LOT 1, 2, 3, 4

Location: Approximately 1.4 miles down Tim Ave. Ninilchik, Alaska 99639

Proposed Land Use: The applicant wishes to obtain a permit for materials extraction and processing on a portion of the parcels listed above.

KPB Code: Conditional land use permit applications for materials extraction and processing are reviewed in accordance with KPB Code 21.25 and 21.29. Copies of these ordinances are available from the Planning Department or on the KPB website at: https://www.kpb.us

Public Hearing: A hearing will be held by the Kenai Peninsula Borough Planning Commission to consider the application on **Monday April 10**, **2023** commencing at 7:30 p.m., or as soon thereafter as business permits. The meeting will be held only on Zoom, **Meeting ID 907 714 2200**. To attend the Zoom meeting via computer, visit: https://us06web.zoom.us/j/9077142200. To attend by telephone call toll free **1-888-788-0099** or **1-877-853-5247**.

Public Comment: Those wishing to comment may attend the above meeting to give testimony or may submit a written statement addressed to: Planning Commission Chairman, 144 N Binkley St, Soldotna, AK 99669. A statement addressed to the chairman may also be emailed to: rraidmae@kpb.us, or faxed to (907) 262-5992. **Written statements must be provided by 1:00 pm Friday, April 7, 2022.** Persons, who participate in the public hearing, either by written or oral statement, may appeal the Planning Commission's decision within 15 days of the date of notice of the decision.

For additional information about this application, please call the planning department at (907) 714-2200, or 1-800-478-4441 (toll free within the Kenai Peninsula Borough).

Ryan Raidmae

KPB Planner Ph: (907) 714-2462



Kenai Peninsula Borough

Parcels Within 1/2 Mile of Proposed CLUP 3/20/2023 11:49

