E. NEW BUSINESS

10. Street Naming Resolution 2023-05

- a. Renaming Two Alleys in the Bear Creek Area; ESN 202 Proposed Names: Retreat St., Gilmore St. Teddy Bear Trail, Brown Bear Bend
- Renaming a Public Access Easement in the Happy Valley Area; ESN 401 Proposed Names :Honey Pot Lane., Wishbone Way, Turtle Pass, Whispering Way
- c. Renaming a Private Road in the Cohoe Are; ESN 302 Proposed Name: Old Weasel Trail Road

AGENDA ITEM E NEW BUSINESS

3. Naming two unnamed alley ways in Section 12, T01N, R01W; Seward Meridian, Kenai Peninsula Borough, AK; in the Bear Creek Community; ESN 751

STAFF REPORT

PC MEETING: September 11, 2023

Applicant: Kenai Peninsula Borough Staff

Existing right-of-way names: None

Name proposed by petitioner: Retreat St, Gilmore St, Teddy Bear Trail, Brown Bear Bend.

Reason for Change: Access

Background:

Name	unnamed
ESN	751
Community	Bear Creek
YR Named	n/a
Constructed	No
Total Lots	11
Residential	11
Commercial	0
E911 Address	11
Mailing	11
Decision	

Review and Comments:

Notice was sent by regular mail to the all property owners of the affected parcels containing the unnamed ally way's, as listed on the KPB tax roll.

The road name request was emailed to the Kenai Peninsula Borough Road Service Area (RSA), Alaska State DOT and Bear Creek EMS for review.

No comments were received by the writing of this staff report.

Staff Discussion:

A request was made by RSA to name two alleys' in the Bear Creek area. Lincoln Ave's development is restriced on both sides. A creek intersects Wissamickon Dr, and there are encroachment issues on the west side of Lincoln Ave. This limits access to some lots to the alleys. To provide an accurate address for those lots a street name is recommend.

After speaking to multiple owners in the area, they provided proposed names for the alleys. Although Bear is on the prohibited names list, in this context, and in keeping with the area, Teddy Bear Trail could be used for a street name. Retreat would also be an acceptable name, with the suffix of Alley to be more descriptive.

STAFF RECOMMENDATION: Name the unnamed eastern alley **Teddy Bear Trail**, and the unnamed western alley **Retreat Alley**, by adoption of Resolution SN 2023-05.

Connie & Vance Bacon

33295 Wissamickon Dr. Seward, AK 99664 907-362-1642

Kenai Peninsula Borough Planning Department Kenai Peninsula Borough Planning Commission

August 28, 2023

Re: Naming two 20-foot alleys in the Bear Creek area for E911 addresses and access reasons

Per plot SW 08, Section 12, T01N, R01W, Seward Meridian, Kenai Peninsula Borough, AK in the Bear Creek Community ESN 202.

For reference, see enclosed map. West alleyway, and East alleyway & portion of Lincoln Street,

There seems no justification to name the unimproved West alleyway between parcels 65, 66 and parcels 47, 48 that has never been in use.

East alleyway has been an existing and improved alleyway since approximately 1996 giving access to Parcels 67 & 68. In addition, the East alleyway was extended after 2003 to access Parcels 74 & 95.

An alternative proposal would be to name the East Alleyway and rename the dedicated 60-foot-wide portion of Lincoln Street all one name, i.e., Big Bear Bend. By doing so, this will:

- Eliminate confusion regarding any E911 addresses
- Provide a 60-foot-wide Right of Way access to the center of the subdivision (Parcels 66, 75, & 76)

This proposal is a superior alternative to the petitioner's request of naming an undeveloped 20-footwide West alley for future access to the center of the subdivision.

Regards,

Connie & Vance Bacon

Owners of parcels 64, 65, 66



Leavitt, Rhealyn

From:	connie bacon <echo-10@hotmail.com></echo-10@hotmail.com>
Sent:	Tuesday, August 29, 2023 1:56 PM
То:	G_Notify_Addressing
Subject:	<external-sender>Written Testimony - Petition to name two alleys in Bear Creek</external-sender>
Attachments:	E911 address & access.pdf; Big Bear Bend.pdf

CAUTION: This email originated from outside of the KPB system. Please use caution when responding or providing information. Do not click on links or open attachments unless you recognize the sender, know the content is safe and were expecting the communication.

Good afternoon,

See attached written testimony and map for submittal regarding the petition to name two alleys in the Bear Creek area for the public hearing September 11, 2023.

Thank you, Connie & Vance Bacon (907) 362-1642

Sent from Mail for Windows



Planning Department

144 N. Binkley Street, Soldotna, Alaska 99669 • (907) 714-2200 • (907) 714-2378 Fax

Peter Micciche Borough Mayor

KENAI PENINSULA BOROUGH PLANNING COMMISSION NOTICE OF PUBLIC HEARING TO NAME TWO ALLEYS

Public notice is hereby given that a petition was received to name two alleys in the Bear Creek area. Area under consideration is described as follows:

- A. Location: Unnamed alley ways granted per plat SW 08, Section 12, T01N, R01W, Seward Meridian, Kenai Peninsula Borough, AK; in the Bear Creek Community, ESN 202.
 Reason for Renaming: Access.
 Proposed Names: Retreat St, Gilmore St, Teddy Bear Trail, Brown Bear Bend.
- B. Purpose as stated in petition: Access to Lincoln Ave is limited due to terrain on the west, and encroachment issues on the east. In naming the two 20-foot alley way's south of Bear Lake Rd it will give parcels located in the center of the subdivision the ability to get appropriate E911 addresses.
- C. Petitioner(s): Kenai Peninsula Borough

The location of the proposed private road naming is provided on the attached map. Public hearing will be held by the Kenai Peninsula Borough Planning Commission on **Monday, September 11, 2023**, commencing at **7:30 p.m.**, or as soon thereafter as business permits. The meeting is being held in person at the Betty J. Glick Assembly Chambers of the Kenai Peninsula Borough George A. Navarre Administration Building, 144 N. Binkley Street, Soldotna, Alaska and remotely through zoom.

To attend the meeting using Zoom from a computer, visit **https://us06web.zoom.us/j9077142200**. You may also connect to Zoom by telephone, by calling toll free **1-888-788-0099** or **1-877-853-5247**. If calling in you will need the Meeting ID of 907 714 2200. Additional information about connecting to the meeting may be found at <u>https://www.kpb.us/planning-dept/planning-commission</u>.

Anyone wishing to testify may attend the meeting in person or through Zoom. Written testimony may be submitted by email to <u>addressing@kpb.us</u>, or mailed to the attention of Addressing, Kenai Peninsula Borough Planning Department, 144 N. Binkley Street, Soldotna, Alaska 99669. [Written comments may also be sent by Fax to 907-714-2378.] All written comments or documents must be submitted by **1:00 PM**, **Friday, September 8, 2023.** The deadline to submit written comments or documents does not impact the ability to provide verbal testimony at the public hearing.

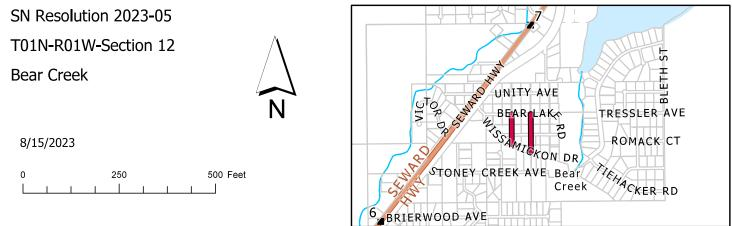
PLEASE NOTE: Upon adoption of a street name change resolution, no reapplication or petition concerning the name of the same street may be filed within one calendar year of the final adoption, except in the case where new evidence or circumstances exist that were not available, present or reasonably ascertainable when the original resolution was adopted (KPB 14.10.050).

Kenai Peninsula Borough Planning Department

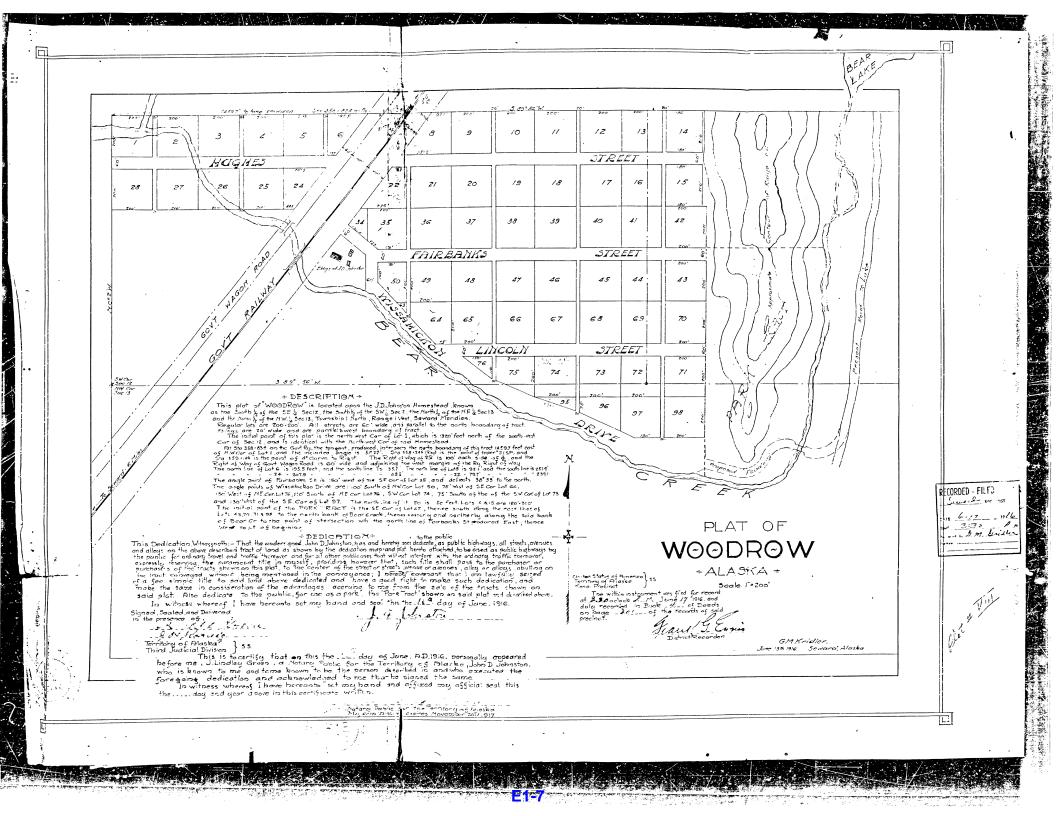


Vicinity Map





The information depicted hereon is for a graphical representation only of best available sources. The Kenai Peninsula Borough assumes no responsibility for any errors on this map.



AGENDA ITEM E NEW BUSINESS

3. Street Name: An unnamed public assess easement; Section 29, T02S, R14W; Seward Meridian, Kenai Peninsula Borough, AK; in the Happy Valley Community; ESN 401

STAFF REPORT

PC MEETING: September 11, 2023

Applicant: Kenai Peninsula Borough

Existing right-of-way names: None

Name proposed by petitioner: Honey Pot Lane, Wishbone Way, Turtle Pass, Whispering Way

Reason for Change: Petition by Kenai Peninsula Borough

Background:

Name	unnamed
ESN	401
Community	Happy Valley
YR Named	n/a
Constructed	Yes
Total Lots	6
Residential	6
Commercial	0
E911 Address	4
Mailing	4
Decision	

Review and Comments:

Notice was sent by regular mail to the property owner of the affected parcels containing the unnamed public access easement, as listed on the KPB tax roll.

The road name request was emailed to the Kenai Peninsula Borough Road Service Area (RSA), Alaska State DOT, and Anchor Point Emergency Services for review.

No comments were received by the writing of this staff report.

Staff Discussion:

Staff was made aware of an incorrect address on the Sterling Highway. After reviewing the area and speaking with the owner, the easement is used to access multiple lots/ structures. Currently three lots use easement for access, two lots have Sterling Highway addresses which do not front the highway. In order to provide an accurate address for these lots a street name is recommended.

Access easements were granted by recorded documents for government lot 10 and 13 in 1981.

One of the affected owners provided a list of proposed names. Whispering Way is not a recommend street name, since Whisper has been used in multiple instances in the road inventory.

STAFF RECOMMENDATION: Name the unnamed access easement to **Wishbone Way** by adoption of Resolution SN 2023-05.

E1-8

800x 125 PAGE 55 Homer Recording District STATE OF ALASKA SS. THIRD JUDICIAL DISTRICT RESERVATION OF EASEMENT OR RIGHT-OF-WAY The Grantor, Kenai Peninsula Borough, hereby reserves from conveyance the following described public access easements and rights-of-way: A 60 foot wide public use easement more particularly described as the South 60 feet of Government Lot 10, Sec. 29, T2S, R14W, Seward Meridian, Alaska. Lying upon the subject real property which is described as: Government Lot 10, Sec. 29, T2S, R14W, S.M., Alaska, containing approximately 4.69 acres. DATED this 16 Day of Acember , 1981. 4 Stanloy E. Thompson , Sorough Mayor TTEST -1 81.004375 1.15 orough' Clerk RECORDE O. CORDE Pursuant to Ordinance 81-102 & Resolution 81-192 HOMER RECORDING DISTRICT APPROVED AS TO LEGAL FORM AND SUFFICIENCY: Dec ZZ || Su M MIN REQUESTED Andrew R. Sarisky, ADDRESS ANDREW R. SARISKY Borough Attorney DUSH ATTORNEY MAGAGULAN ----Acknowledgment TRA. AL. 182-4441 I CERTIFY that on the 11 day of Stanley F. Thompson appeared before me in the capacity in and acknowledged the voluntary execution of this document 1981 ated use and purpose intended. Notary Public for Alask My Commission Expires:

211



Planning Department

144 N. Binkley Street, Soldotna, Alaska 99669 • (907) 714-2200 • (907) 714-2378 Fax

Peter Micciche Borough Mayor

KENAI PENINSULA BOROUGH PLANNING COMMISSION NOTICE OF PUBLIC HEARING TO NAME A PUBLIC ACCESS EASEMENT

Public notice is hereby given that a petition was received to name a public access easement in the Happy Valley area. Area under consideration is described as follows:

- A. Location: Unnamed public access easement, Section 29, T02S, R14W, Seward Meridian, Kenai Peninsula Borough, AK; in the Happy Valley Community, ESN 401.
 Reason for Naming: Public access easement serving at least three structures.
 Proposed Names: Honey Pot Lane, Wishbone Way, Turtle Pass, Whispering Way
- B. Purpose as stated in petition: Staff was made aware of an incorrect address. Upon review, due to development in the area, a street name should be assigned when a road services more than three structures.
- C. Petitioner(s): Kenai Peninsula Borough

The location of the proposed private road naming is provided on the attached map. Public hearing will be held by the Kenai Peninsula Borough Planning Commission on **Monday, September 11, 2023**, commencing at **7:30 p.m.**, or as soon thereafter as business permits. The meeting is being held in person at the Betty J. Glick Assembly Chambers of the Kenai Peninsula Borough George A. Navarre Administration Building, 144 N. Binkley Street, Soldotna, Alaska and remotely through zoom.

To attend the meeting using Zoom from a computer, visit **https://us06web.zoom.us/j9077142200**. You may also connect to Zoom by telephone, by calling toll free **1-888-788-0099** or **1-877-853-5247**. If calling in you will need the Meeting ID of 907 714 2200. Additional information about connecting to the meeting may be found at <u>https://www.kpb.us/planning-dept/planning-commission</u>.

Anyone wishing to testify may attend the meeting in person or through Zoom. Written testimony may be submitted by email to <u>addressing@kpb.us</u>, or mailed to the attention of Addressing, Kenai Peninsula Borough Planning Department, 144 N. Binkley Street, Soldotna, Alaska 99669. [Written comments may also be sent by Fax to 907-714-2378.] All written comments or documents must be submitted by **1:00 PM**, **Friday, September 8, 2023.** The deadline to submit written comments or documents does not impact the ability to provide verbal testimony at the public hearing.

PLEASE NOTE: Upon adoption of a street name change resolution, no reapplication or petition concerning the name of the same street may be filed within one calendar year of the final adoption, except in the case where new evidence or circumstances exist that were not available, present or reasonably ascertainable when the original resolution was adopted (KPB 14.10.050).

Kenai Peninsula Borough Planning Department



Vicinity Map



SN Resolution 2023-05	
T02S-R14W-Section 29	
Happy Valley	
8/16/2023	

0 250 500 Feet

STERLING HWY	
141	

The information depicted hereon is for a graphical representation only of best available sources. The Kenai Peninsula Borough assumes no responsibility for any errors on this map.

N

and state

BUUK 125 PAGE 55 Homer Recording District

STATE OF ALASKA

SS.) THIRD JUDICIAL DISTRICT)

RESERVATION OF EASEMENT OR RIGHT-OF-WAY

The Grantor, Kenai Peninsula Borough, hereby reserves from conveyance the following described public access casements and

rights-of-way:

A 50 foot wide public use easement more particularly described as the North 50 feet of Government Lot 13, Sec. 29, T2S, R14W, Seward Meridian, Alaska.

A 60 foot wide public use easement more particularly described as the South 60 feet and East 60 feet of Government Lot 13, Sec. 29, T2S, R14W, Seward Meridian, Alaska.

Lying upon the subject real property which is described as:

Government Lot 13, Sec. 29, T2S, R14W, S.M., Alaska, containing approximately 5.0 acres.

DATED this 16 to day of December , 1981. the F. ILSULA >> Thompson, Borough Mayor ey E

Sarisky.

use and purpose intended.

AND SUFFICIENCY:

Borough Attorney

Andrew R.

Pursuant to Ordinance 81-102 & Resolution 81-192 APPROVED AS TO LEGAL FORM

Acknowledgment

I CERTIFY that on the 16 Bday of December 1981 Stanley F. Thompson appeared before me in the capacity indicated

and acknowledged the voluntary execution of this document for the

Notary Public for Alas My Commission Expires:

mer

much

NECORDED-FILED HOMER RECORDING DISTRICT

81-004373

Dec 22 II an MY REQUESTED ADDRESS

8-

1981

NOREW R. SARISKY BORDURN ATTORNET -----------OLDOTTA. AK. SOCOS 262-4441



Planning Department

144 N. Binkley Street, Soldotna, Alaska 99669 • (907) 714-2200 • (907) 714-2378 Fax

Peter Micciche Borough Mayor

KENAI PENINSULA BOROUGH PLANNING COMMISSION NOTICE OF PUBLIC HEARING TO RENAME A ROAD

Public notice is hereby given that a petition was received to name a private road in the Cohoe area. Area under consideration is described as follows:

- A. Location: Old Weasle Trail Rd, Section 17, T02N, R11W, Seward Meridian, Kenai Peninsula Borough, AK; in the Cohoe Community, granted per plat KN 98-59 and KN 55015-80. ESN 302.
 Reason for Renaming: Misspelling.
 Proposed Names: OLD WEASEL TRAIL RD
- B. Purpose as stated in petition: This misspelling was brought to attention of staff, 911 dispatch is unable to geo-verify with incorrect spelling.
- C. Petitioner(s): Kenai Peninsula Borough

The location of the proposed private road naming is provided on the attached map. Public hearing will be held by the Kenai Peninsula Borough Planning Commission on **Monday, September 11, 2023**, commencing at **7:30 p.m.**, or as soon thereafter as business permits. The meeting is being held in person at the Betty J. Glick Assembly Chambers of the Kenai Peninsula Borough George A. Navarre Administration Building, 144 N. Binkley Street, Soldotna, Alaska and remotely through zoom.

To attend the meeting using Zoom from a computer, visit **https://us06web.zoom.us/j9077142200**. You may also connect to Zoom by telephone, by calling toll free **1-888-788-0099** or **1-877-853-5247**. If calling in you will need the Meeting ID of 907 714 2200. Additional information about connecting to the meeting may be found at <u>https://www.kpb.us/planning-dept/planning-commission</u>.

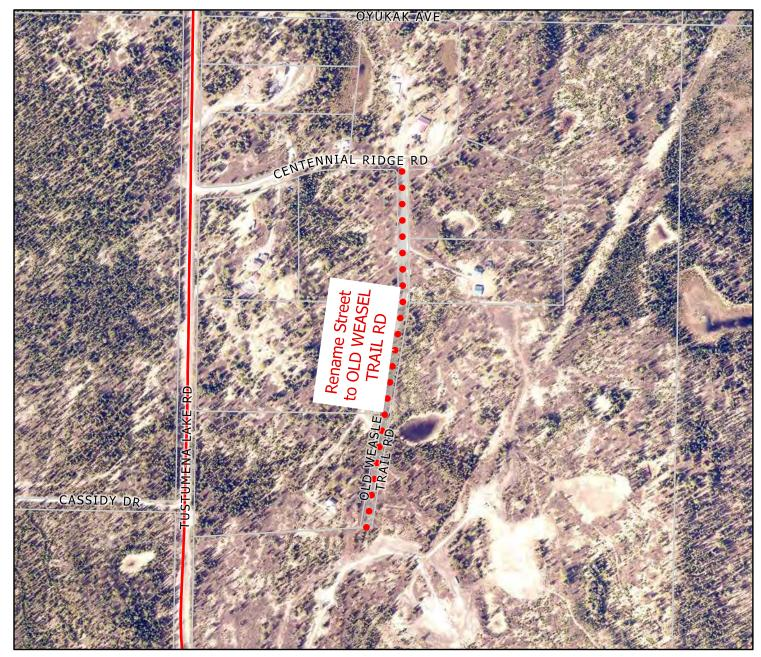
Anyone wishing to testify may attend the meeting in person or through Zoom. Written testimony may be submitted by email to <u>addressing@kpb.us</u>, or mailed to the attention of Addressing, Kenai Peninsula Borough Planning Department, 144 N. Binkley Street, Soldotna, Alaska 99669. [Written comments may also be sent by Fax to 907-714-2378.] All written comments or documents must be submitted by **1:00 PM**, **Friday, September 8, 2023.** The deadline to submit written comments or documents does not impact the ability to provide verbal testimony at the public hearing.

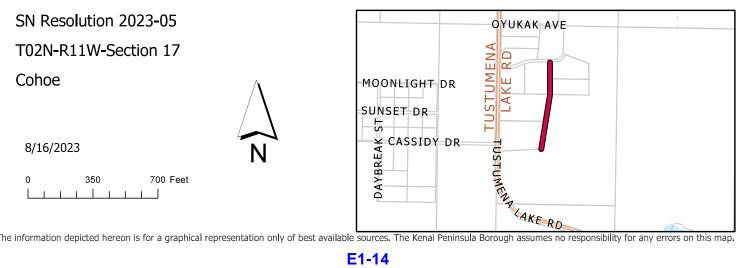
PLEASE NOTE: Upon adoption of a street name change resolution, no reapplication or petition concerning the name of the same street may be filed within one calendar year of the final adoption, except in the case where new evidence or circumstances exist that were not available, present or reasonably ascertainable when the original resolution was adopted (KPB 14.10.050).

Kenai Peninsula Borough Planning Department



Vicinity Map





The information depicted hereon is for a graphical representation only of best available sources. The Kenai Peninsula Borough assumes no responsibility for any errors on this map.

AGENDA ITEM E NEW BUSINESS

3. Street Name Change: Rename Old Weasle Trail Rd; Section 17, T02N, R11W; Seward Meridian, Kenai Peninsula Borough, AK; in the Cohoe Community; ESN 302

STAFF REPORT

PC MEETING: September 11, 2023

Applicant: Kenai Peninsula Borough

Existing right-of-way names: Old Weasle Trail Rd.

Name proposed by petitioner: Old Weasel Trail Rd.

Reason for Change: Misspelling

Background:

Name	Old Weasle Trail Rd
ESN	302
Community	Cohoe
YR Named	n/a
Constructed	Yes
Total Lots	6
Residential	6
Commercial	0
E911 Address	2
Mailing	5
Decision	

Review and Comments:

Notice was sent by regular mail to the property owner of the affected parcels containing the road, as listed on the KPB tax roll.

The road name request was emailed to the Kenai Peninsula Borough Road Service Area (RSA) and Central Emergency Services (CES) for review.

No comments were received by the writing of this staff report.

Staff Discussion:

A request was made by 911 dispatch to correct the spelling of Old Weasel Trail Rd. Dispatch is unable to geo-verify location due to misspelling.

STAFF RECOMMENDATION: Rename Old Weasle Trail Rd to **Old Weasel Trail Rd** by adoption of Resolution SN 2023-05.

END OF STAFF REPORT

Leavitt, Rhealyn

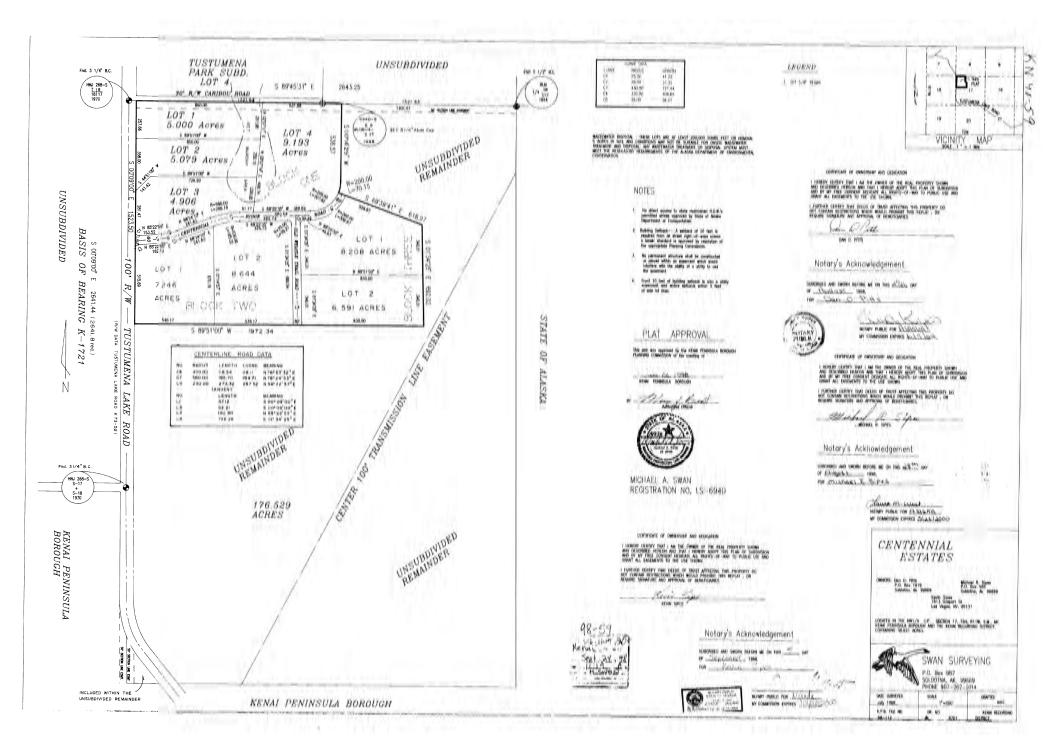
From:	S B <aktundra2@gmail.com></aktundra2@gmail.com>
Sent:	Tuesday, August 29, 2023 10:16 AM
То:	G_Notify_Addressing
Subject:	<external-sender>Renaming Old WeasleTrail Road</external-sender>

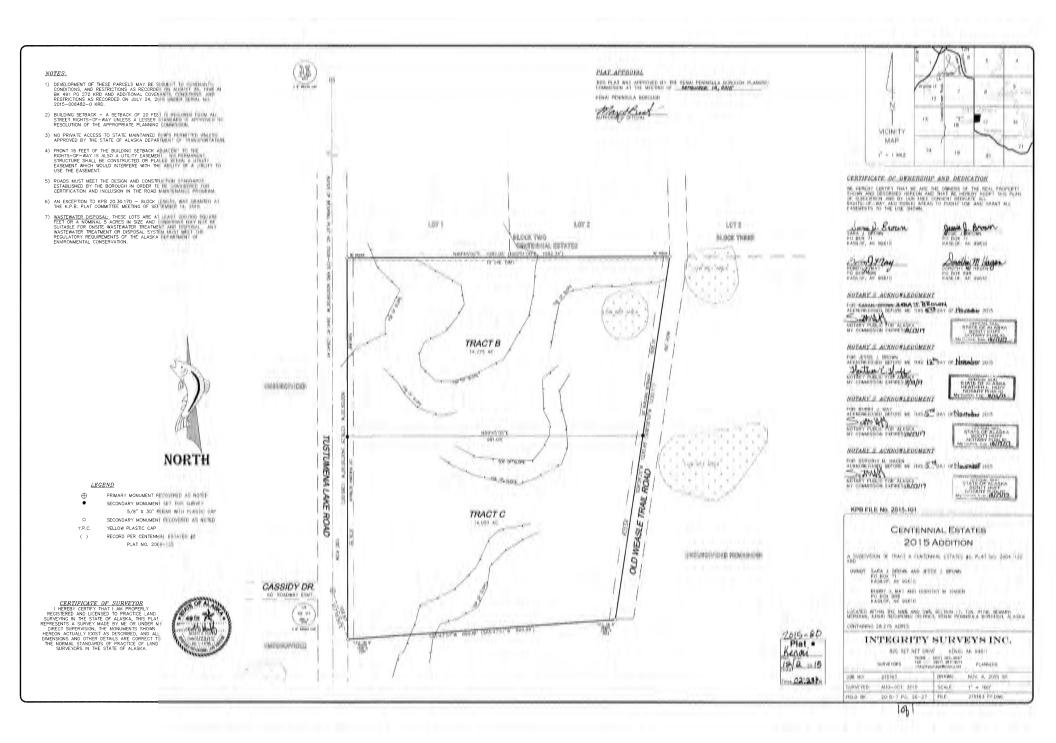
CAUTION: This email originated from outside of the KPB system. Please use caution when responding or providing information. Do not click on links or open attachments unless you recognize the sender, know the content is safe and were expecting the communication.

Hi,

We live at the end of Old Weasle, just wondering, since you're already changing it would it be possible to drop Road off and just make it Old Weasel Trail? Just sounds more quaint. Trail Road sounds funny! Thanks. Sara Brown

19591 Old Weasle Trail





Leavitt, Rhealyn

From:	Griebel, Scott
Sent:	Wednesday, August 30, 2023 8:32 AM
То:	Leavitt, Rhealyn
Subject:	RE: Planning Commission SN Resolution 2023-05 September 11, 2023

No comments

Scott Griebel, KPB RSA Director

From: Leavitt, Rhealyn <rleavitt@kpb.us>
Sent: Monday, August 21, 2023 10:44 AM
To: 'joselyn.biloon@alaska.gov' <joselyn.biloon@alaska.gov>; 'Keiner, Robert (DOT)' <bob.keiner@alaska.gov>; Griebel,
Scott <SGriebel@kpb.us>
Subject: Planning Commission SN Resolution 2023-05 September 11, 2023

Good morning

The Kenai Peninsula Borough is petitioning to name multiple streets in three areas. Please see attached notices with maps. Let me know if you have any comments you would like added for the Planning Commission meeting scheduled September 11, 2023. Thank you,

Rhealyn Leavítt

Senior Clerk Planning Department Ph: (907) 714-2200

