

LOCAL OPTION ZONING DISTRICT APPLICATION

(KPB 21.44.030A)

Kenai Peninsula Borough
Planning Department
144 N. Binkley St.
Soldotna, AK 99669
907-714-2206
1-800-478-4441 ext 2206

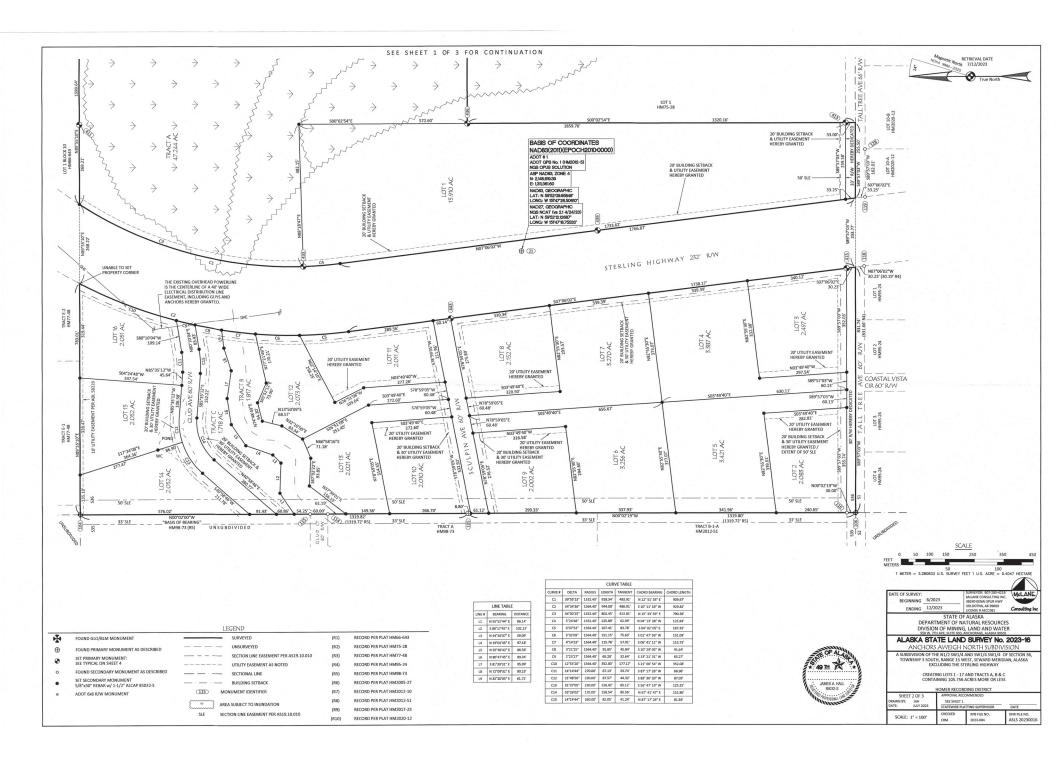
Formation Requirements: An LOZD formed under KPB 21.44.030(A) requires an application signed by the record owners of at least six lots within the proposed LOZD. The applicants shall be owners of parcels proposed for regulation. The formation of the LOZD may include portions of subdivisions.

SECONDARY CONTACT

Please fill in the following information.

PRIMARY CONTACT

M. C.						
Name Patrick Hall	Name Tim Shilling					
Malling Address 3700 Airport Way	Mailing Address 3700 Airport Way					
Fairbanks, AK 99709	Fairbanks, AK 99709					
Contact Phone (Day) 907-374-3737 (Mobile) Same	Contact Phone (Day) 907-451-2734 (Mobile) Same					
Email patrick.hall@alaska,gov	Email timothy.shilling@alaska.gov					
PROPERTY INFORMATION						
	SHIP <u>3S</u> RANGE <u>15W</u> SECTION <u>36</u> 7 BLOCK ACREAGE <u>39.4</u> ic location within the parcel to be permitted. e.g. N1/2 SW1/4 NE1/4					
N/A						
KPB Parcel ID #: 159-18-022	Acreage: 42.76					
Physical Address: 27725 Sterling Highway						
Legal Description T 3S R 15W SEC 36 SEWARD MERIDIAN HM W1/2 SW1/4 LYING WEST OF STERLING HWY						
LOCAL OPTION ZONING DISTRICT						
R-1 Single-Family Residential District						
□ R-W Residential Waterfront District □ R-M Multi-Family Residen	ntial District					
STRUCTURE TYPE						
☑ Single-Family Dwelling	Other Kids Slide/Swing Set					
hereby certify that I am (or I have been authorized to act for) the owner of the property described above and that the construction will be ompleted as shown on the attached site plan.						
Date 7/14/2023	Signature Patrick Hall					



MON#		DESC	BEARING TO	DISTANCE	SOURCE	STATUS
		6" SPRUCE	S 46° 05' W	21 LINKS	GLO	NOT FOUND
102 FOUND 2 BRASS CA 1" IRON FLUSH GROUP	AP ON	8" SPRUCE	N 23° 00' W	22.5 LINKS	GLO	NOT FOUND
5 1/4 533 FLUSH W/ GROUND		L8 B2 SE - 1 REBAR	N 44° 52' W	42.5'	HM86-83	COMPUTED
		L8 B2 SW - 1" REBAR	N 85° 33' W	411.1'	HM86-83	COMPUTED
(103) FOUND 1" IRON		10" SPRUCE	N 80° E	22 LINKS	GLO	NOT FOUND
		10" SPRUCE	N 65* 05' W	25 LINKS	GLO	NOT FOUND
NO CAP PIPE FLUSH W/ GROUND		L8 B12 SE - 2" REBAR	S 89° 55' W	50'	HM75-37	COMPUTED
		L8 B12 SW - 2" REBAR	S 89° 55' W	357.2'	HM75-37	COMPUTED
104 SSS SSS SSS GROUND 1919		10" SPRUCE	S 48° 05' E	8 LINKS	GLO	NOT FOUND
		16" SPRUCE	N 30° 05' W	15 LINKS	GLO	NOT FOUND
		LE-1 SW - ½" REBAR	N 89° 55' E	33'	HM77-48	COMPUTED
		LE-1 NW - ½" REBAR	N 09* 54' E	192.0'	HM77-48	COMPUTED
	6" SPRUCE		N 67* 50' E	43 LINKS	GLO	NOT FOUND
6" SPRUCI		6" SPRUCE	\$ 52° 25' E	17 LINKS	GLO	NOT FOUND
		14" SPRUCE	S 57° 05' W	60 LINKS	GLO	NOT FOUND
NO CAP PIPE FLUSH W/ GROUND	n/ 12" SPRUCE		N 8° W	12 LINKS	GLO	NOT FOUND
	L4 NW -	S" REBAR w/ 1" YPC	S 00° 10' E	30'	HM95-24	COMPUTED
TRC	RC B-1-A S	E - ½" REBAR w/ 1" YPC	N 00° 02° W	30'	HM98-73	FOUND
(412) (7228-5 FOUND 2-1/2" ALMON 1.6" BELOW GRADE SET MAGNET 0.5" BELOW GRADE		SM # 124	N 00° 04' W	33.0'	HM2012-10	FOUND
		SM # 126	S 42° 24' E	44.5'	HM2007-57A	FOUND
		SM # 127	N 42° 13' E	44.6	HM2007-57A	FOUND

MON#	DESC	BEARING TO	DISTANCE
(411) CW1/16 SET PRIMARY	SET SECONDARY MONUMENT	S 89° 55' W	537.4'
\$556 MONUMENT	SET SECONDARY MONUMENT	S 89° 55' W	269.2
(413) (ASIS 2023-16 ASIS 2023-1	SM # 119	S 75* 15' W	259.9'
WI/16 536 SET PRIMARY MONUMENT 1413 WW 1/16 536 WOUMENT	SM # 128	S 53* 31' W	111.1'
(415) (ASIS 2023-16 ASIS 2023-1	SM # 118	S 07* 06' E	60.5'
85032-5 2023	SM # 119	S 75* 26' E	249.6'
433) FASIS 2023-16 A SET PRIMARY	SET SECONDARY MONUMENT	S 04° 24' E	125.8
433) ST PRIMARY MONUMENT	SET SECONDARY MONUMENT	N 86° 51' W	232.7
(OF AD	18" SPRUCE	S 86* 48' W	20.5
436 SW1/16 SET PRIMARY MONUMENT	12" SPRUCE	S 28° 23° E	59.2'
85032-S 2023	12" SPRUCE	N 65° 12' E	33.5'
COLVE	18" SPRUCE	N 14° 55' E	20.7
438) (7 ASLS 2023-16 7 SET PRIMARY MONUMENT	14" SPRUCE	N 73* 23' W	18.2
85032-5 2023	18" SPRUCE	S 29° 57' W	19.2
(439) 5 8\11 5 SET PRIMARY	ADOT # 1 CP # 21	N 14° 58' W	269.0
(439) SET PRIMARY MONUMENT	SET SECONDARY MONUMENT	S 50° 54' W	273.6
(443) ASIS 2023-16 A SET PRIMARY	SET SECONDARY MONUMENT	N 07* 06' W	60.1
MONUMENT SET FRINDRIT	SET SECONDARY MONUMENT	S 78* 59' W	275.9

TYP. ASLS 2023-16 L8 \2 L7 2023 85032-S SET SECONDARY MONUMENT 5/8"x30"



REBAR w/ 1-1/2" ALCAP 85032-S FLUSH w/ GROUND

7328-S 1999 FOUND 1/2" REBAR w/ 1" YPC FLUSH w/ GROUND

(126)

7328-S

2013

(114, 115, 116)

RW 1 3686-S

(118)

(119) 2019 ROW L10A 10771

124 ILLEGIBLE

FOUND 1/2" REBAR w/ 1" YPC BENT & LOCATED AT GROUND ENTRY FOUND 1/2" REBAR w/ 1" YPC FLUSH w/ GROUND (127) 7328-S 2006

128 2019 ROW L10A L10B 10771 FOUND 2" ALCAP ON 5/8" REBAR

CERTIFICATE OF OWNERSHIP AND DEDICATION

I, THE UNDERSIGNED, HEREBY CERTIFY THAT I AM THE DIRECTOR. DUTSION OF MINION, LAND AND WATER AND THAT THE STATE OF ALSAGE THE OWNERS OF THE FEAT.

IN AND WATER AND THAT THE STATE OF ALSAGE THE OWNERS OF THE FEAT.

SURVEY AND DIFF TO THE STATE OF ALSASA, AND DECKRED HEREON. HEREBY APPROVED THE STATE OF ALSASA, AND DECKRED THE OWNER OF REVIATE USE AS NOTED, ALL EASEMINTS, PUBLIC UTILITY AREAS AND RIGHTS-OF-WAY SHOWN AND DESCRIBED HEREON.

DIRECTOR DIVISION OF MINING LAND & WATER

DATE

NOTARY'S ACKNOWLEDGEMENT FOR:

ACKNOWLEDGED BEFORE ME THIS _____ DAY OF _____ . 2023

MY COMMISSION EXPIRES :____

NOTARY PUBLIC FOR THE STATE OF ALASKA

CERTIFICATE OF ACCEPTANCE - KPB

CENTIFICATE OF ACCEPTANCE CHARGE TO READ THE LINESSISSINED OFFICIAL IDENTIFIED BY HAME AND TITLE IS AUTHORIZED TO ACCEPT AND HEREBY ACCEPTS ON BEHALF OF THE READ PROMISED REFORMED FOR THE READ PROMISED REPORTS OF THE READ PROMISED ACCEPTANCE OF THE READ PROMISED ACCEPTANCE OF THE READ PROMISED ACCEPTANCE OF LANDS FOR PUBLIC USE OR PUBLIC UPPROVISED ACCEPTANCE OF LANDS FOR PUBLIC USE OR PUBLIC UPPROVISED ACCEPTANCE OF LANDS FOR PUBLIC USE OR PUBLIC UPPROVISED ACCEPTANCE OF LANDS FOR PUBLIC USE OR PUBLIC UPPROVISED ACCEPTANCE OF LANDS FOR PUBLIC USE OR PUBLIC UPPROVISED ACCEPTANCE OF LANDS FOR PUBLIC USE OR PUBLIC UPPROVISED ACCEPTANCE OF LANDS FOR PUBLIC USE OR PUBLIC UPPROVISED ACCEPTANCE OF LANDS FOR PUBLIC USE OR PUBLI

AUTHORIZED OFFICIAL

DATE

WASTEWATER DISPOSAL - LOTS & TRACT C

VIVASTEVATIEN DISPOPALE LUTI SET TRANSLICE.

SOLICOMOTIONS WHITE TABLE LUTIES, AND SOLICOMOTIONS WHITE THE LUTIES, AND SOLICOMOTIONS WHITE THE LUTIES, AND SOLICOMOTION WHITE CONTROL WASTEWATER TREATMENT AND DISPOSAL SYSTEMS SERVING WASTEWATER TREATMENT AND DISPOSAL SYSTEMS SERVING REQUIREMENTS OF THE EXPAN PRIMISED AS DIMEDIOE. AND THE HE ADDITIONAL STATEMENTS OF THE STATEMENT OF THE PRIMISED AND THE STATEMENT OF THE PRIMISED SERVING WASTEWATER. SERVING THE ALBORA AND THE DESIGN BUT SERVING WASTEWATER RESISTERED TO PRACTICE IN ALBORA, AND THE DESIGN BUT SERVING WASTEWATER RESISTERED TO PRACTICE IN DEPARTMENT OF THE ALBORA. AND THE DESIGN BUT SERVING WASTEWATER WA

CODY R. McIANE C.E. 11510 AK DATE

WASTEWATER DISPOSAL - TRACT A & LOT 1

VVAS LEWYALER, DIDPOSALE — TRANCI A OX LOT I THESE TRACTS ARE AT LEAST ZOO,000 SQUARE FEET IN SIZE AND CONDITIONS MAY NOT BE SUITABLE FOR ONSITE WASTEWATER TREATMENT AND DISPOSAL ANY WASTEWATER TREATMENT OR DISPOSAL SYSTEM MUST MEET THE REQULATORY REQUIREMENTS OF THE ALASKA DEPARTMENT OF ENVIRONMENTAL CONSERVATION

WASTEWATER DISPOSAL - TRACT B

V/AO 15 V/VA 1 EX D/VA VA. 1 F/VA VA. 1 CONTROL OF CONTROL MARKET HAVE BEEN AND SET WAS THE WA



SURVEYOR'S CERTIFICATE


HERBEY CERTIFY THAT I AM PROPERLY REGISTERED AND LICENSED TO PRACTICE LAND SURVEYING IN THE STATE OF ALASKA, AND THAT THIS PLAT PREPRESENTS A SURVEY MADE BY ME OR UNDER MY DIBECT SUPERVISION, THAT THE MONUMENTS SHOWN HEREON ACTUALLY EDST AS DESCRIBED, AMOD THAT ALL DIMENSIONS AND OTHER DETAILS ARE CORRECT.

DATE

PEGISTERED LAND SURVEYOR



SET 3-1/4" ALUMINUM CAP w/ PRE-INSTALLED SET 3-1/4: ALUMINUM CAP W PRE-INSTALLED
MAGNET UNDER CAP
ON 2-3/8" x 30" FLANGED ALUMINUM PIPE
SET CAP FLUSH WITH GROUND
3" PINK CASED MAGNET SET BELOW BASE OF MON. 3" x 6' CARSONITE POST w/ SURVEY MARKER LABEL SET 2' IN GROUND AS WITNESS POST



FOUND 2-1/2" BRASS DONUT ON 9/16"x36.5' STAINLESS DRIVE ROD IN METAL CASING 0.3' BELOW GROUND

PLAT APPROVAL

THIS PLAT WAS APPROVED BY THE KENAI PENINSULA BOROUGH PLANNING COMMISSION AT THE MEETING OF AUGUST 14, 2023.



ATE OF SURVEY BEGINNING 6/2023 ENDING 12/2023 STATE OF ALASKA

DEPARTMENT OF NATURAL RESOURCES DIVISION OF MINING, LAND AND WATER

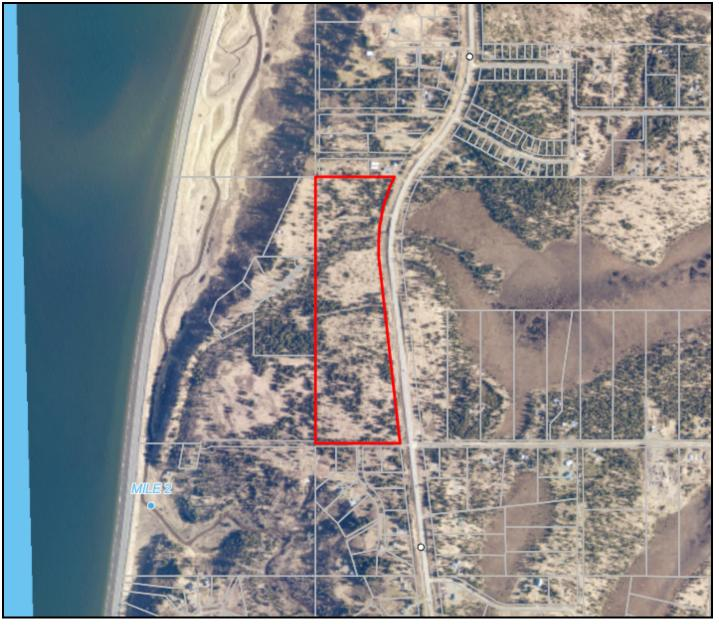
ALASKA STATE LAND SURVEY No. 2023-16

ANCHORS AWEIGH NORTH SUBDIVISION A SUBDIVISION OF THE N1/2 SW1/4 AND SW1/4 SW1/4 OF SECTION 36, TOWNSHIP 3 SOUTH, RANGE 15 WEST, SEWARD MERIDIAN, ALASKA EXCLUDING THE STERLING HIGHWAY

CREATING LOTS 1 - 17 AND TRACTS A, B & C CONTAINING 105.756 ACRES MORE OR LESS

	HOMER RECOF	DING DISTRICT	
SHEET 3 OF 3 DRAWN BY: JAH DATE: JULY 2023	SEE SHEET 1 STATEWIDE PL		DATE
SCALE: N/A	CHECKED	KPB FILE NO. 2023-084	DNR FILE NO. ASLS 20230016

Project Overview and Vicinity Map



Anchors Aweigh North, Single-Family Residential (R-1), LOZD

Project Area

Vicinity



Map created by Raidmae, Ryan

2500 5000

Anchors Aweigh North, Single-Family Residential (R-1), LOZD





Project Area River Miles Tax Parcels Habitat KPB 2118 - KPB 2118 **Anadromous Streams** Exempt __ Managed _ Unregulated others KPB 2118 - KPB 2118 Anadromous Lakes and Areas Exempt Managed Unregulated n/a

Map created by Raidmae, Ryan Friday, October 20, 2023

1500 3000

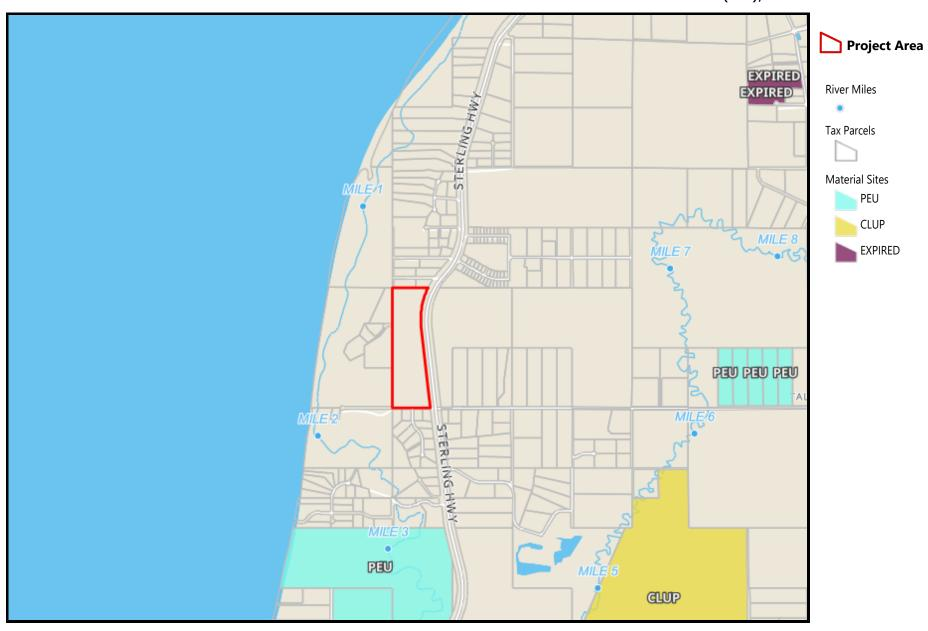


Regulatory Map

Map created by Raidmae, Ryan

Friday, October 20, 2023

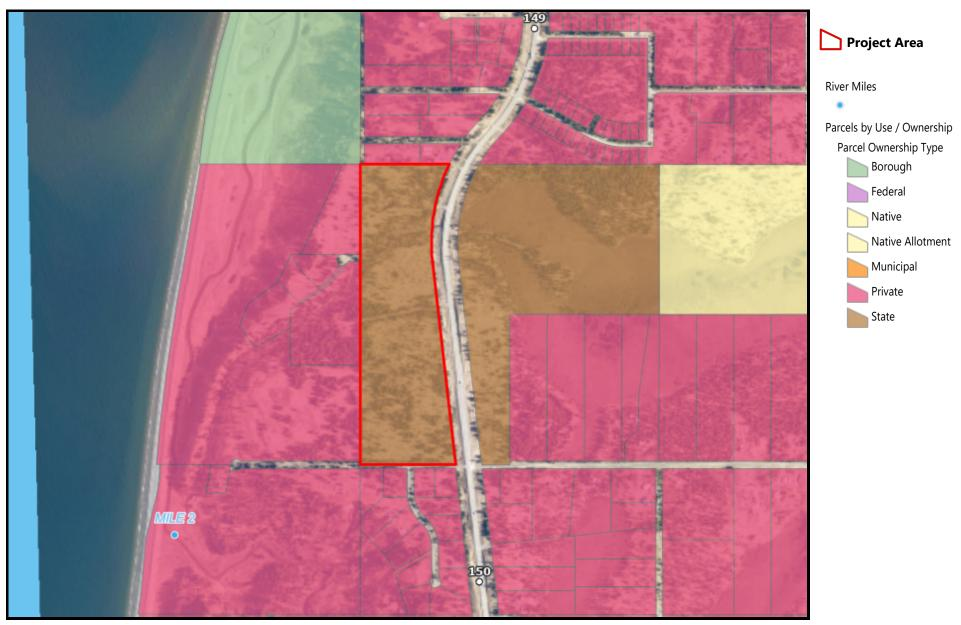
Anchors Aweigh North, Single-Family Residential (R-1), LOZD



0.5



Anchors Aweigh North, Single-Family Residential (R-1), LOZD



Map created by Raidmae, Ryan Friday, October 20, 2023





Wetlands Map

Anchors Aweigh North, Single-Family Residential (R-1), LOZD



Map created by Raidmae, Ryan Friday, October 20, 2023



