MEMORANDUM

- TO: Brent Hibbert, Assembly President Kenai Peninsula Borough Assembly Members
- FROM: Melanie Aeschliman, Planning Director
- DATE: February 10, 2021
- RE: Vacating a 30' by 273' right of way permit ADL 220394 adjoining the south boundary of Government Lot 17 within Section 34 Township 8 North Range 11 West

In accordance with AS 29.40.140, no vacation of a Borough right-of-way and/or easement may be made without the consent of the Borough Assembly.

During their regularly scheduled meeting of February 8, 2021 the Kenai Peninsula Borough Planning Commission granted approval by unanimous vote (9 Yes, 0 No, 2 Absent) to the vacation as petitioned, subject to providing a matching 30-foot right-of-way dedication for Park Road by subdivision plat, based on the means of evaluating public necessity established by KPB 20.70, subject to staff recommendations and compliance with borough code.

A draft copy of the unapproved minutes of the pertinent portion of the meeting and other related materials are attached.

February 8, 2021 Planning Commission Draft Meeting Minutes February 8, 2021 Agenda Item E2 Meeting Packet Materials A government agency affected by the decision which appeared before the planning commission with either a written or oral presentation

END OF STAFF REPORT

Chair Martin opened the item for public comment.

Ben Nabinger, 46155 Grant Avenue, Kenai, AK 99611. Mr. Nabinger is the power of attorney for the landowner Ben Nabinger. The encroachment into the building setback was discovered as while they were in the process of closing on the sale of the home. Mr. Nabinger would ask the commission to approve their exception request so that they can close on the sale.

Seeing and hearing no one else from the public wishing to comment, Chair Martin closed public comment and opened discussion among the Commission.

MOTION: Commissioner Gillham moved, seconded by Commissioner Bentz to adopt PC Resolution 2021-04 granting an exception to the 20-foot building setback limit for only the encroaching portions of the buildings for Lot 1, Block 5 Homewood Subdivision (KN 77-81), citing findings 3, 4, 6-10 in support of standards one, two and three

Commissioner Carluccio stated from what she has heard it appeared the structures in the setback could be moved. The only reason the request is being made is they do not want to move them during the winter. She has difficulty approving a setback exception when it appears the items can be removed. Mr. Huff replied there might have been a misunderstanding; the house is approximately one foot over into the setback and is not removable. The greenhouse is unable to be moved during the winter, so they requested that it be included in the setback request. Commissioner Carluccio thank Mr. Huff for the clarification.

Hearing no objection or further discussion, the motion was carried by the following votes

MOTION PASSED BY UNANIMOUS VOTE:

Yes	9	No	0	Absent	2		
Yes	Ben	tz, Brantl	ey, Ca	rluccio, Ch	nesser	, Fikes, Gillham, Martin, Morgan, Venuti	
No							
Absent	Eck	und, Ruf	fner				

Vacate a 30' by 273' right of way permit ADL 220394 adjoining the south boundary of Government Lot 17 within Section 34 Township 8 North Range 11 West

Staff report given by Scott Huff.

<u>Purpose as stated in petition</u>: On 9/25/1996, the State conveyed GL 17 to the Alaska Mental Health Trust Authority ("AMHTA") as Mental Health Trust Land. This conveyance terminated ROW Permit ADL 220394 in accordance with its terms and conditions. However, petitioners discovered that DNR recorded ROW Permit ADL 220394 in 2018 through 2020, three times, for reasons unknown to the petitioners.

The petitioners purchased GL 17, containing ROW Permit ADL 220394, from the AMHTA, and the deed was recorded on 8/30/2019. Since then, the petitioners have been moving forward with their property development plans.

Petitioners and their business now own property on all sides of the ROW Permit ADL 220394 area: GL 17, GL 19, and Lot 1 Rappe Park Subdivision. The petitioners continue to use the land in ROW Permit ADL 220394 as their private driveway, which they constructed in 1985, and which no one else uses or needs to use. ROW Permit ADL 220394 has terminated in accordance with its terms and conditions.

To make sure that there is no confusion about the petitioners' property rights in GL 17, the petitioners request to vacate ROW Permit ADL 220394 in order to clear DNR recordings related to ROW Permit ADL 220394, which encumber their title to GL 17. The only development under ROW Permit ADL 220394 was the petitioners' driveway and utilities, as it dead-ends at petitioners' property, GL 19. It is highly unlikely that

the State will use public funds to construct a public road in the ADL 220394 area, which road could be at most 30' wide and less than 300' in length, and would terminate at the property line of the petitioners' GL 19.

Vacation of ROW Permit ADL 220394 should also terminate a multi-year conflict with neighbors Jeffrey and Bonnie West, who own lots 2 and 3, Rappe Park Subdivision – at least with respect to their recent complaints about the Olivas' use of ROW Permit ADL 220394.

The Wests' complaints against the Olivas began when the Wests were the unsuccessful bidders in competition with the Olivas to buy surrounding AMHTA property, including GL 17. The Wests have other public and private access to their two Rappe Subdivision lots through: (1) original Park Road, which crosses GL 17, as shown in ASLS 79-210, and which dead ends at platted Craig Drive shown on Plat 86-219; (2) platted Craig Drive, renamed Park Road ("Park Road Extension"), which the Wests' cross over from their residence to access original Park Road; and (3) the original road to Daniels Lake from the end of original Park Road through the Wests' property, as shown on ASLS 79-210, which the Wests' currently use as a driveway(s). Original Park Road was and is currently maintained by the Kenai Coninsula Corough; Borough maintenance ends at Craig Drive/Park Road Extension.

Petitioners: Louis F. Oliva Jr. and Stacy A. Oliva, of Nikiski, AK

<u>Notification</u>: Public notice appeared in the January 28, 2021 issue of the Peninsula Olarion as a separate ad. The public hearing notice was published in the February 4, 2021 issue of the Peninsula Clarion as part of the Commission's tentative agenda.

3 certified mailings were sent to owners of property within 300 feet of the proposed vacation as well as 1 certified mailing to the applicants' attorney. Zero receipts had been returned when the staff report was prepared.

Public hearing notices were sent by regular mail to 2 owners within 600 feet of the proposed vacation.

15 public hearing notices were emailed to agencies and interested parties as shown below;

State of Alaska Dept. of Fish & Game State of Alaska Dept. of Natural Resources State of Alaska Dept. of Transportation (6) State of Alaska DNR Forestry Emergency Services of **Nikis**ki Fire Nikiski Community Concil Alaska Communication Systems (ACS) ENSTAR Natural Gas General Communications Inc. (GCI) Homer Electric Association (HEA)

Public hearing notices were made available to 5 KPB staff/Departments (Addressing, Code Compliance, Planner, Roads Dept., River Center) via a shared database.

Notices were mailed to the Nikiski Post Office and Nikiski Community Library with a request to be posted in public location.

The notice and maps were posted on the Borough bulletin board and Planning Department public hearing notice web site.

Comments Received:

ACS: Not available when the staff report was prepared.

ENSTAR: No comments or recommendations.

Homer Electric Association: No comments.

KPB Addressing: Not available when the staff report was prepared.

KPB Planning: Not available when the staff report was prepared.

KPB River Center: Not within a flood hazard area. Not within an Anadromous Waters Habitat Protection District.

KPB Roads Department: The legal Department notified the property owner and the RSA (9/15/2017) that ADL 220394 is a state-managed public right-of-way. The RSA has no objection.

State Parks: No comments.

<u>Staff Discussion</u>: A completed petition was received on January 15, 2021 for the vacation of ROW Permit ADL 220394. Please note that this ADL easement had been previously considered by the Planning Commission on October 26, 2020 as part of a petition to vacate a combination of right-of-ways, patent right of way easements, and ADL easements in conjunction with new right of way dedications. That petition was denied by majority vote.

This current petition is only for the vacation of ROW Permit ADL 220394. Review of this new application within one year is allowable as it is not the same as the previous petition and the applicant is applying with the State to vacate ROW Permit ADL 220394. The applicant stated that they should not have included the ADL in their original petition since the State has jurisdiction over the ADL.

Per the submittal, the applicants request that the Planning Commission either:

- a) Decline to consider the petition on the grounds that ROW Permit ADL 220394 is unplatted, under 11 AAC 51.065(c); or
- b) Do not object to State of Alaska approval of the Petition to vacate ROW Permit ADL 220394.

11 AAC 51.065(c) states

"If a municipal platting authority declines to consider the petition in accordance with the procedures set out in AS 29.40.120 - 29.40.150, on the grounds that the public easement is unplatted or is an R.S. 2477 right-of-way, the department will give notice of the petition in a newspaper of general circulation in the vicinity of the public easement and provide a comment period of at least 30 days. The petitioner shall reimburse the department for the costs of notice."

The procedures as set out in AS 29.40.120 - 29.40.150 are as follows:

"Sec. 29.40.120. Alteration or replat petition.

A recorded plat may not be altered or replatted except by the platting authority on petition of the state, the borough, a public utility, or the owners of a majority of the land affected by the alteration or replat. A platted street may not be vacated, except on petition of the state, the borough, a public utility, or owners of a majority of the land fronting the part of the street sought to be vacated. The petition shall be filed with the platting authority and shall be accompanied by a copy of the existing plat showing the proposed alteration or replat.

Sec. 29.40.130. Notice of hearing.

The platting authority shall fix a time for a hearing on an alteration or replat petition that may not be more than 60 days after the petition is filed. Notice shall be published by the platting authority stating when and by whom the petition was filed, its purpose, and the time and place of the hearing. The notice must generally describe the alteration or replat sought. The platting authority shall also mail a copy of the notice to each affected property owner who did not sign the petition.

Sec. 29.40.140. Hearing and determination.

(a) The platting authority shall consider the alteration or replat petition at a hearing and make its decision on the merits of the proposal.

(b) Vacation of a city street may not be made without the consent of the council. Vacation of a street in the borough area outside all cities may not be made without the consent of the assembly. The governing body shall have 30 days from the decision of the platting authority in which to veto a vacation of a street. If no veto is received by the platting authority within the 30-day period, consent is considered to have been given to the vacation.

Sec. 29.40.150. Recording.

If the alteration or replat is approved, the revised plat shall be acknowledged, filed, and recorded

in accordance with AS 40.15.010 40.15.020."

Per state statute, the Planning Commission does have the authority to decline comment to the state. The Planning Commission also has the ability to review the petition to vacate the ROW Permit and provide a recommendation to the State of Alaska DNR. Staff feels that the review and decision of the KPB Planning Commission is valuable and provides a venue where public comments can be provided and discussions can be held. **Staff recommends** that the Planning Commission review the proposed vacation and provide comments and recommendations to the State of Alaska DNR.

Per the letter dated December 28, 2020 to the Planning Direct (Kenai Peninsula Borough Submittal Letter), "Borough Code, KPB 20.70.220, currently covers a petition to the State to vacate a section line easement, but there is nothing in Borough Code regarding the vacation of a State of Alaska rightof-way permit; so it is not clear what the Borough process is for consideration under 11 AAC 51.065."

11 AAC 51.065 regards the Vacation of Easements. Kenai Peninsula Borough code does not specifically address an application to vacate an ADL ROW permit. Kenai Peninsula Borough Code Chapter 20.70 – Vacation Requirement outlines how to evaluate vacations for public rights-of-way and other public areas, including rights-of-way under State jurisdiction.

In reviewing this concern staff conclude that ADL 220394 is a public right of way based on the following,

- ADL 220394 application for right of way permit shows that Lou Oliva requested a right of way for public yearlong use. (See application for right of way permit ADL 220394 dated Oct. 24, 1984)
- The Kenai Peninsula Borough Planning Commission met on January 21, 1985 and considered the right-of-way application – ADL 220394. The Commission voiced non-objection to the issuance of a 30 ft. wide <u>public</u> right-of-way permit. (See letter from KPB Land Management Officer dated January 22, 1985)
- The Kenai Peninsula Borough Planning Commission met on March 11, 1985 to again review rightof-way application – ADL 220394. The Commission reaffirmed its action from the January 21, 1985 meeting to recommend a 30 ft. wide <u>public</u> access and utility easement. (See letter from KPB Land Management Officer dated March 12, 1985)
- ADL 220394 states that the State of Alaska DNR is the grantor and Southcentral District, Division
 of Land and Water, acting as representative of and on behalf of the <u>public</u> is the permittee. (See
 ADL 220394 right of way permit)
- ADL 220394 states that the permit is for a <u>public</u> road and <u>public</u> utilities access. (See ADL 220394 right of way permit)

KPB staff has reviewed this request like any other public right of way vacation by following the requirements of state statutes and Kenai Peninsula Borough Code 20.70. The Planning Commission's decision will be forwarded to the Kenai Peninsula Borough Assembly as outlined in 20.70.110 where the Assembly can either uphold or veto the Planning Commission recommendation.

Final decision rests with the State of Alaska. The State of Alaska DNR website lists 'Alaska Division of Lands (ADL) right of way, as one of the easements that require DNR approval. The Planning Commission may make recommendations to approve or deny the vacation, but the State of Alaska will have the final decision to vacate the ADL ROW permit.

The petition states that the ROW Permit ADL 220394 terminated on September 25, 1996 when Government Lot 17 transferred ownership to Alaska Mental Health Trust Authority as it was transferred without a contract. ADL 220394 does state that if it was sold under contract it would be subject to the permit. It does not state that any other conveyance would terminate the permit. The land was transferred to Alaska Mental Health Trust Authority as part of a settlement. Per 11 AAC 51.010(d)

"Unless it is vacated, a public easement is a valid existing right, even if the land subject to the easement is conveyed by or was never owned by the state."

The review is based on the decision the permit did not terminate with the transfer of title.

<u>Petition to the State, Item 4 - Original Purpose</u>, explains that the petitioner applied for a driveway permit to cross Government Lot 17 to access his property, Government Lot 19 and the petitioner was not aware that the state was then going to issue the ROW Permit ADL 220394. It also states that the driveway and utilities were installed in 1985 and that no other persons use or have need to use the driveway or utilities. The

3

application dated October 24, 1984 for right-of-way permit shows the petitioner requesting a public yearlong right of way. The application was presented to the KPB Planning Commission on January 21, 1985. At the time the Borough had selected the lands in question as part of their municipal entitlement. The Planning Commission's recommendation was to approve the public right of way permit of not less than 30 feet in width, adding the clause that the property be returned to the borough if it is not used. The motion passed unanimously.

Within the petition are notes from the DNR offices. On February 25, 1985 it was questioned if instead of public it should be private and if the application should be amended. The internal response was that the application did not need to be amended as they could still issue a private easement but that the borough should be allowed to comment on the discussion of issuing a private instead of public easement. The right of way application was brought back before the Planning Commission on March 11, 1985. Per the State's notes in the packet that would result in the only access to Government Lot 19 would be through state land selected by the KPB. Staff still recommended a public easement and that if a private permit was granted the borough would treat it like a lease and a yearly payment would be required. The commission upheld their request for a 30 foot wide public right of way by a motion that passed unanimously.

Petition to the State, Item 5 Reasons for Vacation Request states the applicant was unsure why the ADL was recorded multiple times. The recording on March 1, 2018, serial 2018-001832-0 KRD, was to index the location. By recording the permit, it would now be found during a title search. On August 10, 2018, serial 2018-007092-0 KRD, the permit was recorded again to correct the legal description. The original ADL was recorded again on December 13, 2018, serial 2018-011190-0 KRD. On July 14, 2020, serial 2020-006563-0 KRD, the permit was once again recorded. That recording outlines that the December 2018 recording was inadvertently recorded and it did not contain the corrections. The 2020 recording provided the correct description as well as explain the multiple recordings. This would explain the multiple recordings the petitioner is questioning.

The petitioners have submitted an overall development subdivision plat for the Planning Commission's benefit. A complete plat submittal has not been received. The proposed subdivision plat shows the following,

- Vacation of entire ADL 220394
- Vacation of Sara Jane Street (50 foot dedicated ROW per Rappe Park Subdivision Amended)
- Vacation of a portion of 30 foot wide Park Road (where fronting Lot 1 Rappe Park Subdivision Amended)
- Dedication of a 30 foot right of way to provide a 60 foot wide right of way where fronting Lot 2 and Lot 3 Rappe Park Subdivision Amended)
- Dedication of a 60 foot right of way from Park Road to Daniels Lake
- The combining of all lands owned by Lou Oliva and Stacey Oliva

This overall development subdivision plat will provide:

- legal dedicated 60 foot right of way access to all lots.
- 60 foot width for all right of ways.
- Access to the lake in exchange for the vacation of the right of way to the lake.
- A T-type turnaround, as opposed to a cul-de-sac, at the end of the road to provide an area where vehicles can turn around.

This overall development subdivision plat will require exceptions to:

KPB 20.30.030 (appropriate projection of all streets to provide reasonable means of ingress) and KPB 20.30.170 Block Length requirements.

These two sections of code are often combined into one exception request. To comply with these sections of code a ROW connection would be required between Park Road and Neighbors Road. This is to provide a continuous block and two points of legal access.

KPB 20.70 – Vacation Requirements.

<u>Platting staff comments</u>: Staff reviewed the vacation and all the items required by 20.70 were met, unless otherwise noted below:

20.70.050. Petition-Information required.

A. A recorded plat may not be altered or replatted except by the platting authority on petition of the

Ψ.

state, the borough, a public utility, or the owners of the majority of the land affected by the alteration or replat. A platted street may not be vacated, except on petition of the state, the borough, a public utility, or the owners of a majority of the land fronting the part of the street sought to be vacated. The petition shall be filed with the platting authority and shall be accompanied by a copy of the

B. Persons listed on the borough assessor's tax roll shall be deemed the legal owners for purposes of the vacation petition. The petition shall include a statement containing the reasons in support of the vacation and be accompanied by a minimum of three copies of a sketch clearly indicating the proposed vacation, submitted to the planning department at least 30 calendar days in advance of the meeting at which it will be considered. In cases where encroachments on public rights-of-way are in question, an as-built survey, sealed by a surveyor, is required showing the improvements, existing travelways, amount of encroachment, and any other submittal as requested by the planning commission. The burden of proof shall lie with the petitioner to support the vacation.

20.70.130. Vacation plat—Preparation, approval and recording. Upon approval of the vacation request by the planning commission and no veto by the city council or assembly, the applicant shall have a surveyor prepare and submit a plat including the entire area approved for vacation in conformance with KPB 20.10.080. Only the area approved for vacation by the assembly or council may be included on the plat. The final plat must be recorded within one year of the vacation consent in KPB 20.70.110.

Platting Staff Comments: If the vacation is approved with requirements that change property lines or require right of way dedication a subdivision plat will be required.

Staff recommendation: If approved, the applicant should work with the State and the Borough to complete a plat that will finalize the approved vacation.

20.70.140. Vacation resolution—easement. Upon approval of an easement vacation not associated with the vacation of a right-of-way or not requiring transfer of title or platting action, a vacation resolution may be adopted by the planning commission and recorded by the planning department within the time frame set out in the resolution to finalize the vacation. The petitioner is responsible for the recording fees.

Platting Staff Comments: If the vacation is approved with no additional requirements the State should determine the method they wish to remove the permit.

Staff recommendation: If approved, the applicant should work with the State and the Borough to complete a plat that will finalize the approved vacation.

20.70.150. Title to vacated area.

A. The title to the street or other public area vacated on a plat attaches to the lot or lands bordering on the area in equal proportions, except that if the area was originally dedicated by different persons, original boundary lines shall be adhered to so that the street area which lies on one side of the boundary line shall attach to the abutting property on that side, and the street area which lies on the other side of the boundary line shall attach to the property on that side. The portion of a vacated street which lies within the limits of a platted addition attaches to the lots of the platted addition bordering on the area. If a public square is vacated, the title to it vests in the city if it lies within the city and to the borough if it lies within the borough outside a city. If the property vacated is a lot or tract, title vests in the rightful owner.

Platting Staff Comments: The area being discussed is a public easement with the underlying property owned by the petitioner.

20.70.160. Partial vacation allowed. Where the planning commission finds that a right-of-way must be preserved, but determines there is excessive width for all intended uses within the right-of-way, the commission may approve a partial vacation of a right-of-way such that the width is reduced to the maximum necessary for the intended use. Such vacation shall conform to this title for the class of right-of-way involved except where the right-of-way is not intended to be used for vehicular purposes.

Platting Staff Comments: KPB standards require a 60 foot wide dedicated right of way.

Staff recommendation: All right of way dedication comply with the minimum width standard of 60 feet.

20.70.170. Vehicular Access. The planning commission shall not approve the vacation of a right-of-way unless an equal or superior right-of-way for vehicular access exists or will be provided in exchange. Where two or more access points are necessary for large vacant or semi-vacant areas of land, the commission shall consider density, use, projected development, and maintain sufficient rights-of-way to serve potential

use.

Platting Staff Comments: The petitioners own multiple lots _{SU}rrounding the proposed vacation. They have constructed a new access from Neighbors Road, a borough maintained roadway. While this does provide them additional access as owners, staff has reviewed and notes that the access is still going through multiple lots. To state that equal or superior access to their property has been given does not eliminate the need for all lots to have adequate legal access. The vacation of the 30 foot wide ADL will result in a 30 foot wide right of way, Park Road, when requirements are for 60 foot width. The ADL and Park Road also lead to a 50 foot wide right of way, Sara Jane Street. Sara Jane Street currently provides access to Daniels Lake.

20.70.180. Other access. Other lawful uses that exist or are feasible for the right-of-way shall be considered when evaluating a vacation request. When such uses exist or could exist within rights-of-way which are not suited for general road use, the commission shall not approve the vacation request, unless it can be demonstrated that equal or superior access is or will be available. The planning commission shall consider whether alternate uses present public safety issues which support approval of the vacation.

Platting Staff Comments: ADL 220394 provides access to Sara Jane Street. Sara Jane Street is affected by a low wet area but may provide pedestrian access to Daniels Lake.

20.70.190. Utility provisions. All existing and future utility requirements shall be considered when evaluating a vacation request. Rights-of-way which are utilized by a public utility or which logically would be required by a public utility shall not be vacated, unless it can be demonstrated that equal or superior access is or will be available. Where an easement would satisfactorily serve the utility interests, and no other public need for the right-of-way exists, the commission may approve the vacation and require that a public utility easement be granted in place of the right-of-way.

Platting Staff Comments: It has been stated that the ADL was for public right of way and public utilities. The petitioner states that utilities have been placed within ADL 220394. Reviews have been sent to the utility companies.

Staff recommendation: Petitioner should work with the utility companies and grant any easements requested by the providers.

20.70.200. Waterfront access provisions. A right-of-way which serves to provide access to public waters shall not be vacated unless such a right-of-way is wholly impractical to all modes of transport including pedestrian or the use of such right-of-way causes damage to the right-of-way, adjacent properties, the waterbody or the watercourse, or threatens public safety which cannot otherwise be corrected and where such continued damage or threat would be contrary to the public interest.

Platting Staff Comments: The proposed vacation is not direct access to public waters but does provide access to Sara Jane Street which is legal access to Daniels Lake. Previously the petitioners offered to dedicate a new access to the lake in exchange for the vacation of Sara Jane Street.

20.70.210. Other public areas. Dedications of land for use other than rights-of-way, which are considered for vacation, shall be approved only when it is in the public interest. The commission shall consider the intended purpose of the area, and any future uses of the area when making a decision. When a legitimate public purpose is or would be served by use of the area proposed for vacation, the commission shall not approve the vacation, unless the ownership of the land by the city or borough in a form other than dedicated would adequately serve the intended use.

20.30.220. Section line easement vacations. Section line easement vacation petitions must comply with the requirements of KPB 20.70.040, 20.70.050 and 20.70.060. A fee is required in compliance with KPB 20.70.060. Public hearing and notice must comply with the requirements of KPB 20.70.070, 20.70.080, 20.70.100, 20.70.110 and 20.70.120. The mail notice required in KPB 20.70.090 may be by regular mail. Publication on the planning commission agenda, advertised once in local papers, posted in public areas and on the borough website prior to the meeting will satisfy the publishing requirements. The petitioner is responsible for all submittals required by the State of Alaska Department of Natural Resources (DNR) in compliance with their procedures. The petition must be reviewed and approved by the planning commission but final authority for approval and platting of the vacation rests with DNR. The petitioner is responsible for coordination with DNR and submittals to DNR.

Platting Staff Comments: While this is not a section line easement it does fall under DNR jurisdiction and will be subject to DNR review.

STAFF RECOMMENDATION: Based on the above means of evaluating public necessity established by KPB 20.70, the merits of the proposed vacations, and staff comments, staff recommends <u>approval of the</u> vacations as petitioned subject to providing a matching 30 foot right of way dedication for Park Road by <u>subdivision plat</u>, the recommendation is also subject to:

- 1. Consent by KPB Assembly.
- 2. Compliance with the requirements for preliminary plats per Chapter 20 of the KPB Code.
- 3. Grant utility easements requested by the utility providers.
- 4. Submittal of a final plat within a timeframe such that the plat can be recorded within four years of vacation consent (KPB 20.70.130).

KPB 20.70.110:

A vacation of a street right-of-way, public area, or public easement within the borough outside of the limits of cities may not be made without the consent of the borough assembly.

The assembly shall have 30 calendar days from the date of approval in which to veto the planning commission decision. If no veto is received by the planning director within the specified period, the borough shall be considered to have given consent to the vacation.

KPB 20.70.120:

- A. Denial of a vacation petition is a final act for which no further consideration shall be given by the Kenai Peninsula Borough.
- B. Upon denial by the planning commission, no reapplication or petition concerning the same vacation may be filed within one calendar year of the date of the final denial action except in the case where new evidence or circumstances exist that were not available or present when the original petition was filed.

KPB 20.70.130: THE FINAL PLAT MUST BE RECORDED WITHIN FOUR YEARS OF THE VACATION CONSENT IN KPB 20.70.110.

END OF STAFF REPORT

Chair Martin opened the item for public comment.

Stan McLane, P.O. Box 468, Soldotna, AK 99669: Mr. McLane is the surveyor on this project. This ADL easement was requested by the Olivas years ago to provide access to their property. The Olivas have submitted with this request a conceptual drawing of their plans for re-platting all their properties into one tract. Mr. McLane noted there had been public comment made in the past regarding access issues. This vacation request will not limit anyone's access to his or her properties or access to Daniel's Lake. In particular, he noted this vacation does not affect the West's (neighbors of the Olivas) driveway. He stated the Olivas agreed with the findings in the staff report, and would ask that the commission approve the vacation request.

Seeing and hearing no one else from the public wishing to comment, Chair Martin closed public comment and opened discussion among the Commission.

MOTION: Commissioner Gillham moved, seconded by Commissioner Chesser to approve the vacation as petitioned, subject to providing a matching 30-foot right-of-way dedication for Park Road by subdivision plat, based on the means of evaluating public necessity established by KPB 20.70, subject to staff recommendations and compliance with borough code.

Hearing no objection or further discussion, the motion was carried by the following vote:

MOTION PASSED BY UNANIMOUS VOTE:

Yes	9	No	0	Absent	2				
Yes	Bent	z, Brantl	ey, Ca	rluccio, Ch	nesser				
No									
Absent	Ecklund, Ruffner								



Planning Department

144 N. Binkley Street, Soldotna, Alaska 99669 * (907) 714-2200 * (907) 714-2378 Fax

Planning Commission

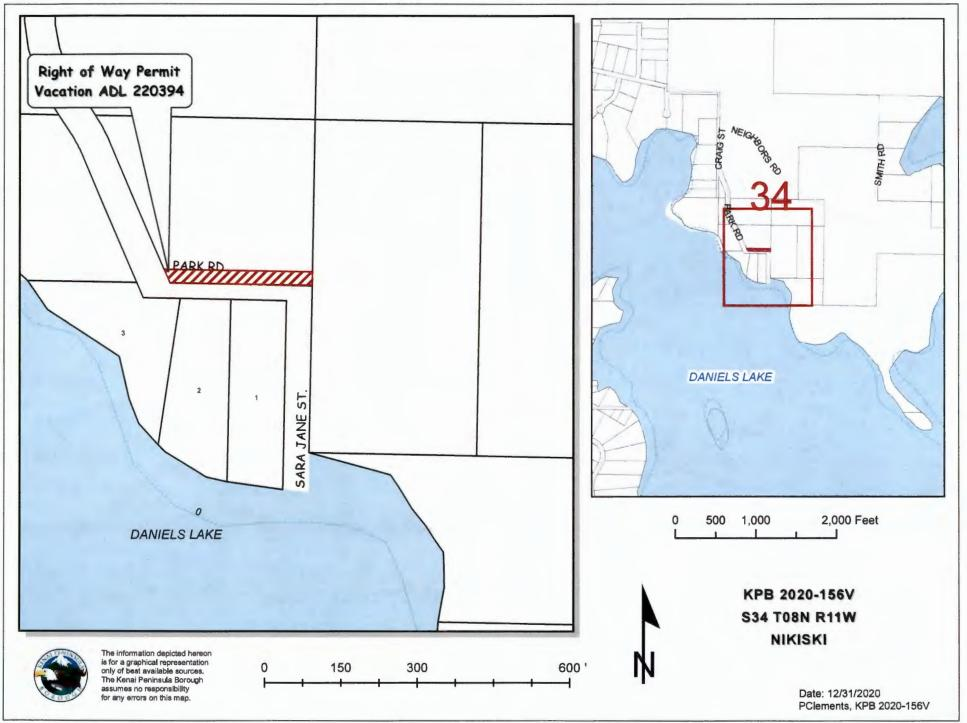
Meeting Packet

February 8, 2021 7:30 p.m.

KENAI PENINSULA BOROUGH ASSEMBLY CHAMBERS 144 NORTH BINKLEY ST. SOLDOTNA, ALASKA 99669

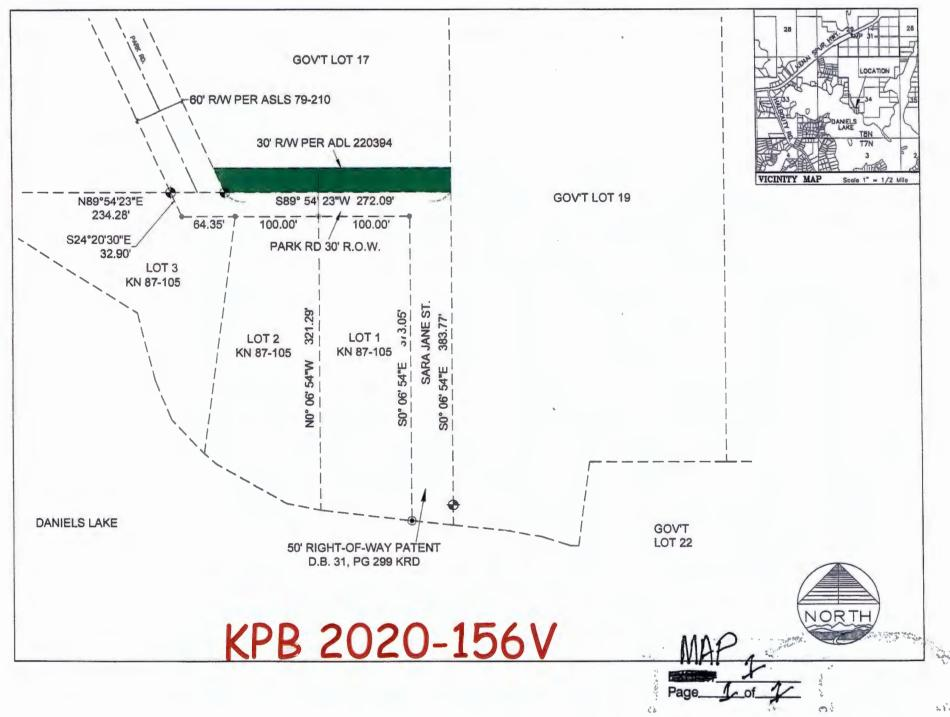
E. NEW BUSINESS

2. Vacate 30' by 273' right of way permit ADL 220394 adjoining the south boundary of Government Lot 17, Section 34, Township 8 North, Range 11 West as dedicated on ADL 220394. The right-of-way being vacated is developed and located within the NE1/4 SW1/4 of Section 34, Township 8 North, Range 11 West, Seward Meridian, Alaska, within the Kenai Peninsula Borough. KPB File 2020-156V. Nikiski Area





Page 137 of 262



Page 138 of 262

AGENDA ITEM E. PUBLIC HEARINGS

2. Vacate a 30' by 273' right of way permit ADL 220394 adjoining the south boundary of Government Lot 17 within Section 34 Township 8 North Range 11 West

STAFF REPORT

PC Meeting: February 8, 2021

<u>Purpose as stated in petition</u>: On 9/25/1996, the State conveyed GL 17 to the Alaska Mental Health Trust Authority ("AMHTA") as Mental Health Trust Land. This conveyance terminated ROW Permit ADL 220394 in accordance with its terms and conditions. However, petitioners discovered that DNR recorded ROW Permit ADL 220394 in 2018 through 2020, three times, for reasons unknown to the petitioners.

The petitioners purchased GL 17, containing ROW Permit ADL 220394, from the AMHTA, and the deed was recorded on 8/30/2019. Since then, the petitioners have been moving forward with their property development plans.

Petitioners and their business now own property on all sides of the ROW Permit ADL 220394 area: GL 17, GL 19, and Lot 1 Rappe Park Subdivision. The petitioners continue to use the land in ROW Permit ADL 220394 as their private driveway, which they constructed in 1985, and which no one else uses or needs to use. ROW Permit ADL 220394 has terminated in accordance with its terms and conditions.

To make sure that there is no confusion about the petitioners' property rights in GL 17, the petitioners request to vacate ROW Permit ADL 220394 in order to clear DNR recordings related to ROW Permit ADL 220394, which encumber their title to GL 17. The only development under ROW Permit ADL 220394 was the petitioners' driveway and utilities, as it dead-ends at petitioners' property, GL 19. It is highly unlikely that the State will use public funds to construct a public road in the ADL 220394 area, which road could be at most 30' wide and less than 300' in length, and would terminate at the property line of the petitioners' GL 19.

Vacation of ROW Permit ADL 220394 should also terminate a multi-year conflict with neighbors Jeffrey and Bonnie West, who own lots 2 and 3, Rappe Park Subdivision – at least with respect to their recent complaints about the Olivas' use of ROW Permit ADL 220394.

The Wests' complaints against the Olivas began when the Wests were the unsuccessful bidders in competition with the Olivas to buy surrounding AMHTA property, including GL 17. The Wests have other public and private access to their two Rappe Subdivision lots through: (1) original Park Road, which crosses GL 17, as shown in ASLS 79-210, and which dead ends at platted Craig Drive shown on Plat 86-219; (2) platted Craig Drive, renamed Park Road ("Park Road Extension"), which the Wests' cross over from their residence to access original Park Road; and (3) the original road to Daniels Lake from the end of original Park Road through the Wests' property, as shown on ASLS 79-210, which the Wests' currently use as a driveway(s). Original Park Road was and is currently maintained by the Kenai Peninsula Borough; Borough maintenance ends at Craig Drive/Park Road Extension.

Petitioners: Louis F. Oliva Jr. and Stacy A. Oliva, of Nikiski, AK

<u>Notification</u>: Public notice appeared in the January 28, 2021 issue of the Peninsula Clarion as a separate ad. The public hearing notice was published in the February 4, 2021 issue of the Peninsula Clarion as part of the Commission's tentative agenda.

3 certified mailings were sent to owners of property within 300 feet of the proposed vacation as well as 1 certified mailing to the applicants' attorney. Zero receipts had been returned when the staff report was prepared.

Public hearing notices were sent by regular mail to 2 owners within 600 feet of the proposed vacation.

15 public hearing notices were emailed to agencies and interested parties as shown below;

State of Alaska Dept. of Fish and Game State of Alaska DNR State of Alaska DOT (6) State of Alaska DNR Forestry Emergency Services of Nikiski Fire Service Nikiski Community Council Alaska Communication Systems (ACS) ENSTAR Natural Gas General Communications Inc, (GCI) Homer Electric Association (HEA)

Public hearing notices were made available to 5 KPB staff/Departments (Addressing, Code Compliance, Planner, Roads Dept., River Center) via a shared database.

Notices were mailed to the Nikiski Post Office and Nikiski Community Library with a request to be posted in public locations.

The notice and maps were posted on the Borough bulletin board and Planning Department public hearing notice web site.

Comments Received:

ACS: Not available when the staff report was prepared.

ENSTAR: No comments or recommendations.

Homer Electric Association: No comments.

KPB Addressing: Not available when the staff report was prepared.

KPB Planning: Not available when the staff report was prepared.

KPB River Center: Not within a flood hazard area. Not within an Anadromous Waters Habitat Protection District.

KPB Roads Department: The legal Department notified the property owner and the RSA (9/15/2017) that ADL 220394 is a state-managed public right-of-way. The RSA has no objection.

State Parks: No comments.

<u>Staff Discussion</u>: A completed petition was received on January 15, 2021 for the vacation of ROW Permit ADL 220394. Please note that this ADL easement had been previously considered by the Planning Commission on October 26, 2020 as part of a petition to vacate a combination of right-of-ways, patent right of way easements, and ADL easements in conjunction with new right of way dedications. That petition was denied by majority vote.

This current petition is only for the vacation of ROW Permit ADL 220394. Review of this new application within one year is allowable as it is not the same as the previous petition and the applicant is applying with the State to vacate ROW Permit ADL 220394. The applicant stated that they should not have included the ADL in their original petition since the State has jurisdiction over the ADL.

Per the submittal, the applicants request that the Planning Commission either:

- a) Decline to consider the petition on the grounds that ROW Permit ADL 220394 is unplatted, under 11 AAC 51.065(c); or
- b) Do not object to State of Alaska approval of the Petition to vacate ROW Permit ADL 220394.

11 AAC 51.065(c) states

"If a municipal platting authority declines to consider the petition in accordance with the procedures set out in AS 29.40.120 - 29.40.150, on the grounds that the public easement is unplatted or is an R.S. 2477 right-of-way, the department will give notice of the petition in a newspaper of general circulation in the vicinity of the public easement and provide a comment period of at least 30 days. The petitioner shall reimburse the department for the costs of notice."

The procedures as set out in AS 29.40.120 - 29.40.150 are as follows:

"Sec. 29.40.120. Alteration or replat petition.

A recorded plat may not be altered or replatted except by the platting authority on petition of the state, the borough, a public utility, or the owners of a majority of the land affected by the alteration or replat. A platted street may not be vacated, except on petition of the state, the borough, a public utility, or owners of a majority of the land fronting the part of the street sought to be vacated. The petition shall be filed with the platting authority and shall be accompanied by a copy of the existing plat showing the proposed alteration or replat.

Sec. 29.40.130. Notice of hearing.

The platting authority shall fix a time for a hearing on an alteration or replat petition that may not be more than 60 days after the petition is filed. Notice shall be published by the platting authority stating when and by whom the petition was filed, its purpose, and the time and place of the hearing. The notice must generally describe the alteration or replat sought. The platting authority shall also mail a copy of the notice to each affected property owner who did not sign the petition.

Sec. 29.40.140. Hearing and determination.

(a) The platting authority shall consider the alteration or replat petition at a hearing and make its decision on the merits of the proposal.

(b) Vacation of a city street may not be made without the consent of the council. Vacation of a street in the borough area outside all cities may not be made without the consent of the assembly. The governing body shall have 30 days from the decision of the platting authority in which to veto a vacation of a street. If no veto is received by the platting authority within the 30-day period, consent is considered to have been given to the vacation.

Sec. 29.40.150. Recording.

If the alteration or replat is approved, the revised plat shall be acknowledged, filed, and recorded in accordance with AS 40.15.010 40.15.020."

Per state statute, the Planning Commission does have the authority to decline comment to the state. The Planning Commission also has the ability to review the petition to vacate the ROW Permit and provide a recommendation to the State of Alaska DNR. Staff feels that the review and decision of the KPB Planning Commission is valuable and provides a venue where public comments can be provided and discussions can be held. **Staff recommends** that the Planning Commission review the proposed vacation and provide comments and recommendations to the State of Alaska DNR.

Per the letter dated December 28, 2020 to the Planning Direct (Kenai Peninsula Borough Submittal Letter), "Borough Code, KPB 20.70.220, currently covers a petition to the State to vacate a section line easement, but there is nothing in Borough Code regarding the vacation of a State of Alaska rightof-way permit; so it is not clear what the Borough process is for consideration under 11 AAC 51.065."

11 AAC 51.065 regards the Vacation of Easements. Kenai Peninsula Borough code does not specifically address an application to vacate an ADL ROW permit. Kenai Peninsula Borough Code Chapter 20.70 – Vacation Requirement outlines how to evaluate vacations for public rights-of-way and other public areas, including rights-of-way under State jurisdiction.

In reviewing this concern staff conclude that ADL 220394 is a public right of way based on the following,

- ADL 220394 application for right of way permit shows that Lou Oliva requested a right of way for public yearlong use. (See application for right of way permit ADL 220394 dated Oct. 24, 1984)
- The Kenai Peninsula Borough Planning Commission met on January 21, 1985 and considered the right-of-way application ADL 220394. The Commission voiced non-objection to the issuance of a 30 ft. wide <u>public</u> right-of-way permit. (See letter from KPB Land Management Officer dated January 22, 1985)
- The Kenai Peninsula Borough Planning Commission met on March 11, 1985 to again review rightof-way application – ADL 220394. The Commission reaffirmed its action from the January 21, 1985 meeting to recommend a 30 ft. wide <u>public</u> access and utility easement. (See letter from KPB Land Management Officer dated March 12, 1985)
- ADL 220394 states that the State of Alaska DNR is the grantor and Southcentral District, Division of Land and Water, acting as representative of and on behalf of the <u>public</u> is the permittee. (See ADL 220394 right of way permit)
- ADL 220394 states that the permit is for a <u>public</u> road and <u>public</u> utilities access. (See ADL 220394 right of way permit)

KPB staff has reviewed this request like any other public right of way vacation by following the requirements of state statutes and Kenai Peninsula Borough Code 20.70. The Planning Commission's decision will be forwarded to the Kenai Peninsula Borough Assembly as outlined in 20.70.110 where the Assembly can either uphold or veto the Planning Commission recommendation.

Final decision rests with the State of Alaska. The State of Alaska DNR website lists 'Alaska Division of Lands (ADL) right of way, as one of the easements that require DNR approval. The Planning Commission may make recommendations to approve or deny the vacation, but the State of Alaska will have the final decision to vacate the ADL ROW permit.

The petition states that the ROW Permit ADL 220394 terminated on September 25, 1996 when Government Lot 17 transferred ownership to Alaska Mental Health Trust Authority as it was transferred without a contract. ADL 220394 does state that if it was sold under contract it would be subject to the permit. It does not state that any other conveyance would terminate the permit. The land was transferred to Alaska Mental Health Trust Authority as part of a settlement. Per 11 AAC 51.010(d)

"Unless it is vacated, a public easement is a valid existing right, even if the land subject to the easement is conveyed by or was never owned by the state."

The review is based on the decision the permit did not terminate with the transfer of title.

Petition to the State, Item 4 - Original Purpose, explains that the petitioner applied for a driveway permit to cross Government Lot 17 to access his property, Government Lot 19 and the petitioner was not aware that the state was then going to issue the ROW Permit ADL 220394. It also states that the driveway and utilities were installed in 1985 and that no other persons use or have need to use the driveway or utilities. The application dated October 24, 1984 for right-of-way permit shows the petitioner requesting a public yearlong right of way. The application was presented to the KPB Planning Commission on January 21, 1985. At the time the Borough had selected the lands in question as part of their municipal entitlement. The Planning Commission's recommendation was to approve the public right of way permit of not less than 30 feet in width, adding the clause that the property be returned to the borough if it is not used. The motion passed unanimously.

Within the petition are notes from the DNR offices. On February 25, 1985 it was questioned if instead of public it should be private and if the application should be amended. The internal response was that the application did not need to be amended as they could still issue a private easement but that the borough should be allowed to comment on the discussion of issuing a private instead of public easement. The right of way application was brought back before the Planning Commission on March 11, 1985. Per the State's notes in the packet that would result in the only access to Government Lot 19 would be through state land selected by the KPB. Staff still recommended a public easement and that if a private permit was granted the borough would treat it like a lease and a yearly payment would be required. The commission upheld their request for a 30 foot wide public right of way by a motion that passed unanimously.

Page 4 of 8

Petition to the State, Item 5 Reasons for Vacation Request states the applicant was unsure why the ADL was recorded multiple times. The recording on March 1, 2018, serial 2018-001832-0 KRD, was to index the location. By recording the permit, it would now be found during a title search. On August 10, 2018, serial 2018-007092-0 KRD, the permit was recorded again to correct the legal description. The original ADL was recorded again on December 13, 2018, serial 2018-011190-0 KRD. On July 14, 2020, serial 2020-006563-0 KRD, the permit was once again recorded. That recording outlines that the December 2018 recording was inadvertently recorded and it did not contain the corrections. The 2020 recording provided the correct description as well as explain the multiple recordings. This would explain the multiple recordings the petitioner is questioning.

The petitioners have submitted an overall development subdivision plat for the Planning Commission's benefit. A complete plat submittal has not been received. The proposed subdivision plat shows the following,

- Vacation of entire ADL 220394
- Vacation of Sara Jane Street (50 foot dedicated ROW per Rappe Park Subdivision Amended)
- Vacation of a portion of 30 foot wide Park Road (where fronting Lot 1 Rappe Park Subdivision Amended)
- Dedication of a 30 foot right of way to provide a 60 foot wide right of way where fronting Lot 2 and Lot 3 Rappe Park Subdivision Amended)
- Dedication of a 60 foot right of way from Park Road to Daniels Lake
- The combining of all lands owned by Lou Oliva and Stacey Oliva

This overall development subdivision plat will provide:

- legal dedicated 60 foot right of way access to all lots.
- 60 foot width for all right of ways.
- Access to the lake in exchange for the vacation of the right of way to the lake.
- A T-type turnaround, as opposed to a cul-de-sac, at the end of the road to provide an area where vehicles can turn around.

This overall development subdivision plat will require exceptions to:

 KPB 20.30.030 (appropriate projection of all streets to provide reasonable means of ingress) and KPB 20.30.170 Block Length requirements.

These two sections of code are often combined into one exception request. To comply with these sections of code a ROW connection would be required between Park Road and Neighbors Road. This is to provide a continuous block and two points of legal access.

KPB 20.70 - Vacation Requirements.

<u>Platting staff comments</u>: Staff reviewed the vacation and all the items required by 20.70 were met, unless otherwise noted below:

20.70.050. Petition—Information required.

- A. A recorded plat may not be altered or replatted except by the platting authority on petition of the state, the borough, a public utility, or the owners of the majority of the land affected by the alteration or replat. A platted street may not be vacated, except on petition of the state, the borough, a public utility, or the owners of a majority of the land fronting the part of the street sought to be vacated. The petition shall be filed with the platting authority and shall be accompanied by a copy of the
- B. Persons listed on the borough assessor's tax roll shall be deemed the legal owners for purposes of the vacation petition. The petition shall include a statement containing the reasons in support of the vacation and be accompanied by a minimum of three copies of a sketch clearly indicating the proposed vacation, submitted to the planning department at least 30 calendar days in advance of the meeting at which it will be considered. In cases where encroachments on public rights-of-way are in question, an as-built survey, sealed by a surveyor, is required showing the improvements, existing travelways, amount of encroachment, and any other submittal as requested

Page 5 of 8

by the planning commission. The burden of proof shall lie with the petitioner to support the vacation.

20.70.130. Vacation plat—Preparation, approval and recording. Upon approval of the vacation request by the planning commission and no veto by the city council or assembly, the applicant shall have a surveyor prepare and submit a plat including the entire area approved for vacation in conformance with KPB 20.10.080. Only the area approved for vacation by the assembly or council may be included on the plat. The final plat must be recorded within one year of the vacation consent in KPB 20.70.110.

Platting Staff Comments: If the vacation is approved with requirements that change property lines or require right of way dedication a subdivision plat will be required.

Staff recommendation: If approved, the applicant should work with the State and the Borough to complete a plat that will finalize the approved vacation.

20.70.140. Vacation resolution—easement. Upon approval of an easement vacation not associated with the vacation of a right-of-way or not requiring transfer of title or platting action, a vacation resolution may be adopted by the planning commission and recorded by the planning department within the time frame set out in the resolution to finalize the vacation. The petitioner is responsible for the recording fees.

Platting Staff Comments: If the vacation is approved with no additional requirements the State should determine the method they wish to remove the permit.

Staff recommendation: If approved, the applicant should work with the State and the Borough to complete a plat that will finalize the approved vacation.

20.70.150. Title to vacated area.

A. The title to the street or other public area vacated on a plat attaches to the lot or lands bordering on the area in equal proportions, except that if the area was originally dedicated by different persons, original boundary lines shall be adhered to so that the street area which lies on one side of the boundary line shall attach to the abutting property on that side, and the street area which lies on the other side of the boundary line shall attach to the property on that side. The portion of a vacated street which lies within the limits of a platted addition attaches to the lots of the platted addition bordering on the area. If a public square is vacated, the title to it vests in the city if it lies within the city and to the borough if it lies within the borough outside a city. If the property vacated is a lot or tract, title vests in the rightful owner.

Platting Staff Comments: The area being discussed is a public easement with the underlying property owned by the petitioner.

20.70.160. Partial vacation allowed. Where the planning commission finds that a right-of-way must be preserved, but determines there is excessive width for all intended uses within the right-of-way, the commission may approve a partial vacation of a right-of-way such that the width is reduced to the maximum necessary for the intended use. Such vacation shall conform to this title for the class of right-of-way involved except where the right-of-way is not intended to be used for vehicular purposes.

Platting Staff Comments: KPB standards require a 60 foot wide dedicated right of way.

Staff recommendation: All right of way dedication comply with the minimum width standard of 60 feet.

20.70.170. Vehicular Access. The planning commission shall not approve the vacation of a right-of-way unless an equal or superior right-of-way for vehicular access exists or will be provided in exchange. Where two or more access points are necessary for large vacant or semi-vacant areas of land, the commission shall consider density, use, projected development, and maintain sufficient rights-of-way to serve potential use.

Platting Staff Comments: The petitioners own multiple lots surrounding the proposed vacation. They have constructed a new access from Neighbors Road, a borough maintained roadway. While this does provide them additional access as owners, staff has reviewed and notes that the access is still going through multiple lots. To state that equal or superior access to their property has been given does not eliminate the need for all lots to have adequate legal access. The vacation of the 30 foot wide ADL will result in a 30 foot wide right of way, Park Road, when requirements are for 60 foot width. The ADL and Park Road also lead

Page 6 of 8

to a 50 foot wide right of way, Sara Jane Street. Sara Jane Street currently provides access to Daniels Lake.

20.70.180. Other access. Other lawful uses that exist or are feasible for the right-of-way shall be considered when evaluating a vacation request. When such uses exist or could exist within rights-of-way which are not suited for general road use, the commission shall not approve the vacation request, unless it can be demonstrated that equal or superior access is or will be available. The planning commission shall consider whether alternate uses present public safety issues which support approval of the vacation.

Platting Staff Comments: ADL 220394 provides access to Sara Jane Street. Sara Jane Street is affected by a low wet area but may provide pedestrian access to Daniels Lake.

20.70.190. Utility provisions. All existing and future utility requirements shall be considered when evaluating a vacation request. Rights-of-way which are utilized by a public utility or which logically would be required by a public utility shall not be vacated, unless it can be demonstrated that equal or superior access is or will be available. Where an easement would satisfactorily serve the utility interests, and no other public need for the right-of-way exists, the commission may approve the vacation and require that a public utility easement be granted in place of the right-of-way.

Platting Staff Comments: It has been stated that the ADL was for public right of way and public utilities. The petitioner states that utilities have been placed within ADL 220394. Reviews have been sent to the utility companies.

Staff recommendation: Petitioner should work with the utility companies and grant any easements requested by the providers.

20.70.200. Waterfront access provisions. A right-of-way which serves to provide access to public waters shall not be vacated unless such a right-of-way is wholly impractical to all modes of transport including pedestrian or the use of such right-of-way causes damage to the right-of-way, adjacent properties, the waterbody or the watercourse, or threatens public safety which cannot otherwise be corrected and where such continued damage or threat would be contrary to the public interest.

Platting Staff Comments: The proposed vacation is not direct access to public waters but does provide access to Sara Jane Street which is legal access to Daniels Lake. Previously the petitioners offered to dedicate a new access to the lake in exchange for the vacation of Sara Jane Street.

20.70.210. Other public areas. Dedications of land for use other than rights-of-way, which are considered for vacation, shall be approved only when it is in the public interest. The commission shall consider the intended purpose of the area, and any future uses of the area when making a decision. When a legitimate public purpose is or would be served by use of the area proposed for vacation, the commission shall not approve the vacation, unless the ownership of the land by the city or borough in a form other than dedicated would adequately serve the intended use.

20.30.220. Section line easement vacations. Section line easement vacation petitions must comply with the requirements of KPB 20.70.040, 20.70.050 and 20.70.060. A fee is required in compliance with KPB 20.70.060. Public hearing and notice must comply with the requirements of KPB 20.70.070, 20.70.080, 20.70.100, 20.70.110 and 20.70.120. The mail notice required in KPB 20.70.090 may be by regular mail. Publication on the planning commission agenda, advertised once in local papers, posted in public areas and on the borough website prior to the meeting will satisfy the publishing requirements. The petitioner is responsible for all submittals required by the State of Alaska Department of Natural Resources (DNR) in compliance with their procedures. The petition must be reviewed and approved by the planning commission but final authority for approval and platting of the vacation rests with DNR. The petitioner is responsible for coordination with DNR and submittals to DNR.

Platting Staff Comments: While this is not a section line easement it does fall under DNR jurisdiction and will be subject to DNR review.

STAFF RECOMMENDATION: Based on the above means of evaluating public necessity established by KPB 20.70, the merits of the proposed vacations, and staff comments, staff recommends <u>approval of the</u>

vacations as petitioned subject to providing a matching 30 foot right of way dedication for Park Road by subdivision plat, the recommendation is also subject to:

- 1. Consent by KPB Assembly.
- 2. Compliance with the requirements for preliminary plats per Chapter 20 of the KPB Code.
- 3. Grant utility easements requested by the utility providers.
- 4. Submittal of a final plat within a timeframe such that the plat can be recorded within four years of vacation consent (KPB 20.70.130).

KPB 20.70.110:

A vacation of a street right-of-way, public area, or public easement within the borough outside of the limits of cities may not be made without the consent of the borough assembly.

The assembly shall have 30 calendar days from the date of approval in which to veto the planning commission decision. If no veto is received by the planning director within the specified period, the borough shall be considered to have given consent to the vacation.

KPB 20.70.120:

- A. Denial of a vacation petition is a final act for which no further consideration shall be given by the Kenai Peninsula Borough.
- B. Upon denial by the planning commission, no reapplication or petition concerning the same vacation may be filed within one calendar year of the date of the final denial action except in the case where new evidence or circumstances exist that were not available or present when the original petition was filed.

KPB 20.70.130:

THE FINAL PLAT MUST BE RECORDED WITHIN FOUR YEARS OF THE VACATION CONSENT IN KPB 20.70.110.

END OF STAFF REPORT







The information depicted hereon is for a graphical representation only of best available sources. The Kenai Peninsula Borough assumes no responsibility for any errors on this map.

Aerial View

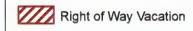
0

H

25

50 100 ' +--+++

N



PClements, KPB 2020-156V Date: 12/31/2020 Imagery Anadromous 2014

ADL 220394 RIGHT OF WAY PERMIT



Recording Cover Sheet

This document may have been recorded at a previous time, and if so, the prior recording date takes precedence.

Please record this cover sheet as the first page of the document. The document should be indexed as follows:

RECORDING DISTRICT:

: Kenai Easement

FILE TYPE/NUMBER:

DOCUMENT TITLE:

ADL 220394

GRANTOR:

- 1. State of Alaska
- 2. Department of Natural Resources
- 3. Division of Lands
- 4. Division of Mining, Land and Water

GRANTEE:

- 1. State of Alaska
- 2. Department of Natural Resources
- 3. Division of Lands
- 4. Division of Mining, Land and Water

AFTER RECORDING RETURN TO:

Department of Natural Resources DNR Division of Mining, Land & Water Southcentral Region Land Office Easement Unit, Attn: Recording Project 550 W. 7th Avenue, Suite 900C Anchorage, AK 99501-3579

STATE BUSINESS NO CHARGE

LEGAL DESCRIPTION:

Index document according to location index and legal description listed on page(s) 1 and 3.

STATE OF ALASKA DEPARTMENT OF NATURAL RESOURCES DIVISION OF LAND AND WATER MANAGEMENT

ADL No. 220394

RIGHT-OF-WAY PERMIT

THIS AGREEMENT made and entered into this 5th day of September, 1985, by and between the STATE OF ALASKA, acting by and through the Department of Natural Resources, Division of Land and Water Management, hereinafter referred to as the grantor and Southcentral District, Division of Land and Water Management, acting as representative of and on behalf of the public hereinafter referred to as the permittee.

WITNESSETH, that in accordance with the provisions of Sec. 38.05.850, A.S. and the rules and regulations promulgated thereunder, the permittee having filed an application for a right-of-way for: public road and public utility access with the Division of Land and Water Management together with a map showing the definite location thereon of the line of right-of-way which the permittee has adopted and agrees to be the specific and definite location of the aforesaid right-of-way, and

WHEREAS, it is understood and agreed by the permittee herein that, as a condition to the granting of the right-of-way applied for, the land covered by said right-of-way shall be used for no purpose other than the location, construction, operation and maintenance of the said right-of-way over and across the following described State lands, to wit: a 30 foot by 273 foot right-of-way located within the Seward Meridian, Township 8 North, Range 11 West, Section 34: the North 1/2 of the South 1/2; also described on the attached legal description, containing 0.192 acres, more or less.

TO HAVE AND TO HOLD the same until the above described land shall no longer be used for the above-mentioned purpose and subject to conditions and reservations elsewhere set forth herein.

The as-built legal description revealing the right-of-way granted herein has been attached hereto and made a part hereof. See attachment Number 1.

In the event that the right-of-way granted shall in any manner conflict with or overlap a previously granted right-of-way the permittee herein shall use this right-of-way in such a manner as not to interfere with the peaceful use and enjoyment of the previously issued right-of-way and no improvements shall be constructed by the permittee herein upon the overlapping area unless the consent therefor has first been obtained from the permittee under the pre-existing right-of-way.

The permittee in the exercise of the rights and privileges granted by this indenture shall comply with all regulations now in effect or as hereafter established by the Division of Land and Water Management and all other Federal,

10-119 (72) Rev. 4/83

> Page 2 of 5 2018 - 011190 - 0

1

State or municipal laws, regulations or ordinances applicable to the area herein granted.

-2-

The permittee shall utilize the lands herein granted consistent with the purposes of the proposed use, as revealed by the application therefor, and shall maintain the premises in a neat and orderly manner and shall adopt and apply such safety measures as shall be necessary, proper and prudent with respect to the use to which the land is subjected.

The permittee shall take all reasonable precaution to prevent and suppress brush and forest fires. No material shall be disposed of by burning in open fire during the closed season unless a permit therefor has first been obtained from the agency empowered by law to issue such permits.

Any lands included in this permit which are sold under a contract to purchase shall be subject to this permit. Upon issuance of title to the purchaser, this permit shall remain in effect until its date of expiration.

In case the necessity for the right-of-way shall no longer exist, or the permittee should abandon or fail to use the same, then this permit shall be terminated by usual and customary easement vacation process with the Kenai Peninsula Borough.

The State of Alaska shall be forever wholly absolved from any liability for damages which might result to the permittee herein on account of this permit having been cancelled, forfeited or terminated prior to the expiration of the full time for which it was issued.

NOW THEREFORE, in accordance with the provisions of Sec. 38.05.850, A.S. and the rules and regulations promulgated thereunder and in accordance with the conditions heretofore set forth or attached hereto and made a part hereof, the permittee herein is hereby authorized to locate, construct, operate and maintain said right-of-way over and across the lands herein described.

IN WITNESS WHEREOF, the said grantor has caused these presents to be signed in duplicate and the permittee herein has hereunto affixed his signature on the day and year first above written.



STATE OF ALAS DEPARTMENT OF NATURAL RESOURCES Permittee: Richard A. LeFebvre Acting Southcentral Regional Manager Division of Land and Water Management UNITED STATES OF AMERICA))ss. State of Alaska This is to certify that on the 9 day of SEPTEMBER 1985 before me, personally appeared Richman A. LEFEBURE to be known and known by me to be the person named in and who executed said document and acknowledged voluntarily signing the same. IN TESTIMONY WHEREOF, I have hereunto set my hand and affixed my official seal, the day and year in this certificate first above written. The reliance dy dies ditte is & 1939 as officet copy as the same Notary Public in and for the State of Alaska a sars in the records of the My commission expires March 1989 ural Rasoun Grantor: Director Division of Land and Water Management UNITED STATES OF AMERICA))ss. State of Alaska ١ This is to certify that on the // day of before me, personally appeared Jun 3. However, Director to be known and known by me to be the person named in and who executed said document and

IN TESTIMONY WHEREOF, I have hereunto set my hand and affixed my official seal, the day and year in this certificate first above written.

acknowledged voluntarily signing the same.

Notary Public in and for the State of Alaska My commission expires March 10, 1989

Right-of-Way Permit, ADL 220394

Attachment 1

A parcel of land within the Kenai Peninsula Borough, Third Judicial District, Alaska more particularly described as follows:

Beginning at the Southeast corner of Government Lot Thirty-Five (35), Section Thirty-Four (34), Township Eight North (T8N), Range Eleven West (R11W), Seward Meridian, Alaska, said corner being established by Alaska State Land Survey Plat No. 80-71, Kenai Recording District, the true point of beginning and corner number one of this parcel.

Thence S89°54'41"W, 272.4 feet along the south line of Government Lot Thirty-Five (35) to an Alaska State Land Survey monument of the easterly boundary of a 60 foot right-of-way and corner number two.

Thence N24°20'14"W, 32.95 feet along the easterly boundary of the 60 foot right-of-way to corner number three.

Thence N89°54'41"E, 286.09 feet to the east boundary of Goverment Lot 35 and corner number four.

Then S0°06'54"E, 30.00 feet along the east boundary of Government Lot 35 to corner number one and the point of beginning.

Containing 0.192 acres more or less.

Basis of bearing is Alaska State Land Survey #79-210.



RECEIVED

DEC 3 0 2020

TO: Platting Authority Kenai Peninsula Borough 144 N. Binkley St. Soldotna, AK 99669

Borough Clerk's Office Kenai Peninsula Borcugh

SUBMISSION TO PLATTING AUTHORITY FOR CONSIDERATION OF PETITION TO STATE OF ALASKA TO VACATE A RIGHT OF WAY PERMIT [11 AAC 51.065]

1. We, the undersigned Petitioners, being the owners of the property described in Right-of-Way ("ROW") Permit ADL 220394, have filed a Petition for Right of Way Permit Vacation Within A Local Platting Authority ("Petition"), with the State of Alaska, Department of Natural Resources, Survey Section, 550 W 7th Avenue, Suite 650, Anchorage, AK 99501.

2. In the Petition, we requested the State of Alaska's vacation of ROW Permit ADL 220394. A copy of the Petition, together with a copy of Attachment A to Petition, *Maps*, a copy of Attachment B to Petition, *Petition Documents Table*, and copies of the records attached to Attachment B, are all attached to and submitted with this submission.

3. <u>Authority for filing with State</u>. The Petitioners filed their Petition with the State of Alaska under the authority of 11 AAC 51.065, if 11 AAC 51.065 applies to vacation of ROW Permit ADL 220394, and without waiving Petitioner's claim that ROW Permit ADL 220394 terminated on 9/25/1996 in accordance with its own terms and conditions when the State granted Government Lot 17 to the Alaska Mental Health Trust Authority without a contract to purchase.

4. <u>Authority for filing with Kenai Penisula Borough</u>. Under 11 AAC 51.065(b), a vacation petition must also be submitted to the platting authority for consideration, including notice and a public hearing, in accordance with the procedures set out in AS 29.40.120--.150, if the platting authority is established by a municipality, unless the platting authority, under 11 AAC 51.065(c), declines to consider the petition on the grounds that ROW Permit ADL 220394 is unplatted.

5. <u>Permit Location; Permit Unplatted</u>. The location of ROW Permit ADL 220394 is along the southern boundary of Petitioners' Government Lot 17 ("GL 17"), T8N R11W, S.M., as depicted on the map and ROW Permit ADL 220394 itself. ROW Permit ADL 220394 is unplatted, and is not a section line easement. See Attachment A to Petition, *Maps*, page 1; and Attachment B to Petition, *Petition Documents Table*, Document No. 8 listed on and attached to the *Petition Documents Table*.

6. <u>Other Information</u>. Other information submitted in the Petition includes information on the land ownership, the original purpose, the reasons for the vacation request, and a description of alternate rights-of-way. The records attached to Attachment B To Petition, *Petition Documents Table*, document the relevant history of the land ownership of GL 17, as well as other relevant land, including Government Lot 19 ("GL 19"), former Government Lot 18

-1-SUBMISSION

("GL 18") and its later subdivision into the three lots of Rappe Park Subdivision, Plat No. 86-219.

7. <u>Petitioners' Attorneys</u>. Attorneys for the Petitioners designated to receive service by mail or email are: Robert J. Molloy and Kristine A. Schmidt, Molloy Schmidt LLC, 110 S. Willow St., Suite 101, Kenai, AK 99601, (907) 283-7373 (Voice), bob@molloyschmidt.com.

8. <u>No Waiver</u>. By filing this application, Applicants do not waive their claim that ROW Permit ADL 220394 has terminated in accordance with its terms and conditions; or that AS 29.40.120-.150 and KPB 20.70 do not apply to this vacation because ADL 220394 is not a platted or dedicated right of way.

- 9. <u>Request</u>. The Applicants request that the Borough Platting Authority:
- (a) Decline to consider the petition on the grounds that ROW Permit ADL 220394 is unplatted, under 11 AAC 51.065(c); or
- (b) Do not object to State of Alaska approval of the Petition to vacate ROW Permit ADL 220394.

DATE:

LOUIS F. OLIVA, Jr., Applicant

LQUIS F. OLIVA, Jr., Applicant P.O. Box 8567 Nikiski, AK 99635 (907) 776-8656

DATE:

STACY A. OLIVA, Applicant P.O. Box 8567 Nikiski, AK 99635 (907) 776-8656

Huff, Scott

From:	Dubour, Adam J (DFG) <adam.dubour@alaska.gov></adam.dubour@alaska.gov>
Sent:	Thursday, January 28, 2021 3:24 PM
То:	Huff, Scott
Cc:	Clements, Peggy
Subject:	RE: <external-sender>RE: ROW VACATION REVIEW FOR FEBRUARY 8, 2021</external-sender>
	MEETING: ROW State Review Group, HEA, ACS, ENSTAR, GCI, NIKISKI COUNCIL, NIKISKI EMS

CAUTION: This email originated from outside of the KPB system. Please use caution when responding or providing information. Do not click on links or open attachments unless you recognize the sender, know the content is safe and were expecting the communication.

Scott,

Thanks, this is useful background information, particularly regarding the validity of the patent ROW easements in Lot 19. That's new information for me. As long as the 60' ROW to Daniels Lake will be dedicated on the subsequent platting action, ADF&G doesn't have any comments on this current preliminary plat.

Thank you for your time,

Adam

From: Huff, Scott <shuff@kpb.us> Sent: Thursday, January 28, 2021 8:24 AM To: Dubour, Adam J (DFG) <adam.dubour@alaska.gov> Cc: Clements, Peggy <PClements@kpb.us> Subject: RE: <EXTERNAL-SENDER>RE: ROW VACATION REVIEW FOR FEBRUARY 8, 2021 MEETING: ROW State Review Group, HEA, ACS, ENSTAR, GCI, NIKISKI COUNCIL, NIKISKI EMS

Adam,

Yes, the last request was denied. Since that time it has been determined that the patent ROW easements are common law right of ways where the offer for the ROW has not been accepted. Therefore Govt. Lot 19 is not subject to 50 foot right of ways on the east and west boundary. Also ADL 220394 is under state management and should not have been included in the previous submittal. With this new information the ROW vacation application is allowed to be revisited by the planning department.

KPB has not yet received a new application to vacate dedicated platted right of ways. The overall concept plan is showing the final goal for the land owners.

Scott

 From: Dubour, Adam J (DFG) [mailto:adam.dubour@alaska.gov]

 Sent: Wednesday. January 27, 2021 6:07 PM

 To: Huff, Scott<shuff@kpb.us>

 Cc: Clements, Peggy < PClements@kpb.us>

 Subject: RE: <EXTERNAL-SENDER>RE: ROW/ VACATION REVIEW FOR FEBRUARY 8, 2021 MEETING: ROW State Review

 Group, HEA, ACS, ENSTAR, GCI, NIKISKI COUNCIL, NIKISKI EMS

CAUTION: This email originated from outside of the KPB system. Please use caution when responding or providing information. Do not click on links or open attachments unless you recognize the sender, know the content is safe and were expecting the communication.

Hi Scott,

Oh interesting. Thanks for this info. I was under the impression that the last request (2020-059V) was denied by the planning commission. Was it subsequently approved after negotiations with the Olivas? Either way, I think as long as the 60' ROW from Park road to Daniels Lake will be dedicated, then ADF&G's concerns have mostly been addressed. I guess the only other question I had would be if there were any provisions regarding long-term maintenance responsibilities for the newly dedicated ROW to Daniels Lake? Other than that I don't think we'll have any further comments on the matter.

Thanks for your time.

Adam DuBour Habitat Biologist Access Defense Program Alaska Department of Fish and Game Division of Wildlife Conservation 333 Raspberry Road Anchorage, Alaska 99518 (907)267-2292* adam.dubour@alaska.gov

*Telecommuting, voice mails will be forwarded to email

From: Huff, Scott <<u>shuff@kpb.us</u>> Sent: Wednesday, January 27, 2021 4:26 PM To: Dubour, Adam J (DFG) <<u>adam.dubour@alaska.gov</u>> Cc: Clements, Peggy <<u>PClements@kpb.us</u>> Subject: RE: <EXTERNAL-SENDER>RE: ROW VACATION REVIEW FOR FEBRUARY 8, 2021 MEETING: ROW State Review Group, HEA, ACS, ENSTAR, GCI, NIKISKI COUNCIL, NIKISKI EMS

Adam,

After the petition was submitted KPB met with the applicants and their attorneys. A letter and an overall concept subdivision was submitted to show the final goal of the applicants. The letter and drawing are attached to this e-mail.

The overall conceptual drawing is showing the following

- Vacation of ADL 220394
- Vacation of Park Rd. ROW and Sara Jane Street where fronting Lot 1 Rappe Estates KN 87-105
- Dedication of 30 feet right of way to match the remaining portion of Park Road (same area as where ADL 220394 is being vacated)
- Dedication of a 60 foot right of way from Park Rd. to Daniels Lake. This ROW has already been improved with stairs constructed and dirt excavation to provide pedestrian access to the lake.)

I believe there are two driveways that have been constructed, one in the south 30 feet of Park Rd. and one in ADL 220394. I have been on site last fall (Sept./Oct.) and took pictures of this area. I do not believe that any changes have occurred since that time. The gate located in ADL 220394 (on the extension of Lot 1 and Lot 2 boundary) is probably still there.

The Planning Commission is not expected to ground truth this area but if I have the opportunity I will try to stop by the area to provide updated photos to the commissioners.

Let me know if you have any additional questions.

Scott

From: Clements, Peggy Sent: Wednesday, January 27, 2021 2:07 PM To: 'Dubour, Adam J (DFG)' <<u>adam.dubour@alaska.gov</u>>; Huff, Scott <<u>shuff@kpb.us</u>> Subject: RE: <EXTERNAL-SENDER>RE: ROW VACATION REVIEW FOR FEBRUARY 8, 2021 MEETING: ROW State Review Group, HEA, ACS, ENSTAR, GCI, NIKISKI COUNCIL, NIKISKI EMS

Hello Adam,

I am forwarding your question below to Scott Huff for comment.

Kind regards,

Peggy

From: Dubour, Adam J (DFG) [mailto:adam.dubour@alaska.gov] Sent: Wednesday, January 27, 2021 11:13 AM To: Clements, Peggy <<u>PClements@kpb.us</u>> Subject: <EXTERNAL-SENDER>RE: ROW VACATION REVIEW FOR FEBRUARY 8, 2021 MEETING: ROW State Review Group, HEA, ACS, ENSTAR, GCI, NIKISKI COUNCIL, NIKISKI EMS

CAUTION: This email originated from outside of the KPB system. Please use caution when responding or providing information. Do not click on links or open attachments unless you recognize the sender, know the content is safe and were expecting the communication.

Hi Peggy,

I was just hoping to check in on this ROW Vacation. I assume that this preliminary plat was submitted by the Oliva's. Of course, as in the previous ROW vacation requests, ADF&G's concern is access to Daniels Lake.

Would you have any additional information that would be useful for ADF&G's review of this ROW Vacation. Without a survey its unclear if the 30' ROW for Park road would still be useable (i.e. not blocked by vegetation or structures). Would there be any effort by the Planning Commission to ground truth this? Thanks.

Adam DuBour

Access Defense Program Alaska Department of Fish and Game Division of Wildlife Conservation 333 Raspberry Road Anchorage, Alaska 99518 (907)267-2292 adam.dubour@alaska.gov From: Clements, Peggy <<u>PClements@kpb.us</u>>

Sent: Tuesday, January 19, 2021 12:38 PM

To: Eaton, Belinda L (DOT) <<u>belinda.eaton@alaska.gov</u>>; Biloon, Joselyn (DOT) <<u>joselyn.biloon@alaska.gov</u>>; Simpson, Danika L (DOT) <<u>danika.simpson@alaska.gov</u>>; Horton, George C (DNR) <<u>george.horton@alaska.gov</u>>; Rinke, Hans J (DNR) <<u>hans.rinke@alaska.gov</u>>; Kastner, Lorraine S (DOT) <<u>lorraine.kastner@alaska.gov</u>>; Hooyer, Patricia (DOT) <<u>louise.hooyer@alaska.gov</u>>; 'mark.fink@alaska.gov' <<u>mark.fink@alaska.gov</u>>; Wilson, Mistee R (DOT) <<u>louise.hooyer@alaska.gov</u>>; 'Neuendorf, Cody' <<u>CNeuendorf@HomerElectric.com</u>>; Byron Jackson <<u>byron.jackson@acsalaska.com</u>>; Bradley Beck <<u>bbeck@gci.com</u>>; ENSTAR ROW <<u>row@enstarnaturalgas.com</u>>; Dubour, Adam J (DFG) <<u>adam.dubour@alaska.gov</u>>; 'Supertrucker2b4u@yahoo.com' <<u>Supertrucker2b4u@yahoo.com</u>>; Crisp, Bryan <<u>BCrisp@kpb.us</u>> Subject: ROW VACATION REVIEW FOR FEBRUARY 8, 2021 MEETING: ROW State Review Group, HEA, ACS, ENSTAR, GCI,

NIKISKI COUNCIL, NIKISKI EMS

Hello,

Attached sketch to be reviewed for the **February 8, 2021** meeting. Please provide comments by **January 29, 2021** to ensure the comments will be included in a right-of-way vacation staff report. Right-of-way vacation comments will be accepted until the Planning Commission's review has concluded.

PIN 01341069

Kind regards,





PUBLIC RECORDS LAW DISCLOSURE: This email and responses to this email may be subject to provisions of Alaska Statutes and may be made available to the public upon request.

STATE OF ALASKA DEPT. OF NATURAL RESOURCES SUBMITTAL LETTER

EV No:

TO: State of Alaska Department of Natural Resources Survey Section 550 W 7th Avenue, Suite 650 Anchorage, AK 99501-3576

PETITION FOR ROW PERMIT VACATION WITHIN A LOCAL PLATTING AUTHORITY

1. We, the undersigned Petitioners, being the owner of the property across which Right-of-Way ("ROW") Permit ADL 220394 is located, request the vacation of ROW Permit ADL 220394.

2. <u>Permit Location</u>. The location of ROW Permit ADL 220394 is along the southern boundary of petitioner's Government Lot 17 ("GL 17"), T8N R11W, S.M., as depicted on the accompanying map and the permit itself. For the map, see <u>Attachment A to Petition</u>, *Maps*, Map No. 1; the area proposed to be vacated is highlighted in green. For the permit, see <u>Attachment B to Petition</u>, *Petition Documents Table*, Document No. 8 listed on and attached to the *Petition Documents Table*.

3. Land Ownership. The Petitioners are the owners of the properties described as follows:

Government Lot 17 ("GL 17"), Sec. 34, T8N, R11W, S.M., Kenai Recording District, Third Judicial District, State of Alaska; and

Government Lot 19 ("GL 19"), Sec. 34, T8N, R11W, S.M., Kenai Recording District, Third Judicial District, State of Alaska.

The Petitioners' business, Triple-Knot Land & Livestock, LLC, is the owner of the property described as follows:

Lot One (1), Rappe Park Subdivision, according to Plat No. 86-219, Kenai Recording District, Third Judicial District, State of Alaska.¹

These three properties are adjacent to each other.

4. <u>Original Purpose</u>. On 10/23/1984, Petitioner Lou Oliva applied for a permit to build a driveway across GL 17, which was then owned by the State of Alaska (and believed to be under selection by the Kenai Peninsula Borough), in order to access his adjacent GL 19, since that lot was landlocked. On 3/28/1985, DNR issued a Land Use Permit ("LUP") to Mr. Oliva, which authorized him to build a driveway and place utilities on GL 17. Unbeknownst to Mr. Oliva, DNR then issued ROW Permit 220394 on 9/9/1985 for the location, construction,

¹ This is the original plat. Amended plats 87-49 and 87-105 were recorded later, which were not approved by the Kenai Peninsula Borough; so their legal status is uncertain.

^{- 1 -} PETITION FOR PERMIT VACATION

operation and maintenance of a right-of-way. See, <u>Attachment B to Petition</u>, Petition Documents Table, Documents Nos. 5, 6, 7, 8.

In 1985, Mr. Oliva built his driveway on GL 17 and had utilities put in; and he and his family have used the driveway and utilities ever since. No other persons use or have any need to use their driveway or utilities.

5. <u>Reasons for Vacation Request</u>. The petitioners request the vacation of ROW Permit ADL 220394 for the following reasons.

On 9/25/1996, the State conveyed GL 17 to the Alaska Mental Health Trust Authority ("AMHTA") as Mental Health Trust Land. This conveyance terminated ROW Permit ADL 220394 in accordance with its terms and conditions. However, Petitioners discovered that DNR recorded ROW Permit ADL 220394 in 2018 through 2020, three times, for reasons unknown to the Petitioners.

The petitioners purchased GL 17, containing ROW Permit ADL 220394, from the AMHTA, and the deed was recorded on 8/30/2019. Since then, the petitioners have been moving forward with their property development plans.

Petitioners and their business now own property on all sides of the ROW Permit ADL 220934 area: GL 17, GL 19, and Lot 1, Rappe Park Subdivision. The petitioners continue to use the land in ROW Permit ADL 220394 as their private driveway, which they constructed in 1985, and which no one else uses or needs to use. ROW Permit ADL 220394 has terminated in accordance with its terms and conditions.

To make sure that there is no confusion about Petitioners' property rights in GL 17, the Petitioners request to vacate ROW Permit ADL 220394 in order to clear DNR recordings related to ROW Permit ADL 220394, which encumber their title to GL 17. The only development under ROW Permit ADL 220394 was Petitioners' driveway and utilities, which no one else uses or needs to use. There is no public necessity or purpose to use Petitioner's driveway, as it deadends at petitioners' property, GL 19. It is highly unlikely that the State will use public funds to construct a public road in the ADL 220394 area, which road could be at most 30' wide and less than 300' in length, and would terminate at the property line of Petitioners' GL 19.

Vacation of ROW Permit ADL 220394 should also terminate a multi-year conflict with neighbors Jeffrey and Bonnie West, who own Lots Two (2) and Three (3), Rappe Park Subdivision -- at least with respect to their recent complaints about the Olivas' use of ROW Permit ADL 220394 area.

The Wests' complaints against the Olivas began when the Wests were the unsuccessful bidders in competition with the Olivas to buy surrounding AMHTA property, including GL 17. The Wests have other public and private access to their two Rappe Subdivision lots through: (1) original Park Road, which crosses GL 17, as shown in Alaska Land Survey 79-210, and which dead ends at platted Craig Drive shown on Plat 86-219; (2) platted Craig Drive, renamed Park Road ("Park Road Extension"), which the Wests cross over from their residence to access

- 2 - PETITION FOR PERMIT VACATION

original Park Road; and (3) the original road to Daniels Lake from the end of original Park Road through the Wests' property, as shown on ASLS 79-210, which the Wests currently use as a driveway(s). Original Park Road was and is currently maintained by the Kenai Peninsula Borough; Borough maintenance ends at Craig Drive/Park Road Extension.

6. <u>Description of the alternate right(s)-of-way</u>. Petitioners can access GL 17 directly through original Park Road, and they can continue to use their driveway they built in the ADL 220394 area to access GL 19. Petitioners can also access GL 19 through their new driveway built in 2019, which connects with Neighbors Drive, a Borough-maintained right of way, to Petitioners' residence on GL 19. There is an alternate 30' right of way adjacent to the ADL 220394 area, platted as Craig Drive on the Rappe Park Subdivision Amended plat; renamed in 1997 as Park Road ("Park Road Extension"). Park Road Extension has been improved in sections, which are currently used by the Petitioners' neighbors Jeffrey and Bonnie West to access their Lots 2 and 3; and is almost completely built. Therefore, a new alternate right-of-way is not necessary.

As stated above, the Wests, who own Lots 2 and 3 in Rappe Park Subdivision, have public and private access to their properties through original Park Road, which crosses GL 17, as shown in Alaska Land Survey 79-210, Craig Drive/Park Road Extension, and the original road to Daniels Lake through their Lot 2, Rappe Park Subdivision Amended.

7. <u>Authority for filing</u>. The petitioners file this petition under the authority of AS 29.40.120 and 11 AAC 51.065, if AS 29.40.120 and 11 AAC 51.065 apply to vacation of ROW Permit ADL 220394, and without waiving petitioner's property rights in any of their properties or their claim that ROW Permit ADL 220394 terminated on 9/25/1996 in accordance with its own terms and conditions.

8. <u>Signatures</u>. The undersigned Petitioners by their signatures certify that they are the owners of and have possessory rights in the property described next to their signatures.

Name & Signature	Legal Descriptions	Mailing Address/Phone	Date
Louis F. Oliva, Jr.	See paragraph 3, above	P.O. Box 8567 Nikiski, AK 99635 (907) 776-8656	12/22/20
Stacy A. Oliva	See paragraph 3, above	P.O. Box 8567 Nikiski, AK 99635 (907) 776-8656	12/22/20

PETITIONERS:

9. <u>Additional Information</u> The accompanying <u>Attachment B To Petition</u>, *Petition Documents Table*, describes the records attached to <u>Attachment B</u>. Those attached records document the relevant history of the land ownership of GL 17, as well as other relevant

- 3 - PETITION FOR PERMIT VACATION

land, including Government Lot 19 ("GL 19"), former Government Lot 18 ("GL 18") and its later subdivision into the 3 lots of the Rappe Park Subdivision.

10. Petitioners' attorneys. Attorneys for the petitioners designated to receive service by mail are: Robert J. Molloy and Kristine A. Schmidt, Molloy Schmidt LLC, 110 S. Willow St., Suite 101, Kenai, AK 99601, (907) 283-7373 (Voice).

Petitioners' Surveyor. Surveyor for the petitioners is S. A. Sam McClane, 11. McLane Consulting, Inc., P.O. Box 468, Soldotna, AK 99669, (907) 398-1054 (Voice).

12. No Waiver. By filing this position, Petitioners do not waive their claim that ROW Permit ADL 220394 has terminated in accordance with its terms and conditions.

At a later date, Petitioners may also submit additional information regarding those records and other records which relevant to the history of land ownership and this petition.

DATE: 22/2026

LOUIS F. OLIVA, Jr. Petitioner

DATE:

Petitioner

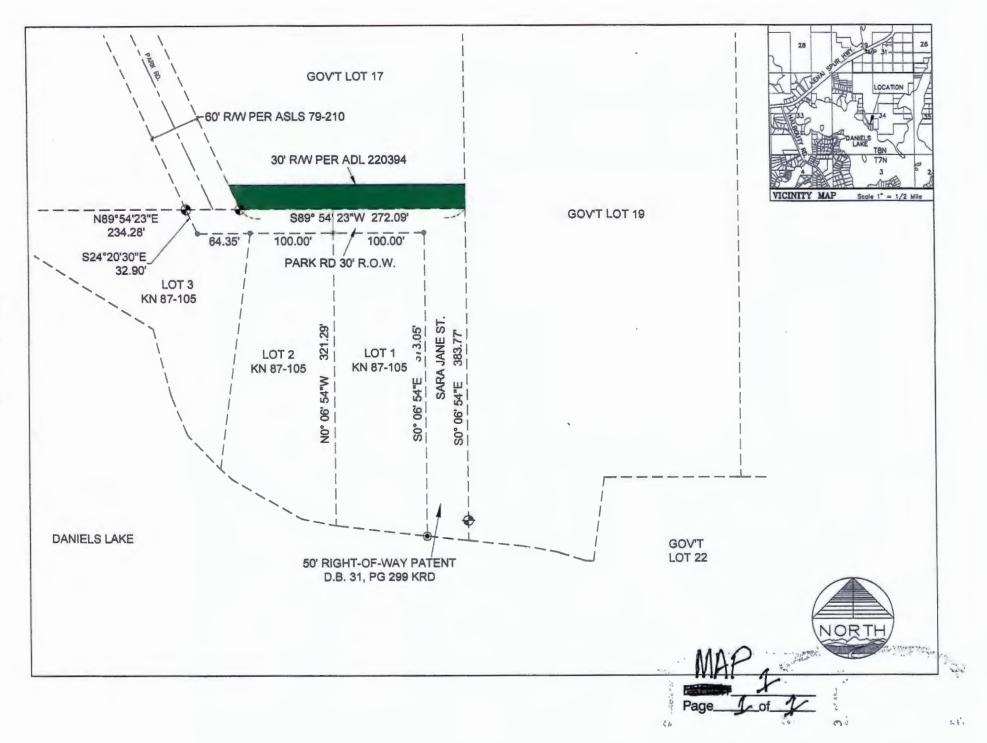
ATTACHMENT A TO PETITION

EV No:

TO: State of Alaska Department of Natural Resources Survey Section 550 W 7th Avenue, Suite 650 Anchorage, AK 99501-3576

MAPS

No.:	Description:
1	Map with area to be vacated highlighted in green
2	Map from LUP and ROW Permit 220394
3	Map Orthomosaic Drone Photo 9/12/2020 with area to be vacated highlighted in green cross-hatched



UIM 1.80 m. N = 6 N E = 59 m 21 Δa = C - 1/4 Cor Section 14 30 63 513 51 -86 JI 21 ÷ 1589°54'4" W 263880) 44 U. 76-40 ų N 30 33 46"E 6 PC (ADL 201380) 8 Ig 60' PUBLIC R/W ISSUED EASEMENT 6 8 \$ P.C FOR ROAD AND UTILITY PURPOSES Contains 0.96 Acres (0 39 Hettare) 45 1.20 21 21 ALASKA 1.2.2 OF 1 5 m 58 211 STATE OF BEARING SELEC 1 * 1,22 1 1 15 25 " Mental H Tentotive Patent N Ten porary turnaround automatically road extended by 8 be 50' R DEDIC, 10 BASIS 1043. 30 clai dedica ion. UTILI 9T 6040'W 1457 1 Ē 91 S 8T 2 8.T 3 \$ 7:025 W 46.5 84 . herety Bu N 51410 E 73.7 ¥. 5 all easen 2 mertine a 35 show: 2:3 = 272 46 5 59-54'41 W 50 NOS 5 21°05 E 51 E 5 25°55° W -38 9 N 82°50' 11 26.1 8' Bir 6' Spr BTI ٩. 9T.2 9.T 3 6 Spr IU Spr 30 × 272.46 8/. DJE 28/85 APPROXIMATE LAKE MERYLERS Ownership OWNERSHIP CERTIFICATE 19 Lot ; the undersigned, hereby certify that I am the director, 10 GOV'S Evision of Technical Services, and that the privote sicle A Alaske is the uniter of ASLS 79-210, as 583 Howr. hereen ! hereby Lepron Dis sur Le 'ne Stere . A'esne . 8/21/8 [ate ec .ir 1 invision of fechylcal services 140:12 ESGEMENT why 5-91. Buth E. Ogai END EXIST RUAD 130 SEC 34 C 3 en 220394 Page 168 of 262



ATTACHMENT B TO PETITION

EV No:

TO: State of Alaska Department of Natural Resources Survey Section 550 W 7th Avenue, Suite 650 Anchorage, AK 99501-3576

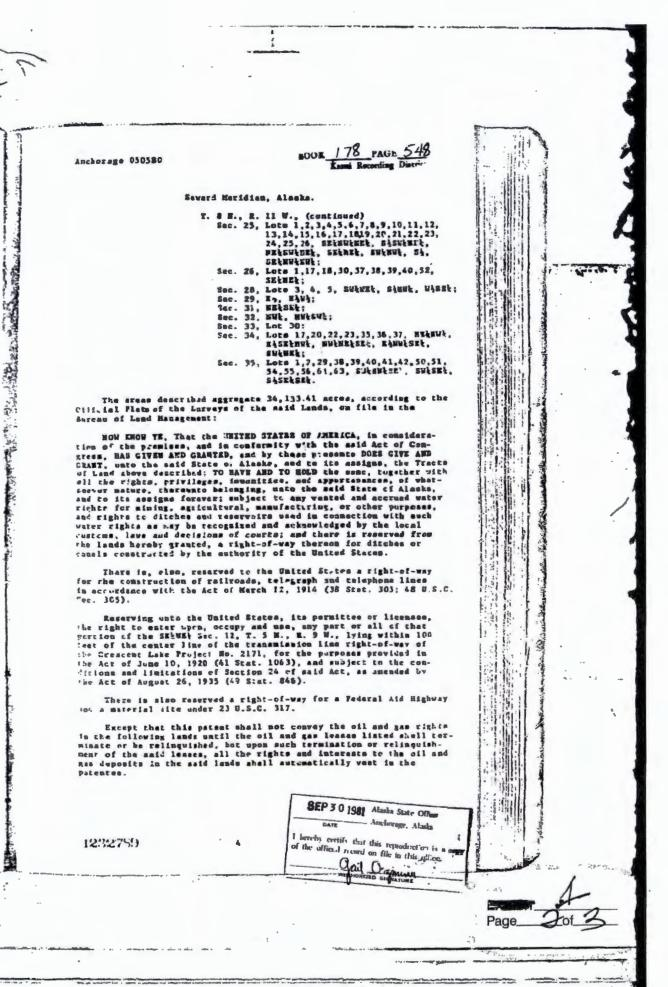
PETITION DOCUMENTS TABLE

No.: Date:						
1	8/01/63	Patent 1232789 (excerpt) by U.S.A. to SOA of Government Lots 17, 20, 22, 23, 35, 36, and 37				
2	10/15/63	Patent 1233765 by U.S.A to Rene N. Beek of Government Lot 18				
3	12/5/63	Patent 1234325 by U.S.A to Jesse D. Nichols, Sr. of Government Lot 19				
4	8/21/80	Alaska State Land Survey No. 79-210				
5	10/23/84	Application for Right-Of-Way-Permit - Applicant: Louis F. Oliva, Jr. - File: ADL 220394				
6		Documents from DNR File: ADL 220394:				
		 Page 1: Letter 1/22/85 by KPB Staff to DNR [KPBPC non-objection to 30' wide public ROW permit] Page 2: DNR Memo 2/25/85 [issue private, non-exclusive easement to Oliva] Page 3: Letter 3/12/85 by KPB Staff to DNR [KPBPC recommends 30' wide public access and utility easement] Page 4: DNR Memo 3/15/85 [Rappe will not allow use of his adjacent property for Oliva's access] Pages 5 - 8: DNR Memo 3/18/85 [plan was to issue private, non-exclusive easement to Oliva; KPB may select land, KPBPC recommends 30' wide public access and utility easement; decision not to object to KPBPC recommendation and to issue a land use permit to Oliva for entry onto the 				
		land for the purpose of construction]				
7	10/24/84 - 10/14/20	Case File Abstract, Summary, File: ADL 220394				
8	9/11/85	Right-Of-Way-Permit ADL 220394				
9	6/16/86	Minutes of Meeting of Kenai Peninsula Borough Planning Commission on Preliminary Plat, Rappe Park Subdivision				

- 1 - ATTACHMENT B

10	11/12/86 Filed	Plat No. 86-219, Rappe Park Subdivision
11	8/27/87 Filed	Plat No. 87-105, Rappe Park Subdivision Amended
12	9/25/96 Recorded	Quitclaim Deed No. 8000072 (excerpt), SOA to AMHTA
13	8/27/19	Quitclaim Deed, QCD No. 928, MHT 9200669A, AMHTA to Oliva

	λ	
TIP		
I hereby certify the of the efficial mean	<page-header><page-header><text><text><text><text><text><text><text></text></text></text></text></text></text></text></page-header></page-header>	
	1.02750	N MILLING
	S S S S S S S S S S S S S S S S S S S	1



Page 173 of 262

F1.000

	ديو. •	A. A. Martin			
		1	· · ·		
AachoTage 050320	4	504	OK 178 PAGE		
Line purposes an Company, respection rebruery 25, 1920 1935 (49 Stat. 67 Reserving man path and all oppur chrough, over, or the Valuel Sec. 8 Duited States, 12 cyserers, repair, or by the Buited 81-007820 2945 RECORDED-FMED KENATREC. DISTRICT OCT 16 3 30 MM	the Alaska Pipeld voly, may have un (41 Stat. 437), 4). te the United Sta stangeness thereto apon the Shawk, , T. 5 W., N. 10 s officers, agent or improve the so States.	the Company and der Sention 28 as amended by s the the cortan b, constructed 1 SWKER Sec. 4, N., S. M., and ts, or employee	of the Act of the Ast of August in communication by the United Sta SELSER Sec. 5, 4 the right of the s to maintain,	an and a set of the se	
5571	Mar. 9950 3				
(SEAL)	: -1: Lin: d the 721 721 Lin4 E10	provide a second	Ratrict of Columbia, the UCOSS — the over red or f CINITY - FLACES child Lides the our furthed as		
ICARD of PATERIS-Provet Reader	1232755) 1	Elizabeth I	Dif, Fridenin Bertine,	tate Office	
	:	j-he of t	Authority Cost this rep be afficial record on file i Chart Daman Authority and	in this ullim.	1 3 of 3

1

1

ŧ .

• • ·

Page 174 of 262

(April Long Anchorage 041461

Recording Dist

KENAI

United States of America

To all to whom these presents shall come, Greeting!

WHEREAS, a certificate of the Land Office at " Anchorage , Alaska, is now deposited in the Bureau of Land Management, whereby it appears that pursuant to the act of Congress of June 1, 1938 (52 Stat. 609), as amended by the Act of July 14, 1945 (59 Stat. 467), and the acts supplemental thereto, the claim of Renee N. Beek

has been established and that the requirements of law pertaining to the claim have been met, for the following described land:

> Seward Meridian, Alaska. T. 8 N., R. 11 W.,

> > Sec. 34, Lot 18.

acres, according to the official plat of the survey of the The area described contains 3.71 said land, on file in the Bureau of Land Management:

NOW KNOW YE, That the UNITED STATES OF AMERICA, in consideration of the premises, DOES HEREBY GRANT unto the said claimant and to the heirs of the said claimant the tract above described; TO HAVE AND TO HOLD the same, together with all the rights, privileges, immunities, and appurtenances, of whatsoever nature, thereunto belonging, unto the said claimant and to the heirs and assigns of the said claimant forever; subject to (1) any vested and accrued water rights for mining, agricultural, manufacturing, or other purposes, and rights to ditches and reservoirs used in connection with such water rights, as may be recognized and acknowledged by the local customs, laws, and decisions of courts; and (2) the reservation of a right-of-way for ditches or canals constructed by the authority of the United States, in accordance with the act of August 30, 1890 (26 Stat., 391, 48 U. S. C. sec. 945). There is also reserved to the United States a right-of-way for the construction of railroads, telegraph and telephone lines, in accordance with section 1 of the act of March 12, 1914 (38 Stat., 305, 48 U.S.C. sec. 805).

Excepting and reserving, also, to the United States all oil, gas and other mineral deposits, in the land so patented, together with the right to prospect for, mine, and remove the same according to the provisions of said Act of June 1, 1938.

This patent is subject to a right-of-way not exceeding 50 feet in width, for roadway and public utilities purposes, to be located along boundary of said land. the

Page 175 of 262.

RECORDED - FILED REC DIST.

N TESTIMONY WHEREOF, the undersigned authorized officer of the Bureau of Land Management, in accordance with the . provisions of the Act of June 17, 1948 (62 Stat., 476), has, in the name of the United States, caused these letters to be made Patent, and the Seal of the Bureau to be hereunto affized.

GIVEN under my hand, in the District of Columbia, the FIFTBENTH in the year of day of OCTOBER ... our Lord one thousand nine hundred and SIXTY-THREE and of the Independence of the United States the one hundred and EIGHTY-BIGHTH.

For the Director, Bureau of Land Management.

Patent Number

\$ 300

Perm 4-1212 (April 1904) Anchorage 047793

The United States of America

To all to whom these presents shall come. Greeting:

WHEREAS, a certificate of the Land Office at , Alaska, is now deposited Anchorage in the Bureau of Land Management, whereby it appears that pursuant to the act of Congress of June 1, 1938 (52 Stat. 609), as amended by the Act of July 14, 1945 (59 Stat. 467), and the acts supplemental thereto, the claim of Jesse D. Michols, Senior,

has been established and that the requirements of law pertaining to the claim have been met, for the following described land:

Seward Meridian, Alaska.

T. S N., R. 11 W.,

Sec. 34, Lot 19.

acres, according to the official plat of the survey of the The area described contains 5.19 said land, on file in the Bureau of Land Management:

NOW KNOW YE, That the UNITED STATES OF AMERICA, in consideration of the premises, DOES HEREBY GRANT unto the said claimant and to the heirs of the said claimant the tract above described; TO HAVE AND TO HOLD the same, together with all the rights, privileges, immunities, and appurtenances, of whatsoever nature, thereunto belonging, unto the said claimant and to the heirs and assigns of the said claimant forever; subject to (1) any vested and accrued water rights for mining, agricultural, manufacturing, or other purposes, and rights to ditches and reservoirs used in connection with such water rights, as may be recognized and acknowledged by the local customs, laws, and decisions of courts; and (2) the reservation of a right-of-way for ditches or canals constructed by the authority of the United States, in accordance with the act of August 80, 1890 (26 Stat., 391, 43 U. S. C. sec. 945). There is also reserved to the United States a right-of-way for the construction of railroads, telegraph and telephone lines, in accordance with section 1 of the act of March 12, 1914 (38 Stat., 305, 48 U. S. C. sec. 305).

Excepting and reserving, also, to the United States all oil, gas and other mineral deposits, in the land so patented, together with the right to prospect for, mine and remove the same according to the provisions of said Act of June 1, 1938.

This patent is subject to a right-of-way not exceeding 50 feet in width, for roadway and public utilities purposes, to be located along the east and west boundaries of said land.

> IN TESTIMONY WHEREOF, the undersigned authorized officer of the Bureau of Land Management, in accordance with the provisions of the Act of June 17, 1948 (62 Stat., 476), has, in the name of the United States, caused these letters to be made Patent, and the Seal of the Bureau to be hereunto affixed.

GIVEN under my hand, in the District of Columbia, the FIFTH day of DECEMBER in the year of our Lord one thousand nine hundred and SITTY-THEES and of the Independence of the United States the one hundred and **EIGHTY-EIGHTH**.

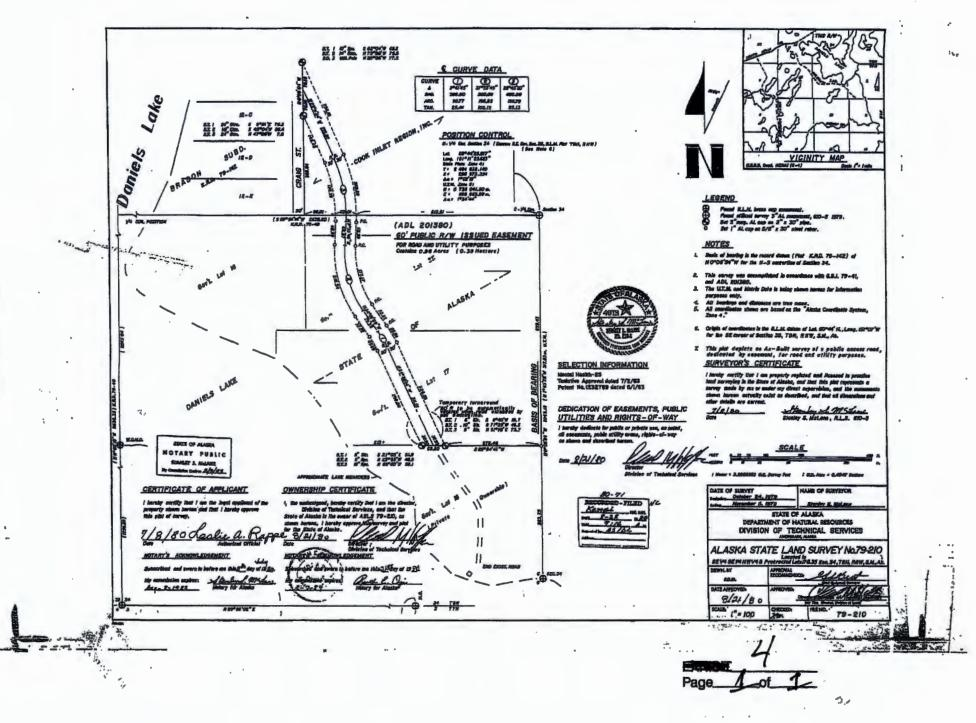
For the Director, Bureau of Land Management.

Page.

Chief, Patents Section.

Patent Number 1224325

(BEAL)



Page 177 of 262

ADL 220394

Page

DEPARTMENT OF NATURAL RESOURCES DIVISION OF LANDS

APPLICATION FOR RIGHT-OF-WAY PERHIT

Date: 10/23/84 residing at _____ The undersigned Louis F. Oliva, Jr. Rt. 1- Box 835-2 Kenei, Ak. 99611 (Farl Arive, Nikishka Akota) hereby applies to the Director of the Division of Lands, Department of Natural Resources, for Right-of-Way 20 feet in width and 272.48 feet in length located in Section 34, Township 8 North, Range 11 West, Seward Meridian, containing an area of (.012) 544.965g.ft acres as shown on the plat attached hereto in triplicate copies, for the purpose of constructing and maintaining thereon a right-of-way for private, public, intermittent, yearlong use (strike inapplicable words). State briefly the standards of construction of proposed improvements: Gravel on gravel road; underground main gas line, underground telephone line & overhead electric line. Construction to begin As soon as permit is issued. Would like to have started Oct. 1, 1984. Constructed To be completed within 30 days of my receiving right of way permit. If this application is approved, I agree to construct and maintain the improvements autnorized in a workmanlike manner, to keep the area in a nest and sanitary condition; if said right-of-way is to be constructed across leased lands, I agree to reimburse the lessee for all damages to crops and improvements, to the extent of the fair market value thereof, which may be damaged or destroyed as the result of the construction of said right-of-way, and to comply with all the laws, rules and regulations pertaining thereto: and *provided further that upon termination or relocation of the Right-of-Way for/which application is herein made, I agree to remove or relocate the improvements and restope the opea without cost to the State and to the satisfaction of the Directory Signature of Applicant (Instructions for preparation of plat: Attach triplicate copies of letter-size plat, show centerline and boundaries of right-of-way, show ther from centerline to establish monuments and section corner, show conflicts with other fightarof way, is any, scale 4" to 8" per OCT 24 1984 mile, type of survey.) on of Lands *Not applicable to State 10-112 (75) 11-28-84 10/64

Page 178 of 262

Stepheninger

October 23, 1984

State of Alaska Dept. of Natural Resources Land & Water Management South Central Region Pouch 7-005 Anchorage, Alaska 99510

ATTN: Mike Budville

RE: Right-of Way Application

Dear Mr. Budville:

I would like a permit to use part of your land for a minimum 20' right-of-way for road and utilities. This Will be used to access my property which will begin construction hopefully this year if your permit is issued.

I have been in the excavating business for eight years now and can assure you of a neat, orderly, and professional job, completed in a very timely manner.

Page 179 of 262

Thank you,

mita . Oliva

Louis F. Oliva, Jr. By: Anita L. Oliva

age

220394



CT1 TO AT 11 VA





KENAI PENINSULA BOROUGH

BOX 850 • SOLDOTNA, ALASKA 99669 PHONE 262-4441

STAN THOMPSON MAYOR

January 22, 1985

Mary Sims-Walter Natural Resource Officer State of Alaska Department of Natural Resources Division of Land & Water Management 3601 C Street - Pouch 7-005 Anchorage, AK 99510

RE: Right-of-way Application - ADL 220394 Sec. 34, T8N, R11W, S.M.

The Kenai Peninsula Borough Planning Commission met on January 21, 1985 and considered the above. The Commission voiced non-objection to the issuance of a 30 ft. wide public right-of-way permit.

Should you have any questions or desire additional information, please contact us.

Sincerely,

a alm Muskington

Carolyn Turkington Land Management Officer

Page Page 180 of 262



HALE Division of Land and Water Management TOM HAWKINS, Director Department of Natural Resources 2/25/85 Mike Budbill tom In a recent phone call will the Kenai Penn Boro & discovered that the parcel of land this 273 foot driveway accesses is private. Owgood entirely by the Oliva Jomily as such a peliere that due to do private use and no public lands one accessed by this Right-of-Way drive way r (utility cosenesit) do to a private non exclusive use,) Stall & xdo this as a printe easement adds + PJ/FF? X functo + boo Planning form povol- they had the apportunity to > process: I would dill issed if they had the apportunity to > and amond they had the apportunity to > and amond they had the apportunity to > and amond they be apportunity to > and amond they be apportunity and Wella Bro Ploning Com. goodorph? Like a pub-R/W? Perse give me you recommondations Mike - yes don't need to amend their apln. We can issue them a private non exclusive as a result of the adjudication process. They should know we ARE considering the priv non-ex Row. Do try and get the bors to commercit, Kim Page_



KENAI PENINSULA BOROUGH

SOX 850 - SOLDOTNA, ALASKA 99669 PHONE 262-4441

STAN THOMPSON MAYOR

March 12, 1985

Mike Budhill State of Alaska Department of Natural Resources Land & Water Management Pouch 7-005 Anchorage, AK 99510

Re: ADL 220394 Right-of-Way Fermit Applicant: F. J. Olivia, Jr.

Dear Mr. Budhill:

At the meeting of March 11, 1985, the Kenai Peninsula Borough Planning Commission again reviewed the referenced permit application. The action taken by the Commission was to affirm its January 21, 1985 decision which is to recommend a 30 ft. wide public access and utility easement along the south line of Lot 17, Sec. 34, T8N, R11W. S.M. AK. lying easterly of Neighbors Avenue.

Page 182 of 262

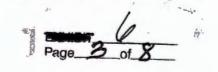
Please contact me if you have any questions.

Sincerely,

In Turkingto CAROLAN TURKINGTON

Land Management Officer

CT:gp



men inte ple Traig hopper planed no usay of 611 121 294 Goig Page de adjourt ourren of de parcelo 17 and 18 see map ploved today and 330 pm the was not going to sell a the any party his projects up to that highly way to Pleva. access is through this the only access is through state land, selected by the KPBorough Mite Budbill-NRO Page 183 of 262

Bage 5 of 8 The eaconon's is bearing to home at its anolder the collent explained it made and the about the selection une second the fund all all allows meroprop of selset langet of ypiereg received from & tora torrande sous desires on . persons que tot parosa son manshe man 1/1/25. ' & delay even and light providenced solver comparts were hoged to pablic and is already powered, the coorient benefits only the geleccard Decos see ling a peril set attaded. à diversay and while saconail. use of bord to have you have uptilly and to On Station 34 1984 we received 465022 MA ango & mainung be onen normed Mont & Mane & Jun Forder

6 of 8 Page transons with be access solut shin toop & sommare of der roused tall assound printan 28/6/1 for anyter uncontine business to sent marke top lette wine dar on sources prouper have de ho to known power of bisc 22 ton the second contract of the second sound of the second sound on the second sound of the second sound of the second sound sound sound so the second so the second sound so the second so the secon verbanderes on even a tob bud Brough selection of the parcel the bound the monges is house in to will gobe the same more so were sequencito the tell me the boar of the parcel and a lower minent for voir HASH/ tradi de refer ocaus to S.19 acre pred the daid E

Page 186 of 262 こし te Page and so and over for usp or and of any 15 for polosof mina 18-08 gerig down iles on had thurde avo orto . her » anonja 6 Change tooko P Inst sig P 00 2N is \$ dh7 3W De and ipolio Xer onhper 0 rien vois fromocos 23 PO rolard ad 894 sp 40 yoro 5 any prendation Kanger · Lasse N 00 8 grochd value majou ny 200 bron open 2000 vol 200 proset of prodesbar hohro Wille rev Pl 76-26 house and Junet Non a public gorialtries 2 Tranocos cronto bas sentions - I dela - thomas · bar about la and Accident found nmoa X Jonela the they v. Sout 200 resources 1 to weeks courses to fine in approved white hoy Ji recomme SHON 58/E .

she Brough's with that I derive min t 02:5mes parent that a private vertened. Rinhton Was F. Jr. nent probable gard owners Sooment tomily 1730 thor-al A Public Ro direle an 15% use. and owner into the the the val nobely 1 inders it the the val ise as to KMK & Jim F. proved owner ADL ty value 220 wort a We do maning bat et Typis no X 3/19 For on ; hike it cours w/ your recommendation. 1 philes a Prepare a print of stighting in convey of Her. SUP it you chant have you n Wed/thing deisin were typed - so as types wele it - legel partin of the show we one plu (cler time print). Jist. Al hand jacgreeting - il field the Finds not ploblems? ____ " Jus!

We are now accepting payments online for case agreements and mining claims bills! To make a payment by credit card or from your bank account, click here.

...

Results - Case File Abstract

Summary

File: ADL 220394

This case contains Mental Health Trust Lands.

Customer: 000168445	OLIVA, LOUIS F JR BOX 8567 NIKISKI AK 99635	•	
Case Type: 581 PUBLIC EASE	EMENT		DNR Unit: 200 LAND MANAGEMENT
File Location: LWMCEN LWM C	ENTRAL OFFICE		
Case Status: 35 ISSUED			Status Date: 09/11/1985
Total Acres: 0.012			Date Initiated: 10/24/1984
Office of Primary Responsibility	LSC LND-SOUTHCENTRAL REG		
Last Transaction Date: 07/14/202	20 Case Subtype	: 8003	ACCESS
Last Transaction: DR DOCUME	NT RECORDED		

Land Records

Meridian: S Township: 008N Range: 011W Section: 34 Section Acres: 0

....

Case Actions

RIGHT-OF-WAY FOR PUBLI	, YEAHLONG USE.		•
03-28-1985 COMMENTS			
	E APPLICANT TO ENTER UP AY AND PLACE UTILITIES SU	ON STATE LANDS TO CLEAR IBJECT TO SPECIAL STIPS.	
09-11-1985 ISSUED			
STATUS 23 R/W PERMIT ISSUED FOR A	23 PUBLIC ROAD & UTILITY AC	EASEMENT CREATED	
08-02-1986 CASEFILE CUSTOMER DOG	UMENTED		
CUSTOMER NUMBER	000168445	OLIVA, LOUIS F JR	
UNIT CODE	200	LAND MANAGEMENT	
RELATIONSHIP CODE	10	OWNER	
	ENERATED BY THE CONVER		
CUSTOMER SYSTEM TO DO	CUMENT THE UNIT AND RE	LATIONSHIP CODES	
09-20-1996 COMMENTS			
MHPAR SM-1434, A PORTIO	N OF THE PARCEL.		
01-02-2003 STATUS CODE STANDARDI	ZED		
STATUS CODE	35 RDIZATION *****	ISS/APPRV/ACTV-AUTH	

02-20-2018 COMMENTS			
EASEMENT DOCUMENT SE			
KENAI RECORDERS OFFIC			
03-01-2018 DOCUMENT RECORDED			
TYPE OF DOCUMENT	MIS	MISCELLANEOUS	
DOCUMENT NUMBER	2018-001832-0		
RECORDING DISTRICT	R302	KENAI	
DOCUMENT DESC: EASEM			
GENERATED BY RECORDIN	G THE DOCUMENT IN THE OF	FICIAL PUBLIC RECORD	
03-07-2018 COMMENTS			
SUBTYPES WERE RESTRUC	CTURED ON 3.7.2018 FOR 581	AND 582 EASEMENTS	
TO SIMPLIFY LAS REPORTIN	NG. NO AFFECT ON MANAGEM	ENT IS INTENDED.	
08-10-2018 DOCUMENT RECORDED			
TYPE OF DOCUMENT	MS	MISCELLANEOUS	
DOCUMENT NUMBER	2018-007092-0		
RECORDING DISTRICT	R302	KENAI	
DOCUMENT DESC: PUBLIC	ACCESS AND UTILITY EASEME	NT	
GENERATED BY RECORDIN	G THE DOCUMENT IN THE OFF	FICIAL PUBLIC RECORD	
12-13-2018 DOCUMENT RECORDED			
TYPE OF DOCUMENT	MS	MISCELLANEOUS	
DOCUMENT NUMBER	2018-011190-0		
RECORDING DISTRICT	R302	KENAI	
DOCUMENT DESC: EASEME	NT		
	G THE DOCUMENT IN THE OFF	ICIAL PUBLIC RECORD	
07-09-2020 COMMENTS			
EASEMENT CORRECTION D	OCUMENT IS COMPLETED TO	ADDRESS RECORDATION	
ERROR			
07-14-2020 DOCUMENT RECORDED		•	
TYPE OF DOCUMENT	MS ·	MISCELLANEOUS	
DOCUMENT NUMBER	2020-006563-0		
RECORDING DISTRICT	R302	KENAI	
DOCUMENT DESC: EASEME	NT CORRECTION		
	G THE DOCUMENT IN THE OFF	ICIAL PUBLIC RECORD	

Legal Description

APPLICATION LEGAL DESCRIPTION 10-24-1984

RIGHT-OF-WAY 20 FEET MINIMUM IN WIDTH AND 272.48 FEET IN LENGTH LOCATED WITHIN SECTION 34, TOWNSHIP 8 NORTH, RANGE 11 WEST, SEWARD MERIDIAN, CONTAINING APPROX. 0.012 ACRES, MORE OR LESS.

ISSUED LEGAL DESCRIPTION 09-11-1985

RIGHT-OF-WAY 30 FEET IN WIDTH AND 273 FEET IN LENGTH LOCATED WITHIN THE N1/2 S1/2 OF SECTION 34, TOWNSHIP 8 NORTH, RANGE 11 WEST, SEWARD MERIDIAN, CONTAINING 0.192 ACRES, MORE OR LESS.

ISSUED LEGAL DESCRIPTION UPDATED/ CORRECTED 07-09-2020

Beginning at the Southeast corner of Government Lot 17, Section 34, Township 8 North, Range 11 West, Seward Meridian, Alaska, said corner being established by Alaska State Land Survey No. 79-210. (Kenai Recording District, Plat 80-71), the true point of beginning and corner number one of this parcel.

Thence S89°54'41"W, 272.48 feet along the south line of Government Lot 17 to an Alaska State Land Survey monument of the easterly boundary of a 60 foot right-of-way and comer number two.

Thence N24°20'14"W, 32.95 feet along the easterly boundary of the 60 foot right-of-way to corner number three.

Page.

12/9/20 2:32 PM

Page 189 of 262

Thence N89°54'41"E, 286.09 feet to the east boundary of Government Lot 17 and corner number four.

Thence S0°06'54"E, 30.00 feet along the east boundary of Government Lot 17 to comer number one and the point of beginning.

Containing 0.192 acres more or less.

Basis of bearing is Alaska State Land Survey No. 79-210.

12/9/20 2:32 PM





STATE OF ALASKA DEPARTMENT OF NATURAL RESOURCES DIVISION OF LAND AND WATER MANAGEMENT

ADL No. 220394

RIGHT-OF-WAY PERMIT

THIS AGREEMENT made and entered into this 5th day of September, 1985, by and between the STATE OF ALASKA, acting by and through the Department of Natural Resources, Division of Land and Water Management, hereinafter referred to as the grantor and Southcentral District, Division of Land and Water Management, acting as representative of and on behalf of the public hereinafter referred to as the permittee.

WITNESSETH, that in accordance with the provisions of Sec. 38.05.850, A.S. and the rules and regulations promulgated thereunder, the permittee having filed an application for a right-of-way for: public road and public utility access with the Division of Land and Water Management together with a map showing the definite location thereon of the line of right-of-way which the permittee has adopted and agrees to be the specific and definite location of the aforesaid right-of-way, and

WHEREAS, it is understood and agreed by the permittee herein that, as a condition to the granting of the right-of-way applied for, the land covered by said right-of-way shall be used for no purpose other than the location, construction, operation and maintenance of the said right-of-way over and across the following described State lands, to wit: a 30 foot by 273 foot right-of-way located within the Seward Meridian, Township 8 North, Range 11 West, Section 34: the North 1/2 of the South 1/2; also described on the attached legal description, containing 0.192 acres, more or less.


TO HAVE AND TO HOLD the same until the above described land shall no longer be used for the above-mentioned purpose and subject to conditions and reservations elsewhere set forth herein.

The as-built legal description revealing the right-of-way granted herein has been attached hereto and made a part hereof. See attachment Number 1.

In the event that the right-of-way granted shall in any manner conflict with or overlap a previously granted right-of-way the permittee herein shall use this right-of-way in such a manner as not to interfere with the peaceful use and enjoyment of the previously issued right-of-way and no improvements shall be constructed by the permittee herein upon the overlapping area unless the consent therefor has first been obtained from the permittee under the pre-existing right-of-way.

The permittee in the exercise of the rights and privileges granted by this indenture shall comply with all regulations now in effect or as hereafter established by the Division of Land and Water Management and all other Federal,

10-119 (72) Rev. 4/83







-2-

State or municipal laws, regulations or ordinances applicable to the area herein granted.

The permittee shall utilize the lands herein granted consistent with the purposes of the proposed use, as revealed by the application therefor, and shall maintain the premises in a neat and orderly manner and shall adopt and apply such safety measures as shall be necessary, proper and prudent with respect to the use to which the land is subjected.

The permittee shall take all reasonable precaution to prevent and suppress brush and forest fires. No material shall be disposed of by burning in open fire during the closed season unless a permit therefor has first been obtained from the agency empowered by law to issue such permits.


Any lands included in this permit which are sold under a contract to purchase shall be subject to this permit. Upon issuance of title to the purchaser, this permit shall remain in effect until its date of expiration.

In case the necessity for the right-of-way shall no longer exist, or the permittee should abandon or fail to use the same, then this permit shall be terminated by usual and customary easement vacation process with the Kenai Peninsula Borough.

The State of Alaska shall be forever wholly absolved from any liability for damages which might result to the permittee herein on account of this permit having been cancelled, forfeited or terminated prior to the expiration of the full time for which it was issued.

NOW THEREFORE, in accordance with the provisions of Sec. 38.05.850, A.S. and the rules and regulations promulgated thereunder and in accordance with the conditions heretofore set forth or attached hereto and made a part hereof, the permittee herein is hereby authorized to locate, construct, operate and maintain said right-of-way over and across the lands herein described.

IN WITNESS WHEREOF, the said grantor has caused these presents to be signed in duplicate and the permittee herein has hereunto affixed his signature on the day and year first above written.







DEPARTMENT OF NATURAL RESOURCES Permittee: Richard A. LeFebvre Acting Southcentral Regional Manager Division of Land and Water Management UNITED STATES OF AMERICA))ss. This is to certify that on the day of 1985 before me, personally appeared Richmon to be known and A. known by me to be the person named in and who executed said document and acknowledged voluntarily signing the same. IN TESTIMONY WHEREOF, I have hereunto set my hand and affixed my official seal, the day and year in this certificate first above written. Notary Public in and for the State of Alaska My commission expires march 1989 Grantor:

Director Division of Land and Water Management

UNITED STATES OF AMERICA)

)ss.

State of Alaska


State of Alaska

This is to certify that on the // day of before me, personally appeared fun J- Hawkins, Director and to be known known by me to be the person named in and who executed said document and to be known and acknowledged voluntarily signing the same.

STATE OF ALASKA

IN TESTIMONY WHEREOF, I have hereunto set my hand and affixed my official seal, the day and year in this certificate first above written.

Notary Public in and for the State of Alaska My commission expires 111,1989



14. 3.13

Page 193 of 262

Right-of-Way Permit, ADL 220394

Attachment 1

A parcel of land within the Kenai Peninsula Borough, Third Judicial District, Alaska more particularly described as follows:

Beginning at the Southeast corner of Government Lot Thirty-Five (35), Section Thirty-Four (34), Township Eight North (T8N), Range Eleven West (R1LW), Seward Meridian, Alaska, said corner being established by Alaska State Land Survey Plat No. 80-71, Kenai Recording District, the true point of beginning and corner number one of this parcel.

Thence S89°54'41"W, 272.4 feet along the south line of Government Lot Thirty-Five (35) to an Alaska State Land Survey monument of the easterly boundary of a 60 foot right-of-way and corner number two.

Thence N24°20'14"W, 32.95 feet along the easterly boundary of the 60 foot right-of-way to corner number three.

Thence N89°54'41"E, 286.09 feet to the east boundary of Goverment Lot 35 and corner number four.

Then SO^oO6'54"E, 30.00 feet along the east boundary of Government Lot 35 to corner number one and the point of beginning.

Containing 0.192 acres more or less.

Basis of bearing is Alaska State Land Survey #79-210.

UIM N = 6 1.80 m. NI E = 59 m 1 da: c - 1/4 Car Section 34 30 63 513 51 - -86 JI 3 15 89° 54 4 W 2638 80 1 N 3º 33' 46"E 5 6 PC A & L. 76-40 (ADL 201380) 66.99 lg: 60' PUBLIC R/W ISSUED EASEMENT 8 6 P.C FOR ROAD AND UTILITY PURPOSES Contains 0.96 Acres (0 39 Hestare) 35 المتعا 2:5 12 ALASKA 1.200 5 OF 29 L D STATE m 58 21E OF BEARING SELEC 11 W. 22.55 J V) 1,54 Mental H Tentotive Patent N Ten porsey turneround 32 automatically good extended by DEDIC, 50' H be to BASIS 043. 30 ion UTILI 91 6 9:1 S 6040 W 1457 7:025 W 46.5 B4 81 S 2 . herety 51"IU E 73.7 8.T 3 Bir N 3 E cll easer 30 35 show: 2:3 = 12.46 6- 90 \$ 99-54'41 W S 21" US E 518 S 25°55' W 38 9 N 82°50'11 26.1 Z BTI 8' Bir 30 × 272.46 9 T. 2 9.T 3 6' Spr IO' Spr Date 8%. 8/85 APPROXIMATE LAKE MERVLERS Hugrship OWNERSHIP CERTIFICATE 19 Lot ; the undersigned, nereby certify that I am the director, 18 GOV' Livision of Technical Services, and that the inrivo:e sicle of Alasku is the uniter of ASLS 79-210, as 83. sizwr. hereen ! hereby coprospin survey Le 'ne State . A'CSAL . 8/21/80 [ate rec or Page. Invision of Techylcal Services "OMLEDGEMENT Sec. 2 8 Jy before me this 21 Licy 3' 1980 END EXIST RUAD 30 SEC 34 Buth E. Og ene 220391 Page 195 of 262

CONSIDERATION OF SUBMITTED PLATS, Continued AGENDA ITEM H.

Rappe S/D - Preliminary 17. KPB File 86-187 (Malone Surveys)

STAFF REPORT STATED: GENERAL LOCATION: North shore of Daniels Lake USE: Residential CURRENT ZONING: **On Site** SEWER: **On Site** WATER: Supporting Information or History: A subdivision of Gov't Lot 18, into three lots. ROW is being dedicated along north to match ROW granted by ADL 220394.

50'ROW shown along east boundary is a right-of-way for roadway and public utilities as set out in patent.

Subdivider intends to petition to vacate a portion of ROW at some time in the future.

Lot 1 exceeds the 3:1 depth to width ratio but no exception has been requested. Staff would recommend approval if so asked.

EXCEPTIONS REQUESTED: Exception to turn around requirement at south end of ADL 201380 RW since street will continue to east. Exception no required.

STAFF RECOMMENDATIONS: Grant approval of preliminary plat subject to following conditions: 1. REVISE OR ADD TO THE PRELIMINARY PLAT IN ACCORDANCE WITH THE

- PROVISIONS CONTAINED IN KPB 20.12.060 AS FOLLOWS: a. Provide date of this survey.

 - b. Correct the vicinity map to show: section this subdivision is in; correct number of adjacent sections to north and west. Indicate approximate location of area subject to inundation by
 - c. storm or tidal flooding. If applicable, cite study identifying flood plain.
 - d. Show ordinary or mean highwater line.
- e. Identify by name and width all streets to be dedicated. ADDITIONAL REQUIREMENTS FOR ADMINISTRATIVE APPROVAL OF FINAL PLAT IN 2. ACCORDANCE WITH KPB TITLE 20:
 - a.
 - Show all dimensional data required by Ordinance. Boundary of subdivision must be wider line weight. ь.
 - Identify existing easements and label use or cite record C. reference.
 - Provide or correct the dedication and approval statements with d. notary's acknowledgement as needed.
- e. Survey and monumentation to meet Ordinance requirements. Chapter 20.20, Design Requirements:
- 3.
- Show building setback statement according to 20.20.230. a)
- 4. Conform to conditions stated in KPB Planning Commission Resolution 78-6.
- 5. Near Title block - show Recording District.
- 6. Comply with the stipulations contained in KPB Planning Commission Resolution 86-05 (ADEC Regulations).
- END OF STAFF REPORT


Mr. Troeger read the staff report outlining background and staff recommendations.

Commissioner Hursh: That cabin down by the lake looks like it is inaccurate.

Mr. Troeger: I think the intent is to get the cabin wholely within this lot 2 and that will probably be determined by the final field surveyor. If it comes through the cabin, I will of course ask them to revise it. The preliminary plat is not a result of the lot staking. It is just the topog. I am sure that they will keep the cabin on one lot. If

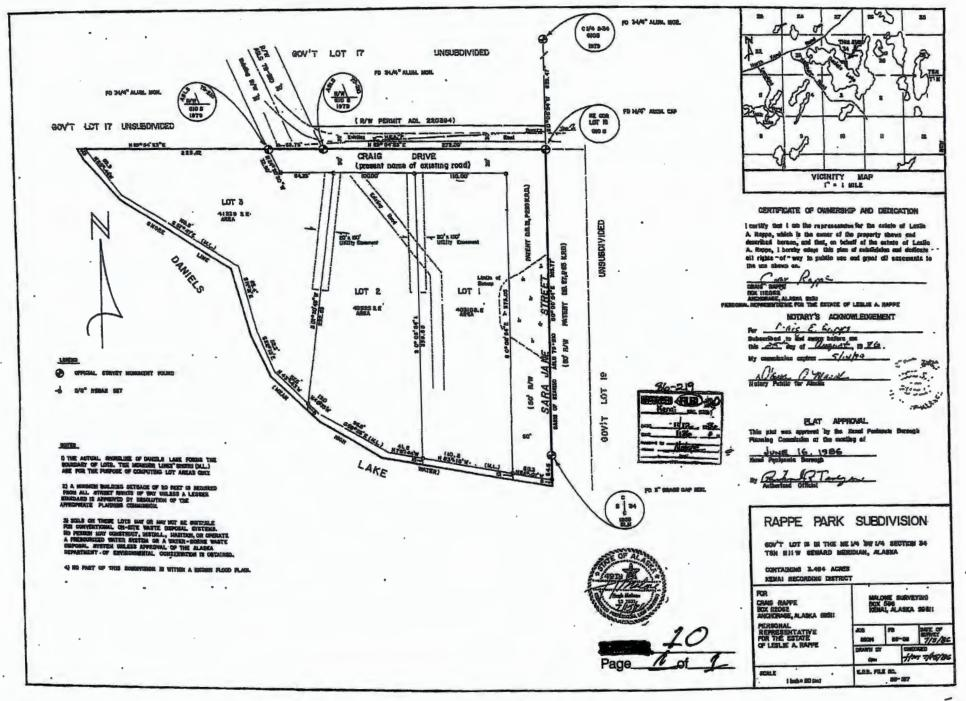
MOTION: Commissioner Butler, seconded by Commissioner Hursh, made a motion to approve Rappe S/D - Preliminary plat subject to staff recommendations including an exception of 3:1 depth to width ratio for Lot 1.

Hearing no further discussion or objection, the motion carried unanimously.

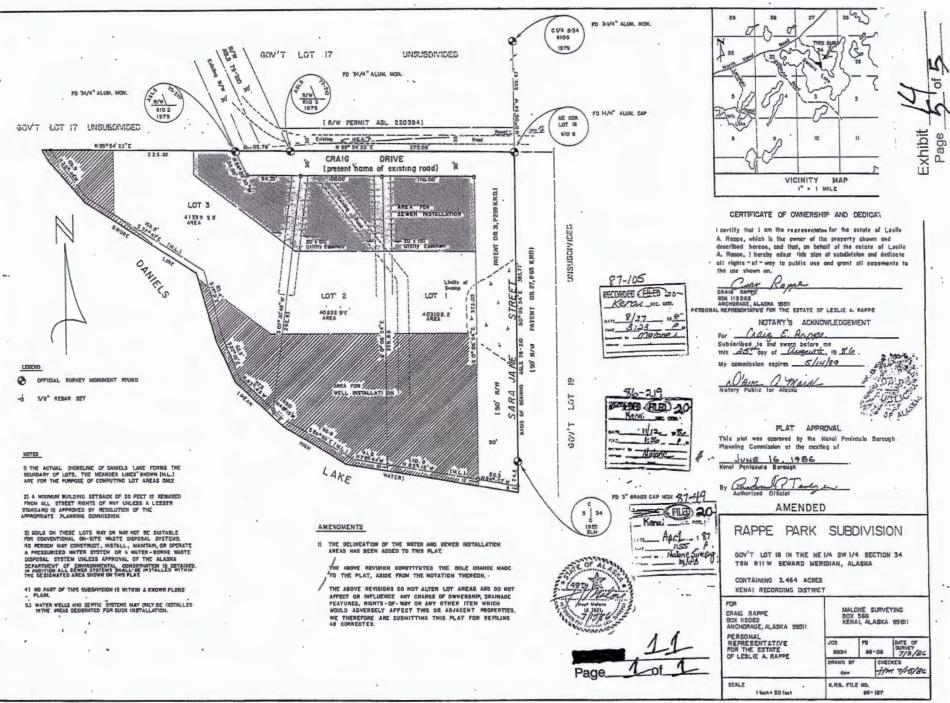


12

÷



Page 197 of 262



age 198 of

BOOK 0493 PACE 440

Page

State of Alaska

Mental Health Trust Land: Fee Estate

Quitclaim Aeed No. 8000072

Why Granthy, the STATE OF ALASKA, DEPARTMENT OF NATURAL RESOURCES, 3601 C Street, Suite 960, Anchorage, Alaska 99503-5936, for valuable consideration hereby grants, conveys and quitclaims to the Grantee, ALASKA MENTAL HEALTH TRUST AUTHORITY, Trustee, whose mailing address of record is 3601 C Street, Suite 742, Anchorage, Alaska 99503-5936, all interest, in and to that real property situated in the KENAI Recording District, State of Alaska, as described, and designated as mental health trust land, in Section 40, Chapter 5, FSSLA 1994, as amended by Chapter 1, SSSLA 1994, and as further described by the attached parcel numbers and legal descriptions.

See Attachment A



.

Page 1 of 2

BOGK 0493 PAGE 441

Ju Orsfinuony 即hrrruf the State of Alaska has caused these presents to be executed by the Director of the Division of Land, Department of Natural Resources, State of Alaska, pursuant to delegated authority, this 20th day of September, 1996.

arol L. Shobe For Jane Angvik, Director

For Jane Angvik, Directo Division of Land

State of Alaska)) ss. Third Indicial District)

Ultis Is To Ustify that on the 20th day of September, 1996, appeared before me CAROL L. SHOBE, who is known to me to be the person who has been lawfully delegated the authority of Jane Angvik, the Director of the Division of Land, Department of Natural Resources, State of Alaska, to execute the foregoing document; that Carol L. Shobe executed said document under such legal authority and with knowledge of its contents; and that such act was performed freely and voluntarily upon the premises and for the purposes stated therein.

III IIICBB my hand and official seal the day and year in this certificate first above written.

Celeste X Tinser

Notary Public in and for the State of Alaska

4-4-9 My Commission Expires:

1633	~~~~~~~~~~~~~~~~~~~~~~~~~~~~~~~~~~~~~~~	201
<i>6</i> с	OFFICIAL SEAL	- 6
8	STATE OF ALASKA	8
8	CELESTE L. KINGER	8
8	NOTARY PUBLIC	8
经		ğ
ika		200

QCD 8000072

Page 2 of 2



ATTACHMENT A



Parcels

SM-1420

SM-1434

SM-1435

SM-1435

SM-1438

Legal Description

ŗ

CONTAINING 5.00 ACRES, MORE OR LESS.

ACCORDING TO THE SURVEY PLAT ACCEPTED BY THE UNITED STATES DEPARTMENT OF THE INTERIOR, BUREAU OF LAND MANAGEMENT IN WASHINGTON, D.C. ON MAY 8, 1959.

T. 008 N., R. 011 W., SEWARD MERIDIAN, ALASKA

SECTION 32: SW1/4NW1/4, NW1/4SW1/4;

CONTAINING 80.00 ACRES, MORE OR LESS,

ACCORDING TO THE SURVEY MAP EXAMINED AND APPROVED BY THE U.S. SURVEYOR GENERAL'S OFFICE IN JUNEAU, ALASKA ON JUNE 26, 1923.

T. 008 N., R. 011 W., SEWARD MERIDIAN, ALASKA

SECTION 34: LOT 17:

CONTAINING 5.16 ACRES, MORE OR LESS.

ACCORDING TO THE SURVEY PLAT ACCEPTED BY THE UNITED STATES DEPARTMENT OF THE INTERIOR, BUREAU OF LAND MANAGEMENT IN WASHINGTON, D.C. ON MAY 8, 1959.

T. 008 N., R. 011 W., SEWARD MERIDIAN, ALASKA

SECTION 34: LOT 20;

CONTAINING 2.29 ACRES, MORE OR LESS.

ACCORDING TO THE SURVEY PLAT ACCEPTED BY THE UNITED STATES DEPARTMENT OF THE INTERIOR, BUREAU OF LAND MANAGEMENT IN WASHINGTON, D.C. ON MAY 8, 1959.

T. 008 N., R. 011 W., SEWARD MERIDIAN, ALASKA

SECTION 34: LOT 22:

CONTAINING 3.28 ACRES, MORE OR LESS.

ACCORDING TO THE SURVEY PLAT ACCEPTED BY THE UNITED STATES DEPARTMENT OF THE INTERIOR, BUREAU OF LAND MANAGEMENT IN WASHINGTON, D.C. ON MAY 8, 1959.

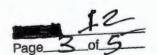
T. 008 N., R. 011 W., SEWARD MERIDIAN, ALASKA

SECTION 34: LOT 35;

-

QCD Number 8000072

27



		ATTACHMENT A	1.00x 0493 P	469
Legal Description	1			Parcels
CONTAINING 5.00 A	CRES, MORE OR LESS.			1 41005
ACCORDING TO TH OF THE INTERIOR, (8. 1959.	E SURVEY PLAT ACCEPTED BY THI BUREAU OF LAND MANAGEMENT IN	E UNITED STATES DEPARTMENT WASHINGTON, D.C. ON MAY		
*********	*****	**********		
	SEWARD MERIDIAN, ALASKA			SM-1439
SECTION 34: LOT 36	:			2.11-1403
CONTAINING 5.00 AC	RES, MORE OR LESS.			
ACCORDING TO THE OF THE INTERIOR, B 8, 1959.	SURVEY PLAT ACCEPTED BY THE UREAU OF LANO MANAGEMENT IN	UNITED STATES DEPARTMENT WASHINGTON, D.C. ON MAY		
** ** ** * * * * * * * * * *	******	*********		
T. 008 N., R. 011 W., S	EWARD MERIDIAN, ALASKA			SM-1440
SECTION 34: LOT 37;				
CONTAINING 5.00 AC	RES, MORE OR LESS.			
ACCORDING TO THE OF THE INTERIOR, BU 8, 1959.	SURVEY PLAT ACCEPTED BY THE JREAU OF LAND MANAGEMENT IN	UNITED STATES DEPARTMENT WASHINGTON, D.C. ON MAY		
************	******	******		
	EWARD MERIDIAN, ALASKA			SM-1442
SECTION 34: E1/2SW1 NW1/4NE1/4SE	/4SW1/4NE1/4, SE1/4SW1/4NE1/4, E 1/4;	1/2NW1/4SE1/4.		
CONTAINING 45.00 AC	RES, MORE OR LESS.			
ACCORDING TO THE S OF THE INTERIOR, BUI 8, 1959.	SURVEY PLAT ACCEPTED BY THE L REAU OF LAND MANAGEMENT IN W	INITED STATES DEPARTMENT (ASHINGTON, D.C. ON MAY		
***********	*******	**********		
T. 007 N., R. 011 W., SE	WARD MERIDIAN, ALASKA			SM-5011
SECTION 21: SW1/4SE1	1/4NE1/4;			
CONTAINING 10.00 ACF	HES, MORE OR LESS.			
ACCORDING TO THE S OF THE INTERIOR, BUF MAY 12, 1966.	URVEY PLAT ACCEPTED BY THE UN REAU OF LAND MANAGEMENT IN W.	NITED STATES DEPARTMENT ASHINGTON, D.C. ON		
* * * * * * * * * * * * * * *	******************	*****		
Aggregating	12154.149 acres, more	or less.		

QCD Number 8000072

....

1

28

12 _of < Page

٩,

100x 0493 PAGE 4'70

Kenai Recording District

Grantor:

1

** - 4

1999 - C

State of Alaska Department of Natural Resources Division of Land/Realty Services Mental Health Settlement Unit 3601 "C" Street, Suite 960 Anchorage AK 99503-5936

Return to Grantee:

Alaska Mental Health Trust Trust Land Office Department of Natural Resources 3601 "C" Street, Suite 880 Anchorage, AK 99503-5935

96-6027

KENALREO NC DISTRICT REQUESTED BY DNR

'96 SEP 25 PM 1 00

Page

2019-007580-0

Recording District 302 Kenai 08/30/2019 10:28 AM Page 1 of 3

State of Alaska

ALASK

Alaska Mental Health Trust Authority

Quitclaim Deed

QCD No. 928 MHT 9200669A

Record this document in the Kenai Recording District

٤

The GRANTOR, the ALASKA MENTAL HEALTH TRUST AUTHORITY, a public corporation within the Department of Revenue (AS 47.30.011 et seq.), by its agent pursuant to AS 37.14.009(a)(2), the Alaska Mental Health Trust Land Office, Department of Natural Resources, whose address is 2600 Cordova Street, Suite 100, Anchorage, Alaska 99503, pursuant to AS 38.05.801 and regulations promulgated thereunder, for TEN AND NO/100 DOLLARS and other good and valuable consideration, the receipt and sufficiency of which is hereby acknowledged, hereby conveys and quitclaims to the GRANTEE, Stacy A. Oliva and Louis F. Oliva, Jr., husband and wife, as tenants by the entirety with full rights of survivorship, whose mailing address is P.O. Box 8567, Nikiski, Alaska 99635, without warranty, all right, title and interest of the Grantor, if any, in the following described real property situated in Section 34, Township 8 North, Range 11 West, Seward Meridian, Alaska, in the Kenai Recording District, Third Judicial District, State of Alaska, and more particularly described as follows:


Lot 17, containing 5.16 acres more or less, according to the survey plat accepted by the United States Department of the Interior, Bureau of Land Management in Washington, D.C. on May 8, 1959.

TOGETHER with all the tenements thereon, if any; and all rights of the Grantor to any and all hereditaments and appurtenances thereto belonging or in anyway appertaining.

SUBJECT to valid existing rights, including reservations, easements, and exceptions in the

Quitclaim Deed No. 928

Page 1 of 3



U.S. Patent or other state or federal conveyance, and in acts authorizing the issue thereof; easements, rights of way, covenants, conditions, reservations, notes on the plat, and restrictions of record, if any; and encumbrances or interests of record noted on the records maintained by the Department of Natural Resources, or otherwise existing on or before the date that the land was designated as Mental Health Trust Land pursuant to Section 40, Chapter 5 FSSLA 1994, as amended by Chapter 1, SSSLA 1994.

The Grantor hereby expressly saves, excepts and reserves out of the grant hereby made, unto itself, its lessees, successors, and assigns forever, all oils, gases, coal, ores, minerals, fissionable materials, geothermal resources, and fossils of every name, kind or description, and which may be in or upon said land above described, or any part thereof, and the right to explore the same for such oils, gases, coal, ores, minerals, fissionable material, geothermal resources and fossils. The Grantor also hereby expressly saves and reserves out of the grant hereby made, unto itself, its lessees, successors, and assigns forever, the right to enter by itself, its or their agents, attorneys, and servants upon said land, or any part of parts thereof, at any and all times for the purpose of opening, developing, drilling and working mines or wells on these or other land and taking out and removing therefrom all such oils, gases, coal, ores, minerals, fissionable materials, geothermal resources, and fossils, and to that end it further expressly reserves out of the grant hereby made, unto itself, its lessees, successors, and assigns forever, the right by its or their agents, servants and attorneys at any and all times to erect, construct maintain, and use all such buildings, machinery, roads, pipelines, powerlines, and railroads, sink such shafts, drill such wells, remove such soil, and to remain on said land or any part thereof for the foregoing purposes and to occupy as much of said land as may be necessary or convenient for such purposes, hereby expressly reserving to itself, its lessees, successors, and assigns, as aforesaid, generally all rights and power in, to and over said land, whether herein expressed or not, reasonably necessary or convenient to render beneficial and efficient the complete enjoyment of the property and rights hereby expressly reserved.

Executed this 2019.

GRANTOR: ALASKA MENTAL HEALTH TRUST AUTHORITY

By:

Wyn Menefee, Executive Director

Alaska Mental Health Trust Land Office

Quitclaim Deed No. 928

Page 2 of 3





Page 205 of 262

STATE OF ALASKA

. .


ر. بر

Third Judicial District

This is to certify that on this 27 M day of ______, 2019, personally appeared Wyn Menefee, the Executive Director of the Alaska Mental Health Trust Land Office, known to me to be the person who acknowledged that he executed the foregoing instrument, on behalf of the Alaska Mental Health Trust Land Office, as agent for the Alaska Mental Health Trust Authority, freely and voluntarily and for the purposes therein stated.

)) ss.

)



Notary Public for the State of Alaska My Commission expires with office.

MHT QCD 928 MHT 9200669A Parcel No. SM-1434

Location Index: Township 8 North, Range 11 West, Seward Meridian, Alaska Section 34

> AFTERRECORDING, RETURN DOCUMENTS TO: ORIGINAL TO GRANTEE: Stacy & Louis Oliva, Jr. PO Box 8567 Nikiski, AK 99635


CERTIFIED COPY TO GRANTOR: Alaska Mental Health Trust Land Office 2600 Cordova Street, Suite 100 Anchorage, AK 99503

Official State Business - NO CHARGE

Quitclaim Deed No. 928

Page 3 of 3





Page 206 of 262

KENAI PENINSULA BOROUGH ADDITIONAL INFORMATION SUBMITTAL LETTER JAN. 22, 2021

MOLLOY SCHMIDT LLC

ATTORNEYS AT LAW____

110 South Willow Street, Suite 101 Kenai, Alaska 99611

> (907) 283-7373 (907) 283-2835 (Fax) bob@molloyschmidt.com kristine@molloyschmidt.com

January 22, 2021

Melanie Aeschliman, Planning Director Planning Department Kenai Peninsula Borough 144 N. Binkley St. Soldotna,AK 99669

RE: Additional Information in Support of Submission to Local Platting Authority Under 11 AAC 51 51.065 Consideration of Petition to State of Alaska To Vacate A ROW Permit

Dear Ms. Aeschliman:

Louis and Stacy Oliva provide additional information, and a conceptual drawing, for the Borough Planning Commission in support of the Oliva's submission to the Borough Platting Authority of their Petition For Right of Way Permit Vacation filed with the Alaska Department of Natural Resources, DNR File No. EV 3-344, for platting authority comment. The attachment is the conceptual drawing showing proposed Oliva Subdivision, which would be the next step in the property development plans of Louis and Stacy Oliva and their business, Triple-Knot Land & Livestock, LLC, if the DNR approves the vacation of ADL 220394.

This next step would involve a petition to the Borough to: (1) vacate interior lot lines and combine Government Lots 17, 19, 22, 35, 36, 37 and Lot 1, Rappe Park Subdivision Amended into one large Tract A; (2) partially vacate platted Craig Drive (re-named Park Road) east of the Lot 1 property line, and (3) vacate the right-of-way shown on the Rappe Park Subdivision plat as Sara Jane Street. In exchange for the partial vacation of a portion of Craig Drive-Park Road and Sara Jane Street, the Olivas and their business propose to: (1) dedicate a portion of vacated ADL 220394, so that there would be a 60' right-of-way in front of Lots 2 and 3, Rappe Park Subdivision; (2) dedicate a triangle in the northeast corner of Government Lot 36 which currently includes a portion of Neighbors Drive; and (3) dedicate a 60" right-of-way in Government Lot 17 to Daniels Lake. The portion of ADL 220394 proposed to be dedicated was improved by the Olivas with a driveway. The proposed 60' right of way in Government Lot 17 is an improved roadway to the Habitat Protection Area line, where it becomes pedestrian access to Daniels Lake.

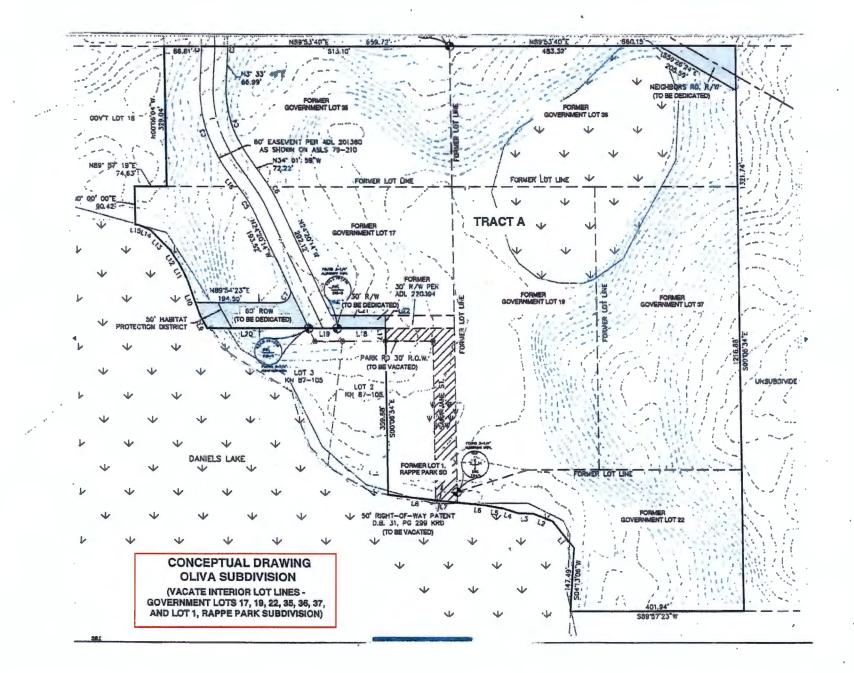
The DNR'a approval of the vacation of ADL 220394, and that vacation, is the necessary first step in the Oliva's and Triple-Knot's property development plan, so the next step is contingent upon DNR approval of the vacation of ADL 220394.

Please provide this letter and attachment to the Borough Planning Commission for its information. Thank you.

Sincerely,

ROBERT J. MOLLOY, ABA #8011100

cc: J. Poydack, Survey Section, DNR Clients



Page 210 of 262

Kenai Peninsula Borough

PLANNING COMMISSION DESK PACKET

February 8, 2021 7:30 p.m.

From:	Horton, George C (DNR)
To:	Clements, Peggy
Cc:	Rokos, Jay M (DNR); Bow, Kevin J (DNR); Brown, Stanley C (DNR)
Subject:	<external-sender>Proposed ADL 220394 ROW VACATION - KPB 2020-156V</external-sender>
Date:	Wednesday, February 3, 2021 3:06:58 PM
Attachments:	image001.png
	Plat Prelim KPB 2020-156V Revised 011521 Reduced.pdf
	Organized Borough-EV petition packet January 2019.pdf

CAUTION: This email originated from outside of the KPB system. Please use caution when responding or providing information. Do not click on links or open attachments unless you recognize the sender, know the content is safe and were expecting the communication.

Hi Peggy,

Sorry for being late with my comment. It appears from the attached sketch that ADL 220394 is proposed to be vacated by this action.

If KPB has sole management authority over ADL 220394 (that the public easement has been conveyed in full to KPB) the DML&W Survey Section does not have any comment.

HOWEVER, if said ADL is still managed by DNR. DML&W, please let the petitioner know they will have to petition the state as well as KPB to vacate any public access rights; the current fee is \$2000. Attached is DNRs petition packet. Any questions they have can be directed to me at the phone number below.

Regards,

George Horton, PLS, CFedS

Land Surveyor I DNR, DML&W, Survey Section 550 W. 7th AVE; Suite 650 Anchorage, Alaska 99501 (907) 269-8610 http://dnr.alaska.gov/mlw/survey/

"It's a dangerous business going out of your door. You step into the Road. and if you don't keep your feet. there is no knowing where you might be swept off to." Bilbo Baggins

From: Clements, Peggy <PClernents@kpb.us> Sent: Tulesday, January 19, 2021 12:38 PM To: Eaton, Belinda L (DOT) <belinda.eaton@alaska.gov>; Biloon, Joselyn (DOT) <joselyn.biloon@alaska.gov>; Simpson, Danika L (DOT) <danika.simpson@alaska.gov>; Horton, George C (DNR) <george.horton@alaska.gov>; Rinke, Hans J (DNR) <hans.rinke@alaska.gov>; Kastner, Lorraine S (DOT) <lorraine.kastner@alaska.gov>; Hooyer, Patricia (DOT) <louise.hooyer@alaska.gov>; 'mark.fink@alaska.gov' <mark.fink@alaska.gov>; Wilson, Mistee R (DOT) <mistee.wilson@alaska.gov>; 'Neuendorf, Cody' <CNeuendorf@HomerElectric.com>; Byron Jackson <byron.jackson@acsalaska.com>; Bradley Beck <bbeck@gci.com>; ENSTAR ROW <row@enstarnaturalgas.com>; Dubour, Adam J (DFG) <adam.dubour@alaska.gov>; 'Supertrucker2b4u@yahoo.com' <Supertrucker2b4u@yahoo.com>; Crisp, Bryan <BCrisp@kpb.us> Subject: ROW VACATION REVIEW FOR FEBRUARY 8, 2021 MEETING: ROW State Review Group, HEA, ACS, ENSTAR, GCI, NIKISKI COUNCIL, NIKISKI EMS

Hello,

Attached sketch to be reviewed for the **February 8, 2021** meeting. Please provide comments by **January 29, 2021** to ensure the comments will be included in a right-of-way vacation staff report. Right-of-way vacation comments will be accepted until the Planning Commission's review has concluded.

PIN 01341069

Kind regards,



PUBLIC RECORDS LAW DISCLOSURE: This email and responses to this email may be subject to provisions of Alaska Statutes and may be made available to the public upon request.



Department of Natural Resources

DIVISION OF MINING, LAND & WATER Survey Section

> 550 West 7th Avenue, Suite 650 Anchorage, AK 99501-3576 Main: 907.269.8523 TDD: 907.269.8411 Fax: 907-269-8914

Subject: Petition process for Easement Vacation within a local Platting Authority

Dear Petitioner:

This letter outlines the process for vacating an easement managed by the Department of Natural Resources, when the easement lies within the jurisdiction of a local platting authority. Section-line easement vacations are the most common, but this process applies to all easements requiring DNR approval to vacate, including RS2477 rights of way and easements to and along public waters under AS 38.05.127.

RS 2477 right-of-way and section-line easement vacations must be approved by the Department of Natural Resources (DNR) and the Department of Transportation and Public Facilities (DOT&PF).

I. PETITION:

- A. A petition form completed by the petitioner or his/her representative containing the signatures of the landowners directly affected must be submitted. (A copy of the petition form is enclosed.)
- B. In order to ensure that the public interest is also addressed at the local level, DNR requires that the applicant apply for the vacation with the local borough or municipal platting authority. The borough considers local concerns and transportation infrastructures. The state considers these issues statewide. The applicant may apply with DNR before the local platting authority but, the Division of Mining, Land & Water will not issue a Final Finding and Decision until the conditions of approval from the local platting authority are received. This step is not required where there is no local platting authority. If time is critical, it is advisable to apply with the local platting authority at the same time you apply with DNR.

C. Required Submittal:

In addition to A and B above, obtain or prepare a map or plat of the area showing the following information:

- Preliminary plat clearly illustrating the location of the proposed vacation and proposed alternate means of access. Petitioner needs to include statement as to whether they are aware of any current or historical use of the easement proposed for vacation and the alternate access and whether they are constructed.
- 2. Map showing property boundaries. If property has been subdivided, then provide copy of an unaltered recorded plat containing the property.
- 3. Map or as-built identifying existing structures on petitioner's property.
- 4. Map identifying existing section-line easements, utilities and dedicated rights-of-way within a one mile radius or greater surrounding the petitioner's property.
- 5. Map identifying available access to lands that are affected by the proposal.
- 6. Aerial photograph (if available) and/or topography map showing contours.

7. It is not required, but it may also help the decision process if the petitioner specifically addresses, in writing, the following points concerning the existing easement **and** the alternate route:

Underlying Land Ownership Current Public Use Patterns Practicality of Use

- D. A RS 2477 or section-line easement vacation, must comply with Chapter 26 SLA 98, AS 19.30.410. It states that agencies of the State "may not vacate a right-of-way acquired by the state under former 43 U.S.C. 932 unless:
 - 1. a reasonably comparable, established alternate right-of-way or means of access exists that is sufficient to satisfy all present and reasonably foreseeable uses."

Alternate Means of Access

Before the vacation of a RS 2477 or section-line easement is approved, the petitioner **must** satisfy the department that equal or better access is available. "Equal or better access" means access protected by an easement of record that is adequately wide for the purpose, and at least equally usable considering length, type of terrain, and level of improvement, as the easement to be vacated.

The vacation of a public right-of-way involves giving up of a public right in favor of the landowner. DNR will not approve a vacation unless it determines that the action is in the state's interest.

E. Mail the above information and a check for the application fee to the Survey Section; Division of Mining, Land & Water; 550 W 7th Avenue, Suite 650; Anchorage, AK 99501-3576.

II. APPLICATION FEE, ADVERTISING AND POSTAGE COSTS:

The petitioner must pay the application fee and the cost of advertising the public notice (including –if applicable - reimbursement for all postage associated with public notice). The petition must be accompanied by a check for the APPLICATION fee and made payable to the Alaska Department of Natural Resources. See current Director's Fee Order for applicable fees. After the department determines the cost to advertise the public notice in a newspaper and the cost for associated postage, you will be notified and must then submit to this office a check made payable to Alaska Department of Natural Resources.

III. STATE ACTION:

The DNR Survey Section will review the petition for completeness and verify the state's jurisdiction under AS 40.15.305(e), AS 19.30.410 or AS 29.35.090 for this area, and that fees have been paid.

Prior to issuance of the Preliminary Finding and Decision the department requests comments from interested State agencies, including Department of Transportation & Public Facilities (DOT&PF), Department of Fish and Game (DFG), DNR Division of Mining, Land & Water (DMLW), DNR Division of Parks and Outdoor Recreation (DPOR), and Alaska Mental Health Trust Land Office (TLO). Before a "Public Notice of Preliminary Finding" is published in a newspaper of statewide circulation it will be the applicant's responsibility to address their concerns and/or requirements.

Revised January 2019

Then public notice will be published. After the close of the 30-day written comment period, the Director of the Division of Mining, Land & Water will approve or disapprove the petition. This written Final Finding and Decision will be subject to a 20 day appeal period. If no appeal is filed, this decision goes into effect as a final order and decision on the 31st day after issuance; and only then will the vacation plat or document be signed.

The department's decision of whether to vacate is based on consideration of the comments received by mail and E-mail, the recommendation of the local platting board, DOT&PF, and research by DNR staff. In addition to the comments received, DNR staff will also consider the existing easement and the possible alternate access in terms of underlying land ownership, land management policies, current public use patterns, and practicality of use. These factors, and others, establish the scope of the department's administrative review and finding.

Occasionally, the department may require a field investigation to be conducted by DNR staff. This inspection is to determine the current existing use and condition of the area proposed for vacation, and the adequacy of the proposed alternate route.

IV. Vacation Document:

- A. If the petition is approved, at the petitioner's expense, a survey plat must be prepared by an Alaska Registered Land Surveyor and submitted for review and approval. These submittals are subject to a review fee of \$192.00, for up to 6 hours of staff time.
- **B**. The petition approval becomes null and void if a survey plat is not submitted and recorded within 24 months of the Final Finding and Decision effective date.
- C. DNR and DOT&PF approval of the final vacation document is required.

V. Alternative:

Option other than vacating: An owner of land affected by an unplatted RS 2477 right-of-way may request the department's approval to relocate the right-of-way elsewhere on that owner's land. The department will approve the realignment if the realignment provides access reasonably comparable to the original, does not affect land in other ownership, and connects to the original route where it enters and exits the landowner's land. Such a realignment of an RS 2477 right-of-way within a parcel of land does not constitute a vacation under this section.

Should you have any questions, please contact Joe Poydack at (907) 375-7733, George Horton at (907) 269-8610, or myself at (907) 269-8521. A fact sheet on RS 2477 vacations is enclosed for your information.

Sincerely,

STANLEY BROWN Land Surveyor II

Enclosures: Petition Form; DOT&PF Information Required Handout; RS 2477 and Section Line Easement Vacation Fact Sheet

102-4082 (1/19)

Revised January 2019

EVI	No:		

TO: State of Alaska Department of Natural Resources Survey Section 550 W 7th Avenue, Suite 650 Anchorage, AK 99501-3576

PETITION FOR: EASEMENT VACATION WITHIN A LOCAL PLATTING AUTHORITY

I (We) the undersigned petitioner (petitioners), being the owner (owners) of a majority of the property (abutting) (lying within). (Provide a legal description of the property. PO Boxes, street addresses, tax parcel ID numbers and/or mile posts are not acceptable).

request the (vacation) (replat) (amendment) (change of basic configuration) of

as depicted on the accompanying (plat) (map) (plan) (document).

Description of the alternate right(s)-of-way: (Required by 11 AAC 51.065(f))

The reasons for this request are: (Why do you need the ROW or easement vacated? Be specific!)

The petitioner (petitioners) file this petition under the authority of AS 29.40.120 and 11 AAC 51.065.

The undersigned petitioner (petitioners) by their signature (signatures) certify that I am the owner (they are the owners) of and have possessory rights in the property described next to my (their) signature (signatures).

Submitted this	day of	20
Submitted this	day of	. 20

<u>PETITIONERS:</u> Name (clearly printed) and Signature (required)	Legal Description	Mailing Address/ Phone Number	Date
1			
2.			
102-4082 (1/19)			Revised January 2019

		2
ner designated	I to receive service by mai	1.
11055		
t information is need		
	t information is need	her designated to receive service by mai lress

Public information is open to inspection by you or any member of the public. A person who is the subject of the information may challenge its accuracy or completeness under AS 44.99.310, by giving a written description of the challenged information, the changes needed to correct it, and a name and address where the person can be reached. False statements made in an application for a benefit are punishable under AS 11.56.210. In submitting this form, the applicant agrees with the Department to use "electronic" means to conduct "transactions" (as those terms are used in the Uniform Electronic Transactions Act, AS 09.80.010 – AS 09.80.195) that relate to this form and that the Department need not retain the original paper form of this record: the department may retain this record as an electronic record and destroy the original.

102-4082 (1/19)

Revised January 2019

DEPARTMENT OF TRANSPORTATION AND PUBLIC FACILITIES (DOT/PF)

Research Information REQUIRED from Petitioner for DOT/PF Review of Section Line Easement Vacation Proposals

- Preliminary plat clearly illustrating the location of the proposed vacation and proposed alternate means of access. Petitioner needs to include statement as to whether they are aware of any current or historical use of the proposed and whether the proposed are constructed.
- 2. Map showing property boundaries. If property has been subdivided, then provide copy of an unaltered recorded plat containing the property.
- 3. Map identifying existing structures on petitioner's property or as-built.
- Map identifying existing section line easements, utilities and dedicated rights-ofway within a one mile radius or greater surrounding the petitioner's property.
- 5. Map identifying available access to lands that are affected by the proposal.
- 6. Aerial photograph (if available) and/or topography map showing contours.

Items requested and listed above can be combined therefore we do not require a separate map for each. However we ask that the information be presented in a legible format.

1. SLATTemplete

4/02

Fact sheet:



VACATION OF SECTION-LINE EASEMENTS UNDER A LOCAL PLATTING AUTHORITY

Division of Mining, Land and Water- July, 2018

"Vacating" a right-of-way means officially removing it. When a vacation occurs, the access right merges into the landowner's property right, and the public is no longer entitled to travel that route. Landowners are sometimes surprised to learn there is a section-line easement across their property. They want to know how to move the right-of-way, narrow it, or remove it altogether. Others ask how public access rights can be protected and used. This fact sheet explains applicable requirements.

What are section-line easements? And what do they have to do with R.S. 2477

rights-of-way? A section-line easement is a public right-of-way, 33, 50, 66, 83 or 100 feet wide, that runs along a section line of the rectangular survey system. All 33- and 66-foot-wide section-line easements were acquired by the state under R.S. 2477, regardless of whether trails have ever been developed along them. Also, some 50- and 100-foot-wide easements along section lines have narrower R.S. 2477 rights-of-way "inside" them. An R. S. 2477 right-of-way is a type of public easement that the State of Alaska acquired under long-standing federal law. To learn more about R.S. 2477 rights-of-way, look for DNR's fact sheet on that topic or visit http://dnr.alaska.gov/mlw/trails/rs2477/rst_srch.cfm.

Does every section line have an easement? How can I determine if an easement exists? Not every section line has an easement. There is a technical procedure for researching whether or not a section-line easement exists, which depends on land status during periods when specific laws were in effect. See the editor's note following 11 AAC 51.025 for more information. If land status is complex, a professional land surveyor, title company or attorney could research the existence of an easement.

I have a section-line easement on my land. I don't want to vacate the easement, just make it narrower. Narrowing a right-of-way is a partial vacation and still requires an official process.

Why doesn't the borough platting office handle the vacation? The 1999 legislature passed a new state law, AS 29.35.090, prohibiting local government from vacating RS 2477 rights-of-way. DNR believes that the local platting authority's role is still very important, allowing representation of local interests and legal notice to nearby landowners who might be affected by a vacation. (Unlike tax records kept by a borough, DNR's land status plats do not show private landholdings.) However, to ensure that a statewide perspective is taken, only DNR and the Department of Transportation and Public Facilities, or the legislature itself can make the final decision to vacate an RS 2477 right-of-way. AS 19.30.410.

What if I want to vacate a section-line easement that is not a R.S. 2477? By regulation, DNR uses the same general process for vacations of all easements managed by the department, including all section-line easements. 11 AAC 51.065.

What policy rules does DNR use in deciding on a vacation? Because a vacation means giving up a state-owned access right, DNR cannot approve it unless DNR determines that the vacation is in the state's interest, and that other access is available that meets standards set by state laws and regulations. See 11 AAC 65.065. DNR's general policy is that the replacement access must be equal to or better than the access provided by the section-line easement. AS 19.30.410 applies to R.S. 2477 vacations:

...(an) agency of the state may not vacate...unless (1) a reasonably comparable, established alternate right-ofway or means of access exists that is sufficient to satisfy all present and reasonably foreseeable uses; [or] (2) the right-of-way is within a municipality, the municipal assembly or council has requested the vacation, a reasonable

alternative means of access is available, and the vacation is in the

How does a person apply for a vacation? To apply for a section-line easement vacation, file a "Petition to Change or Vacate an Easement" (available on request). The petition must include a map showing the portion of the route proposed for vacation and the alternate access route. Also, begin the local process by applying to the platting authority (usually this is the borough).

Are there any application costs? Yes. See current Director's Fee Order for applicable fees. The petitioner must pay public notice costs. The platting authority will probably charge fees also.

Will there be any public review? Yes. Before DNR can vacate a right-of-way, people who may want to use it, now or in the future, must have the opportunity to comment. The platting authority will probably publish notice locally and hold a hearing. Meantime, DNR will prepare a formal notice describing the proposal, opening a comment period; and:

- 1) Publish it in a newspaper of statewide circulation
- 2) Notify adjacent land owners (or the platting authority may)
- 3) Post it on the State of Alaska's public notice website
- 4) Send it to other state agencies such as the Division of Parks and Outdoor Recreation, the Department of Transportation and Public Facilities, and the Department of Fish and Game
- 5) Notify other parties likely to be interested
- 6) Posting on or near the easement (optional)

Will DNR decide the vacation entirely on its own? No, DNR will base its decision on:

- Public and agency comment DNR received
- In some cases, the results of a field inspection at the petitioner's expense to check the current existing use and condition of the route proposed for vacation, and the adequacy of the proposed alternate route
- The recommendation of the platting authority, after its own hearing
- Dept. of Transportation and Public Facilities' consent as the state's transportation authority
- Dept. of Fish & Game comments

In considering public comment, what factors will DNR look at? The department will not vacate or change a section-line easement unless it finds that the action is in the state's best interests and that the replacement access meets the standard of 11 AAC 51.065, after considering the existing easement and the possible alternate access in terms of underlying land ownership, land management policies applicable to both routes, current public use patterns, and practicality of use. See 11 AAC 51.065(e).

What if the replacement route isn't ready for use? The department might grant "contingent approval" for a vacation. After the petitioner fulfills conditions such as obtaining an easement or constructing a trail, the vacation will be finalized.

What agency in DNR is responsible for section-line easement vacations, and how can I follow the process? Various DNR personnel will coordinate to gather and review information on the proposal. DNR's Land Survey Unit staff will receive the petition, prepare the public notice, consider the comments, and draft the vacation decision, for signature by the director of the Division of Mining, Land and Water. Regional land management staff will recommend in writing whether the proposal meets the standard of 11 AAC 51.065 and is in the state's interest. Anyone may inspect DNR's vacation case file at any stage of this process. When finished, the file will contain the signed petition, the public notice and documentation of how it was distributed, the platting authority's conditions of approval or recommendation for disapproval, written comments received, a field investigation report (if applicable), and the final decision.

What are the final steps in a vacation? People who commented on the proposal will receive a copy of the final decision and may appeal it. The vacation will not be finalized until the conditions of approval have been completed and ownership verified. The vacation of a section-line easement requires a plat prepared by a land surveyor.

For additional information, contact Department of Natural Resources:

Public Information Center 550 W 7 th Ave., Suite 1360 Anchorage, AK 99501-3557 (907) 269-8400 TDD: (907) 269-2259	Division of Mining, Land and Water Public Information Office 400 Willoughby Ave., Suite 400 PO Box 111020 Juneau, AK 99801 (907) 465-3400	Public Information Center 3700 Airport Way Fairbanks, AK 99709-4699 (907) 451-2705
--	--	---

From: Sowenwine, James E (DNR) Sent: Tuesday, September 4, 2018 1:15 PM To: 'Bob Molloy' <bob@mollovschmidt.com> Subject: RE' Status Update

Bob,

Ptease accept my apologies for my delayed response to your email and letter below. As I believe we discussed previously over the phone, I have waited to respond until our office had an opportunity to record a technical correction to the ADL 220394 public easement that is the focus of our discussion. I can report that our office did make and record that correction, which can now be found in the recorder's office here as Kenai Recording District Document 2018-007092-0.

You note in your correspondence that your clients would like to apprise the "DNR/SCRO Easement Unit of the Olivas' general plans for future development when the negotiated purchase and sale of the MHTA's five parcels is accomplished, including eventual application for vacation of ADL 220394 and dedication of other access to Daniels Lake". Can you clarify if such a plan for vacation and relocation will require use of the land that was the subject of the Trust's sale and subsequent lawsuit? If this is the case I will suspend all work related to ADL 220394 and ask that you direct future correspondence through DNR's attorney until such time as the lawsuit has been settled as your questions will fall within the scope the issues related to the lawsuit.

FYI, I sent this email, together with a copy of the technical correction, on Friday. It bounced back as undeliverable from your address, so I'm resending without the attachment. I've also removed Mitch Behr and Jusdi Doucet, who were CC'd, in case I need to resend, so I don't spend unnecessary spam to others.

James

James Sowerwine Natural Resource Manager I Department of Natural Resources Division of Mining, Land and Water Southcentral Region, Easement Unit 550 W 7th Ave., Suite 900C, Anchorage, AK 99501 (907) 334-2542

From: Bob Molloy [mailto:bob@molloyschmidt.com] Sent: Tuesday, September 4, 2018 1:14 PM To: Sowerwine, James E (DNR) <<u>james.sowerwine@alaska.gov</u>> Subject: Status Update

Hi James:

Thank you for your phone call & status update,

Bob

Robert J. Molloy

ATAKtiNENT

Page 104 of 160 Page 133 of 349 147.12

PUBLIC HEARING NOTICES SENT TO THE FOLLOWING LANDOWNERS

Parcel: 01341037 OLIVA LOUIS F JR & STACY ANN PO BOX 8567 NIKISKI, AK 99635

Parcel: 01341053 TRIPLE-KNOT LAND & LIVESTOCK LLC PO BOX 173 KENAI, AK 99611 Parcel: 01341051 WEST JEFFREY R LIVING TRUST & WEST BONNIE J LIVING TRUST PO BOX 7994 NIKISKI, AK 99635

Parcel: 01341069 OLIVA LOUIS F Jr PO BOX 8567 NIKISKI, AK 99635 Parcel: 01341052 WEST JEFFREY R LIVING TRUST & WEST BONNIE J LIVING TRUST PO BOX 7994 NIKISKI, AK 99635

Parcel: 01341069 OLIVA STACY A PO BOX 8567 NIKISKI, AK 99635 Parcel: 01341035 WERTZ JEFFERY ALAN & MAUDE ELSIE 5780 N BOLSENA AVE MERIDIAN, ID 83646 Parcel: 01341070 OLIVA LOUIS F Jr PO BOX 8567 NIKISKI, AK 99635 Parcel: 01341070 OLIVA STACY A PO BOX 8567 NIKISKI, AK 99635

Parcel: 01341071 ALASKA MENTAL HEALTH TRUST AUTHORITY 3745 COMMUNITY PARK LOOP STE 200 ANCHORAGE, AK 99508 Parcel: 01341072 ALASKA MENTAL HEALTH TRUST AUTHORITY 3745 COMMUNITY PARK LOOP STE 200 ANCHORAGE, AK 99508 Parcel: 01341073 ALASKA MENTAL HEALTH TRUST AUTHORITY 3745 COMMUNITY PARK LOOP STE 200 ANCHORAGE, AK 99508